Glaven Valley

Conservation Area Appraisal and Management Plan

Eighth Draft: May 202



Contents

How to Use This Document How to Use the Layered PDF in Appendix E Frequently Asked Questions

1 Introduction

- 1.1 Glaven Valley Conservation Area
- 1.2 Initial Review of the Conservation Area
- 1.3 What is a Conservation Area?
- 1.4 The Purpose and Scope of the Conservation Area Appraisal and Management Plan
- 1.5 What Does Designation Mean for Me?
- 1.6 Pre-Application Advice
- 1.7 Who Have We Consulted While Preparing this Plan?

2 Summary of Special Interest

| 03 04 05 06 07 09 11 | 3.1 3.2 3.3 3.4 3.5 3.6 3.7 3.8 | Historic Development Introductory Summary Early History Medieval Sixteenth Century Seventeenth Century Eighteenth Century Nineteenth Century Twentieth and Twenty-First Centuries | 18 19 20 20 22 22 26 32 | 6 6.1 6.2 6.3 6.4 6.5 6.6 6.7 | Vulnera Negative Conditio Man-Ma Pressure Rural Ch Coastal Climate Tourism |
|--|--|---|--|--|--|
| 11 13 13 14 | 4 4.1 4.2 4.3 4.4 4.5 | Character Assessment Overview and Location Landscape Views Roads, Tracks, Pathways and Boundaries Settlements | 47 48 53 61 69 71 | 7 7.1 7.2 7.3 | Manage Introduc Conserv Recomm |
| 15 | 4.6 4.7 | Buildings Setting | 80 91 | 8 | Further |
| | 5 5.1 5.2 5.3 5.4 5.5 | Heritage Assets Introduction Listed Buildings Locally Listed Buildings Scheduled Monument Heritage Assets Plan | 92 93 93 94 98 101 | App A B C D | endices Endnote Glossary Audit of Historic |

5.6 Archaeology Summary

| 18 19 19 20 20 20 22 | 6.1 6.2 6.3 6.4 6.5 | Vulnerabilities and Opportunities Negative Features Condition and Vacant Buildings Man-Made Versus Natural River Pressures from Development Rural Character and Suburbanisation | 105 106 108 109 109 110 |
|--|---------------------------------|--|---|
| 22 | 6.6 | Coastal and River Location and | 110 |
| 26 32 | 6.7 | Climate Change Tourism | 111 111 |
| 47 48 53 61 69 71 | 7 7.1 7.2 7.3 | Management Plan Introduction Conservation Philosophy Recommendations | 112 113 114 115 |
| 80 91 | 8 | Further Information | 134 |
| 92 93 | Арр | oendices | 137 |
| 93 | A B | Endnotes and Bibliography | 138 144 |
| 94 | D C | Glossary of Terms Audit of Heritage Assets | 144 |
| 98 101 | D | Historic Buildings that are not Prominent | |
| 101 | | from Public Roads and Paths | 234 |
| - V - | Е | Full Size Plans | 238 |

How to Use This Document

For ease of use this document has been produced to be read on-screen as a PDF. It contains a series of features that make it easier to use and navigate between the sections.

Contents

The contents page allows users to navigate directly to the required section by clicking on the section heading. The first page of each section also has an individual contents page for navigation within that section.



3.1 EARLY HISTORY

Artefacts, such as flint axe heads and pottery, from as early as the Mesolithic period (10000-4001 BC) have been found around Blakeney. Bronze Age (c2350-701 BC) and early Saxon (410-1065 AD) barrows (burial mounds) are located on the Blakeney Downs, and there was probably a small settlement in the parish in the Roman period (43-409 AD).⁰⁵

Navigation

The buttons along the bottom of each page allow you to jump to a specific section. Once you've clicked on a section, it will turn bold so you know which section you are in.



You can also use the buttons in the top right hand corner to jump to the contents, appendices, or back to the page you were previously on.



- Advertisements and other commercial signage may be subject to additional controls and/or require planning permission.
- Changing the use of a building (e.g. from residential to commercial) will require planning permission.

Plans



When you see this icon, click to see a full-sized version of the plan (located in Appendix E).

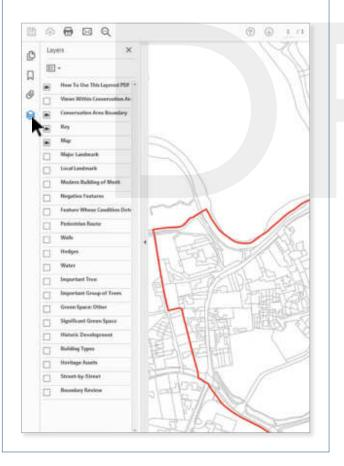
To return to the page you were previously on from the full-sized plan, click the back button in the top right hand corner of the page.

How to Use the Layered PDF in Appendix E

The PDF showing the full size plans is interactive. By switching the layers on and off you can view different elements of the conservation area analysis in context with each other. If your software does not have this capability, please view the separate PDF file of individual maps on the conservation area pages of North Norfolk District Council's website.

Opening the Layers Panel

Click on the layers icon it to open the layers panel. This will bring up options for the different mapping elements that are available to view.

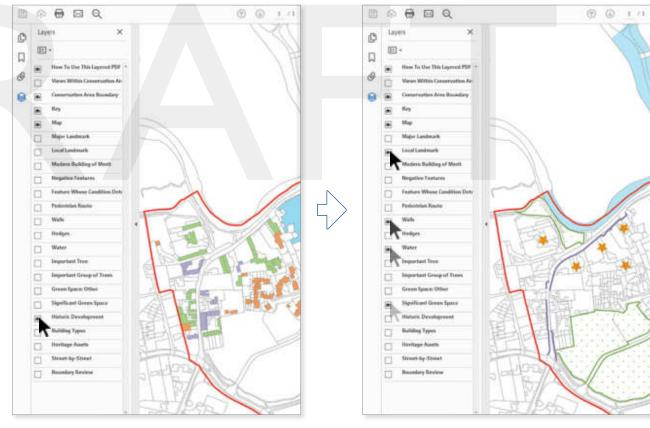


Viewing Different Layers

The map will initially show just the conservation area boundary. Click on your desired layer from the options listed. A small eye icon 💿 will appear to indicate which layers you have switched on. You may need to switch some layers off to view others which sit underneath.

Switching on a layer to view that part of the map

Switching layers on and off as desired



Frequently Asked Questions

Conservation Areas

- What is a Conservation Area? See <u>Section 1.2</u>
- What is the current boundary of the Conservation Area?
 See Boundary Map
- Has the boundary of the Conservation Area been changed as part of this review? See Section 8.3.8
- What is a Conservation Area Appraisal and Management Plan? See Section 1.3
- How does the Conservation Area designation affect changes permitted to my property? See Section 1.4
- What are my responsibilities in maintaining my property?
 See Section 1.4 and Section 8.3.1

Understanding your Property

- Is my property within the Conservation Area?
 See Boundary Map
- What is the overall special interest of the Conservation Area? See Section 2
- What characteristics of the built environment contribute to the special interest of the Conservation Area? See Section 4
- How old is my property?
 See <u>Historic Development Plan</u>
- Is my property a listed building? See Section 5, Section 6 and Audit of Heritage Assets
- Is my property an adopted locally listed building?
 See Section 5, Section 6 and Audit of Heritage Assets
- How does the natural environment contribute to the special interest of the Conservation Area? See Section 4.1 and Section 4.2
- What are the problems facing the Conservation Area?
 See Section 7
- Where are there opportunities to enhance the Conservation Area's special interest? See <u>Section 7</u>
- How can I understand my property better?
 See Section 9

Making Changes

- Is there an overall vision for the conservation management of the Conservation Area?
 See Section 8.2
- What characteristics do I need to consider when planning changes or development? See <u>Section 4</u>, <u>Section 6</u> and <u>Section 8</u>
- Does the Council have a design guide for new development? See Section 1.2
- How should I approach repairs to my property?
 See Section 8.3.1
- Can I replace my windows and doors?
 See Section 8.3.2
- What alterations and extensions are appropriate to my property? See Section 8.3.2 and Section 8.3.3
- What characteristics should new development have within the Conservation Area? See Section 8.3.4, Section 8.3.5 and Section 8.3.6
- How can I get advice about making changes to my property?
 See Section 1.5 and Section 9

Section 1

Introduction

This section gives an overview of the Glaven Valley Conservation Area, provides information about what conservation area designation means and its implications for development, as well as outlines the consultation process that has been undertaken to prepare this Appraisal and Management Plan.



Contents

- 1.1 Glaven Valley Conservation Area
- 1.2 Initial Review of the Conservation Area
- 1.3 What is a Conservation Area?
- 1.4The Purpose and Scope of the
Conservation Area Appraisal
and Management Plan
- 1.5 What Does Designation Mean for Me?
- 1.6 Pre-Application Advice
- 1.7 Who Have We Consulted While Preparing this Plan?

Introduction

2 Summary Special In 3 Histo

4 Character Assessme

– Heritage D Assets Ovulnerabilities a Opportunities



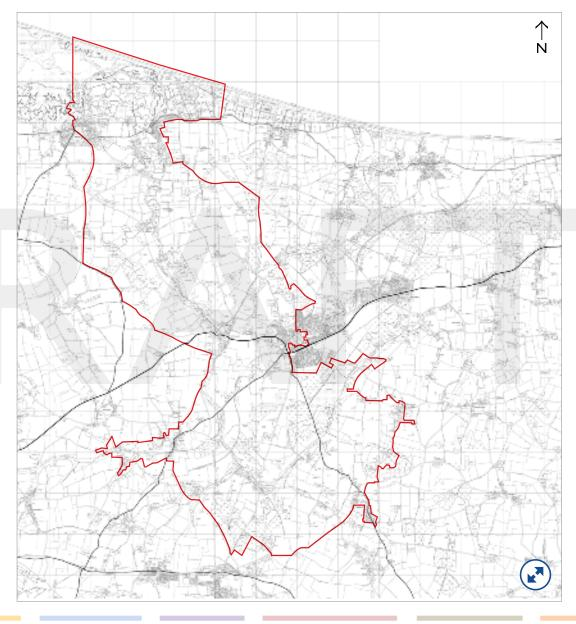




1 Introduction

1.1 GLAVEN VALLEY CONSERVATION AREA

The Glaven Valley Conservation Area was originally designated in 1984. The designation currently covers a large landscape area which follows the length of the River Glaven, from the estuary and salt marshes at Blakeney and Cley-next-the-Sea to the north, down through Glandford and Letheringsett, encompassing Holt to the east, south towards Thornage and Brinton, Hunworth, and eastwards where the river turns up towards Hempstead, with Edgefield to the southeast. Between the villages are areas of river valley, rolling hills on either side of this with agricultural land, farm complexes, manor houses and their designed landscapes, and areas of woodland. The landscape of the Glaven Valley has been shaped by the activities of people who have lived and worked in it for centuries.



Existing Glaven Valley Conservation Area Boundary Plan © North Norfolk District Council. Reproduced by permission of Ordnance Survey © Crown copyright and database right [2009]. All rights reserved. Ordnance Survey Licence number 100018623. This plan is not to scale.

KEY

- Current Conservation Area Boundary

Introductio



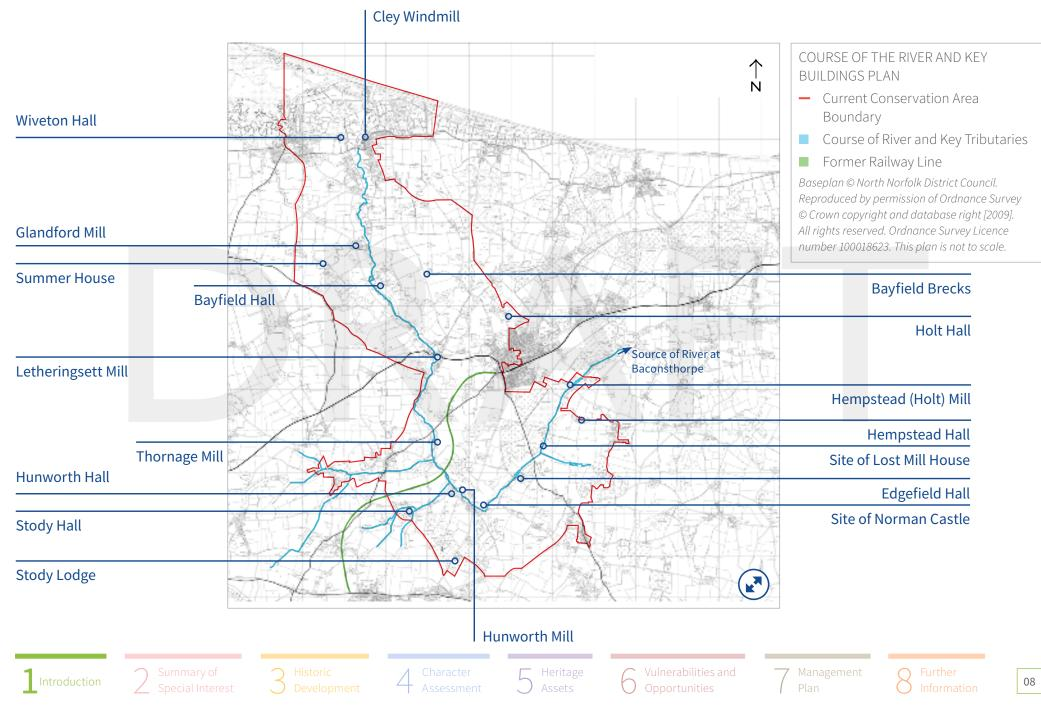
3 Historic Developme 4 Character Assessmer 5 Heritage Assets Vulnerabilities

d 7 Man 7 Plan

8 Furt Info





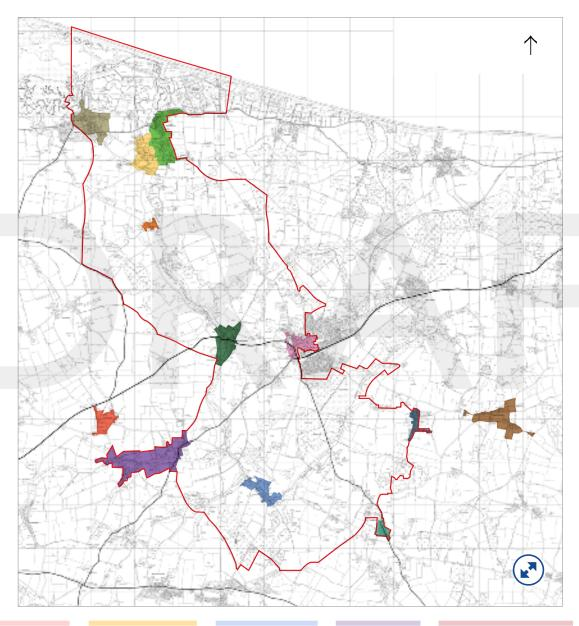




1.2 INITIAL REVIEW OF THE CONSERVATION AREA

The Glaven Valley is an unusual Conservation Area, as it currently covers a large landscape and spans across 12 other Conservation Areas, comprising:

- Blakeney;
- Wiveton;
- Cley-next-the-Sea;
- Glandford;
- Letheringsett with Little Thornage;
- Holt;
- Brinton;
- Thornage;
- Hunworth;
- Stody
- Edgefield; and
- Hempstead.



MAP SHOWING THE VILLAGE CONSERVATION AREAS AS THEY EXISTED IN 2017 WHEN THE REVIEW PROCESS BEGAN

- Current Conservation Area Boundary
- Baconsthorpe Conservation Area
- Blakeney Conservation Area
- Brinton with Thornage Conservation Area
- Cley-Next-the-Sea Conservation Area
- Edgefield Conservation Area
- Glandford Conservation Area
- Hempstead Conservation Area
- Holt Conservation Area
- Hunworth Conservation Area
- Sharrington Conservation Area
- Letheringsett Conservation Area
- Wiveton Conservation Area

Note: Other conservation areas shown as they existed in 2017.

Baseplan © North Norfolk District Council. Reproduced by permission of Ordnance Survey © Crown copyright and database right [2009]. All rights reserved. Ordnance Survey Licence number 100018623. This plan is not to scale.











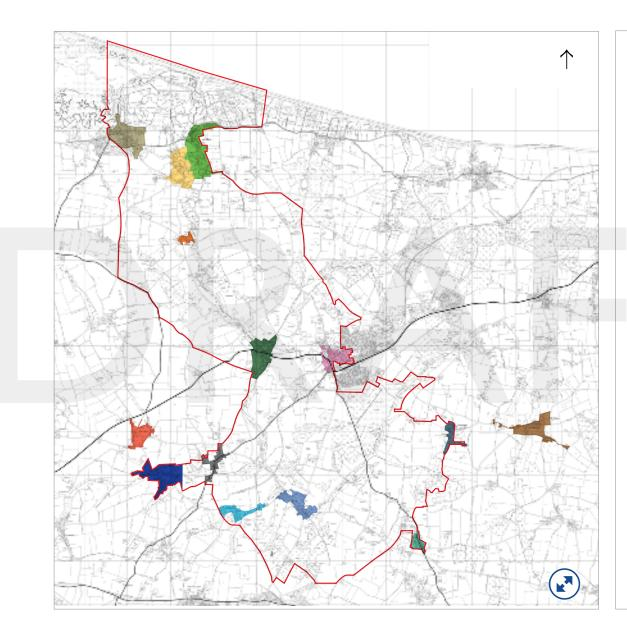
6 Vuln

erabilities and ortunities









MAP SHOWING THE VILLAGE CONSERVATION AREAS IN 2022 FOLLOWING THE REVIEW.

- Current Conservation Area Boundary
- Baconsthorpe Conservation Area
- Blakeney Conservation Area
- Brinton Conservation Area
- Cley-Next-the-Sea Conservation Area
- Edgefield Conservation Area
- Glandford Conservation Area
- Hempstead Conservation Area
- Holt Conservation Area
- Hunworth Conservation Area
- Letheringsett Conservation Area
- Sharrington Conservation Area
- Stody Conservation Area
- Thornage Conservation Area
- Wiveton Conservation Area

Note: Other conservation areas shown as they existed in 2017.

Baseplan © North Norfolk District Council. Reproduced by permission of Ordnance Survey © Crown copyright and database right [2009]. All rights reserved. Ordnance Survey Licence number 100018623. This plan is not to scale.



2 Summary Special In



4 Character Assessmen – Heritage D Assets Vulnerabilities an Opportunities







1.3 WHAT IS A CONSERVATION AREA?

Definition of a Conservation Area

A conservation area is defined as an 'area of special architectural or historic interest the character of which is it desirable to preserve or enhance'.^{Ω}

Designation of a conservation area recognises the unique quality of the built heritage and landscape of an area as a whole. It is the contribution of individual buildings and monuments as well as other features including (but not limited to) topography, materials, spatial relationships, thoroughfares, street furniture, open spaces and landscaping. These all contribute to the character and appearance of an area, resulting in a distinctive local identity.

The extent to which a building or group of buildings/ structures positively shape the character of a conservation area comes from the integrity of their historic fabric, overall scale and massing, detailing, and materials. In settlements, the contribution of the street facing elevation is often the most important but rear and side elevations can also contribute positively, as can side views from alleys and yards or views down onto buildings in valleys or low-lying topographies. In the wider landscape, individual dwellings or farms may make an important contribution by providing a focal point in views, by adding to the aesthetic richness of a scene, and/or by reflecting patterns of ownership and use of an area. Often it is the gables, roofs or chimneys that are most visible in the wider landscape.

If the significant qualities of a conservation area are retained and inappropriate alterations prevented, the benefits will be enjoyed by owners, occupiers and visitors to the place, including the ability to experience interesting and important heritage structures and places. It is therefore in the public interest to preserve the area for cultural appreciation.

Conservation Areas are governed under the *Planning* (*Listed Buildings and Conservation Areas*) *Act* 1990 and the National Planning Policy Framework (2021) sets out the overarching requirement for local planning authorities to identify and protect areas of special interest. North Norfolk District Council's (NNDC) Local Development Framework (LDF, adopted 2008) sets out the council's policies for guiding development within the district. See this link for the latest heritage related policy: <u>https://www.north-norfolk.gov.uk/section/</u> <u>planning/planning-policy/.</u> In addition to the policies contained within the LDF, NNDC has produced a Design Guide which includes guidance on appropriate alterations to historic buildings and within conservation areas. This guidance should be referenced when considering development within the Glaven Valley Conservation Area and can be viewed here: <u>https://www.north-norfolk.</u> gov.uk/media/1268/north_norfolk_design_guide_ adopted_2008_-web.pdf.

1.4 THE PURPOSE AND SCOPE OF THE CONSERVATION AREA APPRAISAL AND MANAGEMENT PLAN

Understanding the character and significance of conservation areas is essential for managing change within them. It is therefore a requirement under the Planning (Listed Buildings and Conservation Areas) Act 1990 that all local planning authorities 'formulate and publish proposals for the preservation and enhancement' of conservations areas within their jurisdiction, and that these proposals are periodically reviewed.⁰² The proposals are normally presented in the form of a Conservation Area Appraisal and Management Plan, which defines and records the special interest of a conservation area, as well as setting out a plan of action for its on-going protection and enhancement.

Introduction

2 Special

3 Histori Develo 4 Charact

5 Heritag

6 Vulnerabili Opportuni

7 Managem Plan







Conservation areas may be affected by direct physical change or by changes in their setting or in the uses of buildings or areas within them. A clear definition of those elements which contribute to the special architectural or historic interest of a place will enable the development of a robust policy framework for the future management of that area, against which applications can be considered.

Over time, conservation areas evolve and the characteristics which underpin their special interest may decrease in their integrity because of gradual alteration. It is therefore important to review and take stock of the character of a conservation area at intervals to ensure designation is still suitable and that the proper management of change is in place.

In places, there are anomalies in the boundary of the Glaven Valley Conservation Area, such as where they cut across fields rather than along boundaries, where it does not incorporate relevant historic buildings or landscape areas. Consequently, a review of the boundary is part of this Appraisal in order to include/ exclude buildings and spaces that are relevant or not to the Conservation Area or which do/not meet conservation area designation criteria. This Conservation Area Appraisal and Management Plan therefore seeks to:

- Record and analyse the special interest of Glaven Valley Conservation Area;
- Recognise the designated and non-designated heritage assets which comprise the Conservation Area;
- Identify issues relating to condition and pressures for change;
- Identify opportunities for the enhancement of the Conservation Area;
- Set out any proposals for changes to the Conservation Area boundary; and
- Provide guidance and recommendations for the positive management, preservation and enhancement of the Conservation Area.

Although this document is intended to be comprehensive, the omission of any building, structure, feature or space does not imply that the element is not significant or does not positively contribute to the character and special interest of the Conservation Area. As a large area with many privately owned spaces it has not been possible to access or view all parts of the Conservation Area. The protocols and guidance provided in Section 9 (Management Plan) are applicable in every instance.

The assessments which provide the baseline information for this Conservation Area Appraisal and Management Plan have been carried out utilising publicly-available resources and through on-site analysis from publicly accessible areas within the Conservation Area.

Definition of a Heritage Asset

The NPPF defines a heritage asset as: A building, monument, site, place, area or landscape identified as having a degree of significance meriting consideration in planning decisions, because of its heritage interest. It includes designated heritage assets and assets identified by the local planning authority (including local listing).



4 Charact

Heritage
 Assets

6 Vulnerabilitie Opportunitie





1.5 WHAT DOES DESIGNATION MEAN FOR ME?

To protect and enhance the Conservation Area, any changes that take place must positively conserve the character and special interest that make it significant. Statutory control measures are intended to prevent development that may have a negative or cumulative effect on this significance.

- Planning permission will be required to totally or substantially demolish buildings or structures (including walls, gate piers and chimneys). This will also need a heritage statement (sometimes called a heritage impact assessment) as part of the application.
- The extent of permitted development (i.e. changes that are allowed without requiring consent from the local authority) may be restricted; for example, replacement windows, alterations to cladding or the installation of satellite dishes. Additional control may be sought through Article 4 Directions, which specifically remove permitted development rights. Agricultural permitted development rights are not constrained by the conservation area designation where the farm is over 5 hectares in size.

- Trees with a diameter of 75mm or greater, measured at 1.5m from soil level, are protected. Any work proposed to these trees require permission from the local authority by means of a planning application. This allows the authority to determine whether a Tree Preservation Order (TPO) is necessary.
- Advertisements and other commercial signage may be subject to additional controls and/or require planning permission.
- Changing the use of a building (e.g. from residential to commercial) will require planning permission.

If you wish to carry out work within the Glaven Valley Conservation Area your proposals will be assessed against policy EN8 of the Local Development Framework and the NNDC Design Guide.

1.6 **PRE-APPLICATION ADVICE**

If you require tailored planning advice or need assistance regarding a specific development proposal, North Norfolk District Council offers a pre-application advice service.

Whatever the scale of development proposed, applying to the Council for pre-application advice will add value to the design quality of your scheme and it will help reduce potential uncertainty and delays by identifying any issues at an early stage.

Meaningful public consultation is also a critical part of this process and whilst responsibility for this lies with the applicant, the Council strongly encourages you to undertake consultation with the local community and stakeholders.

For further information regarding pre-application advice, please visit our website: <u>https://www.</u> <u>northnorfolk.gov.uk/tasks/development-management/</u> whatis-the-pre-application-service/

Introduction

2 Summa



4 Chara

Heritage

6 Vulnerabilitie Opportunitie





Contents Appendices 🖓 Back

1.7 WHO HAVE WE CONSULTED WHILE PREPARING THIS PLAN?

It is a statutory requirement under the *Planning* (*Listed Buildings and Conservation Areas*) *Act* 1990 for conservation area guidance produced by local authorities to be subject to public review, including a public meeting, and for the local authority to have regard to any views expressed by consultees.⁰³

The Draft Glaven Valley Conservation Area Appraisal and Management Plan was made available for public consultation across a period between 21st November 2022 and 31st March 2023. This included the publication of the draft document on North Norfolk District Council's website and a public consultation meeting held at The Venue in Holt on 30th November 2022 and further public consultation meetings on 9th March 2023 in The Venue in Holt and Blakeney Parish Hall. Other means of consultation carried out were:

- Discussions with Cllr. Karen Ward (Blakeney, Wiveton, Morston, Glaven Valley), Cllr. David Young (Cley) and Cllr. Linsey Brettle (Letheringsett with Glandford).
- In March 2018, NNDC and Purcell presented to local residents at the Annual Parish Meeting in Blakeney to inform them of the Appraisal process and the process for consultation.
- NNDC and Purcell met with the Friends of North Norfolk in March 2018 to discuss with them the content, scope and aims of the Appraisals, followed by a site visit to view areas of the Glaven Valley Conservation Area and further email correspondence.
- Discussions were carried out with the Blakeney Area Historical Society regarding historical sources and access to their archive.
- Email correspondence with the River Glaven Conservation Group in January 2021.









Opportunities







Section 2

Summary of Special Interest

This section provides a summary of what is significant about the Glaven Valley Conservation Area in terms of its history, architecture and setting.







2 Summar



4 Characte Assessm

5 Herita Assets 6 Vulnerabilities Opportunities





The special interest of the Glaven Valley Conservation Area lies in its evocative assemblage of varied landscapes and historic villages linked by narrow lanes and threaded through by the River Glaven from its source to the sea, all under vast skies that are dark at night. The sense of deep time and an unchanging place belies both the dynamism of the landscapes and the evolution of the man-made environment. The valley has been shaped by trade, agriculture, milling, tourism and the large estates.

The topography and geology of the often steeply sided valley and adjoining Blakeney Esker combine with the changing river, a rare chalk stream, and the sea to the north to create an especially varied landscape of woodland, meadow pasture, carr, heathland, grazing marsh, reedbeds, saline lagoons and shingle banks. Further enriching the landscape are the estate parklands, shooting woodblocks, agricultural fields bounded by hedgerows and trees, straightened river sections, mill ponds and, around dwellings, domestic gardens.

Nestled amidst the landscape are the historic villages of the Glaven Valley and, to the east, the beautiful market town of Holt. The villages today have a predominantly residential character but historically would have been more varied with shops, crafts and small industries. The inhabitation of the valley goes back to prehistory, evidenced by a small number of Palaeolithic and Mesolithic finds in the area along with more substantial evidence of late Neolithic/Bronze Age settlement. Ongoing settlement is demonstrated by Roman finds and the especially rich Anglo-Saxon archaeology, from which time the oldest parts of some of the Glaven Valley churches survive. Archaeology from later periods provides evidence of salt pans, historic field patterns and World War defences amongst other activities.

In medieval and early modern times, the villages of Blakeney, Cley and Wiveton formed the important Glaven ports, which connected the valley with the rest of England and the wider world. The produce of the area, together with the processing of wool and grain to form cloth and malt, fed the trade, as did the demand for luxury goods from Europe. The ports also enabled the passage of pilgrims bound for the shrine at Walsingham until the Reformation. Trade in the Glaven Ports died out over the eighteenth and nineteenth centuries. It was replaced by tourism as the key industry in the coastal villages, with visitors coming to experience the broad open skies of the coastline, the vernacular charm of the villages, the gentle beauty of the surrounding countryside and the extensive local flora and fauna.

The important coastal trade is evident in the built environment. The Dutch influence is seen in the use of black glazed pantiles, the incorporation of Dutch gables and the use of Dutch bricks for flooring. So deeply woven into the character of the area, the Dutch gables were also used in later buildings, exemplified by the model village cottages in Glandford. The coastal trade also enriched the area in the medieval times facilitating the construction of the fine flint towers on the churches, which today form some of the most important landmarks as well as creating a sense of richness when multiple towers are visible in views.

Enabled by the valley's clay soil, agriculture fed the coastal trade and remains a vital contributor to the economy and the character of the area. Arable farming generally takes place in larger fields on the wide hill tops either side of the valley and smaller fields closer to the valley bed whilst pastoral farming is more common in the lower reaches of the river, where reclaimed salt marshes and the river bed form wet pasture. In most places, there has been an enlargement of both field sizes and agricultural store buildings since mechanisation but areas of small fields bounded by hedgerows remain, such as near Baconsthorpe, or have been reinstated as on the Stody Estate. Farm complexes punctuate the landscape, many of them combining historic farmhouses and outbuildings with large threshing barns. Although some have been converted to residential or another use more recently, both these and the ones in farming use contribute to the character of the Glaven Valley through their distinctive forms.

Introduction

2 Summary of Special Inter

t J His De 4 Charact

5 Herita Assets Vulnerabilities aOpportunities

7 Managemen Plan





Whilst agriculture occupies the flanking landscape, milling is an industry that has not only been dependent on the river but has altered it. Milling has been taking place in the Glaven Valley for 1000 years, with records of 16 mills in the Domesday Book of 1086. It was a key industry until recent times, with milling all but dying out in the twentieth century so only five mill buildings remain, of which only Letheringsett Mill is still in use. Milling has shaped the course of the river, with the creation of mill ponds through the insertion of dams and the straightening and deepening of sections to enhance water flow (though some areas have been remeandered in the twenty-first century).

The appearance and use of the Glaven Valley has been driven by the landowners, some of whom were based elsewhere in Norfolk, such as the Blickling Estate, and others who lived locally. A number of sizeable historic estates with large halls are located within the Glaven Valley Conservation Area, including Wiveton Hall, Bayfield Hall, Holt Hall, Hempstead Hall and Edgefield Hall. These estates would have played a key role in the management of the land, with the owners being landlords to many people within the area. They also shaped the appearance of places, for example with the thatched estate cottages of the Stody Estate. Farms were often attached to these halls, such as at Hempstead Hall which has an extensive farm complex adjacent to the house. These halls are amongst the largest and grandest buildings in the area. Often they use local materials, such as brick and flint to give a local vernacular touch to polite architecture, as well as incorporating architectural details derived from trade with the Low Countries to embellish buildings. Others rejected local vernacular touches in favour of fashionable styles, as with the Georgian redesign of Bayfield Hall. As evidenced by the ruins of Baconsthorpe Castle, now a visitor attraction, there were rises and falls in fortunes amongst the landowners.

The character of most buildings in the Conservation Area is vernacular, with a common palette of red brick, flint and red clay pantiles. The buildings in Holt are typically more gentrified as the local market town whilst those at the centre of Brinton are unusually heavily Georgianised. There is remarkably little modern development in the Conservation Area, other than a small number of modern houses and barns, which contributes to its sense of being unchanging.

Local people and the many visitors value the area highly with its tranquillity, gentle beauty and sense of remoteness. The peaceful rural landscape, rich historic built environment, cultural interest of its historic industries, and nationally and internationally important wildlife habitats create a special place that is deeply loved.

Introduction

Z Specia

st 3

4 Charac

5 Herita

6 Vulnerabilit Opportunit

es and [–] es



Further Informatio

Section 3

Historic Development

This section describes the history of Glaven Valley and discusses how the settlement pattern has developed over time.

Contents Appendices Back

Contents

- 3.1 Introductory Summary
- 3.2 Early History
- <u>3.3 Medieval</u>
- 3.4 Sixteenth Century
- 3.5 Seventeenth Century
- 3.6 Eighteenth Century
- 3.7 Nineteenth Century
- 3.8 Twentieth and Twenty-First Centuries



2 Summary of Special Int



4 Charae Assess 5 Herita

Opportunities





3.1 INTRODUCTORY SUMMARY

The Glaven Valley is a large area, and therefore has a diverse and complex history. The area had three ports, Blakeney, Cley and Wiveton, which flourished in the medieval period. The Glaven Valley also has a rich agricultural and milling history, which connected the maritime industry to the wider landscape. These past local industries, as well as land ownership of the landscape and settlements in the area, created a shared landscape and heritage that joins the area together. Today the Glaven Valley benefits from tourism on the North Norfolk coast and much of the landscape remains agricultural.



3.2 EARLY HISTORY

Evidence of settlement in the earliest times is rare but discoveries of single objects, such as worked flints, have been found dating from the Palaeolithic, Mesolithic and Neolithic periods within the Conservation Area. There are also two important clusters of evidence that suggest settlement. On and around Salthouse Heath, which straddle the northeast boundary of the Conservation Area, bowl barrows dating from the late Neolithic to late Bronze Age indicate early settlement in the area between 2400 and 1500BC.⁰⁴ There is also evidence of prehistoric settlement in a series of burnt flints and mounds which were discovered on Edgefield Heath as well as other finds in the parish. Scattered finds from the Bronze Age have been found elsewhere in the Conservation Area. such as in Stody parish. (For more information, see the Archaeological Summary in Section 5.6.)

It is thought, based on below ground archaeology, that there were Roman-era settlements in or around Brinton and in Blakeney parish. There may have been some villas in the landscape elsewhere in the valley, such as at Baconsthorpe. Evidence of Roman activity has been found, most notably a hoard of Roman coins near Baconsthorpe at the river's source dated 271 AD.⁰⁵ In the late Roman period, the Glaven Valley may have been affected by raids by the Picts and Saxons and early Anglo-Saxon finds have been identified in the Glaven Valley.

By the Anglo-Saxon period, there was substantial settlement in the Glaven Valley, which is nationally important since Norfolk has some of the best-preserved evidence for settlement in this period.⁰⁶ Most of the villages were recorded in the Domesday Book of 1086, which also described what had existed in 1066 at the end of the Anglo-Saxon period. Holt was noted as having a market already established. Sixteen mills were recorded in the Glaven Valley, including five in the parish of Holt alone.⁰⁷ Many of the parish churches in the Conservation Area are built on Anglo-Saxon foundations and some have standing masonry from this time such as some of the masonry at the old tower of St Peter and St Paul, Edgefield.⁰⁸

Introduction

Summary of Special Inter

3 Historio Develo Charac

5 Herita

Opportunities



Further Informatio



3.3 MEDIEVAL

Whilst the settlements in the Glaven Valley mostly existed by the start of the medieval period, they would have sat in a different landscape of large areas of common land, such as around Hunworth, and small fields, the boundaries of which sometimes survive as archaeological evidence. There may also have been other small settlements, which have since been lost, such as at Bayfield, where the ruins of St Margaret's church survive. Churches and timber framed halls would have been the largest and most impressive buildings in the villages.

The first mention of the Glaven Ports of Blakeney, Wiveton and Cley-next-the-Sea, which traded in fish and salt, was in 1230 in the Patent Rolls concerning the release of a ship no longer needed for the King's service from Blakeney and Cley.⁰⁹ Other exports from the Glaven ports included corn, cloth and wool which were products of the inland economy in Norfolk. Imports from the continent included salt, coal and wine.¹⁰

The Glaven River at this time was tidal, with the tides reaching as far up as Glandford. In about 1310, a stone bridge was built at Wiveton linking Blakeney and Cley; prior to this the land route at high tide involved a two-mile detour inland to the ford at Glandford.¹¹

During the medieval period, some of the village settlement patterns altered. Around the twelfth century, settlements began to develop around greens. Edgefield's layout suggests that the core of the village moved over time in that its original medieval church is located now west of the village centre which is focused around a green.

The medieval period was a time of wealth in Norfolk and this was expressed in the construction of the churches. Whilst all the churches in the Glaven Valley contain evidence of this, within the Conservation Area, St Margaret's church at Bayfield was extended in the fourteenth and fifteenth centuries. In Edgefield the old church of St Peter and St Paul was altered in the fourteenth and fifteenth centuries and the Decorated windows and arcades of the earlier century sit alongside the Perpendicular windows of the later century in the new church of St Peter and St Paul.

The medieval period was a religious one and just to the west of the Glaven Valley was the shrine at Walsingham Abbey, which became one of the most venerated and visited shrines in Europe from the mid-thirteenth century. It is thought that some pilgrims both from England and abroad arrived by boat through the Glaven ports as this would have been a quicker mode of transport than by road. The scheduled remains of a medieval cross in Sharrington are also thought to have marked a pilgrims' route to Walsingham approaching from the south-east.¹²

Blakeney was one of only a handful of settlements marked on the Gough Map,¹³ dating from the late

fourteenth/early-fifteenth century, indicating the prominence of the Glaven ports in the area. The milling industry and agriculture continued in the Glaven Valley during this period.

Reflecting the wealth it was possible to garner in this period, between c.1460 and1486, John Heydon and his son Sir Henry Heydon constructed a fortified house with two gatehouses and a moat to the north of Baconsthorpe. Built of coursed brick with stone and flint dressings, the buildings and curtain walls were impressive structures that incorporated fine architectural detailing. John Heydon initially became wealthy as a lawyer but the family grew their wealth in the wool trade.

3.4 SIXTEENTH CENTURY

By the early sixteenth century, the Glaven estuary was flourishing in terms of coastal and foreign trade, the former largely depended on salt fish. Foreign trade stemmed mainly from the Low Countries, Norway and Iceland, with imports centring around brick, iron, building stone and rope. Exports largely consisted of agricultural exports, barley, malt and grain which would have come partly from the Glaven Valley. During the sixteenth century, a trade of coal import and grain export emerged alongside the thriving fishing industry. In 1589 there was mention of the first Blakeney ship sailing for the Mediterranean to source exotic goods and spices.¹⁴

Introductio

Z Special I

3 Historic Developi

4 Character Assessme Heritage Assets

Vulnerabilities
 Opportunities

7 Managemer Plan Burther Information

Contents Appendices Contents

The first detailed map of the haven, a nineteenth century facsimile of a 1586 map gives visual evidence of the Glaven Valley and the settlements in the area during the late sixteenth century. The map depicts ships out to sea and in the haven, demonstrating the importance of trade to the ports. Sheep are also shown grazing on the marshes, with cows, horses and pigs shown on the agricultural land south of the villages. A windmill is shown at Wiveton and each of the villages has a church with Blakeney having a second church where a friary was once located.

In the early sixteenth century, Sir John Heydon converted the east range of Baconsthorpe to provide a wool processing factory, indicating that the area also participated in the wool trade that provided East Anglia with much of its wealth in this period.

During the sixteenth century, the oldest extant parts of Bayfield Hall were built. Although the fabric has since been extensively altered, some of the Elizabethan masonry survives.¹⁵

> Map of Blakeney Haven and the Port of Cley, nineteenth century facsimile of a 1586 original, thought to have been surveyed by John Darby (Norfolk Record Office)



Introduction

2 Sumi

3 Historic

4 Character

5 Heritar

Opportunities





3.5 SEVENTEENTH CENTURY

During the seventeenth century, coastal trade increased; Blakeney and Cley were the major passage for the agricultural produce of north-east Norfolk. However, from the seventeenth century, foreign trade began to decline. During this century landowners began reclaiming and draining marshland to increase the acreage of their pasture and make the saltings more profitable. As a result, the river through both Wiveton and Cley was cut off, obstructing the passage of ships to Wiveton and Cley and ultimately leading to their decline as ports. The year 1612 also saw a devastating fire in Cley that destroyed 117 buildings and resulted in the migration of the village core northwards, a movement evidenced by the medieval church's location at the southern end of the village.

As well as agriculture, the land in the Glaven Valley was used to keep flocks of sheep and dairy herds were kept on most farms from the 1600s.¹⁶

During the seventeenth century, a number of the larger surviving halls or houses in the area were constructed, some probably on the sites of earlier houses: Wiveton Hall (1652-3); Hempstead Hall (largely rebuilt c.1880 but seventeenth century fabric survives); Edgefield Hall (c.1600); Lowes Farm House, Edgefield (1637); Vale House, Stody (c.1600); Lawn Farm House, Holt; Langer Farm House, Edgefield; Hunworth Hall (c.1700) There were also alterations made to Bayfield Hall (near Holt) during the mid-seventeenth century.¹⁷ Whilst Stody Hall existed on the site as early as 1086, the present building dates from the 1600s, though much of the fabric was altered later in the century.¹⁸ At Baconsthorpe, on the other hand, the fortunes of the Heydon family had declined and the Castle was mostly dismantled and the materials sold for use in other buildings, such as Felbrigg Hall.

3.6 EIGHTEENTH CENTURY

The eighteenth century saw the continued alteration of Bayfield Hall in 1740, as well as some new building in the area such as Bayfield Brecks in 1799 for John Savory, a prosperous miller from Burnham Overy. It was during the eighteenth century the church of that St. Margaret, Bayfield was recorded to be in ruins.¹⁹ The village of Bayfield which once surrounded the church no longer exists and was most probably abandoned or destroyed during the eighteenth century.

Faden's map of Norfolk (reproduced on pages 21-22), dating to 1797, gives a detailed view of the Glaven Valley at the end of the century. It shows all the major villages in the area: Cley, Blakeney, Wiveton and Morston, Holt, Glandford, Letheringsett, Hunworth, Stody, Thornage, Brinton, Sharrington, Baconsthorpe, Hempstead and Edgefield. Cley, Blakeney and Wiveton Marshes have been marked as drained, with one visible embankment, a result of the embankment the previous century. Wiveton Mill (a windmill no longer existing) is illustrated to the west of Wiveton. Glandford Mill is also shown to the east of Glandford village. A mill is also marked at Letheringsett and windmills to the southwest of Holt and south of Edgefield. Though these are the only mills marked within the Conservation Area, it is known that there were more, such as at Hunworth which was built c.1750. There are also a number of other windmills outside the Conservation Area shown on Faden's map, which reinforces the significance of milling to the area. Generally windmills were located on exposed ground, either near the coast as at Cley, or on rises in the land, as at Edgefield.

The map also shows the meandering course of the river over the floodplain. There is one section which appears to have been straightened, marked as Hempstead Beck, to the east of Hunworth. This would have been done to increase the flow of water to the mills to provide more power to the milling machinery.

Other features marked on the map include Bayfield Hall and a Summer House to the west (on a hill now known as Summer House Hill). Various other halls, parsonages, public houses and farms are also marked. The general pattern of development in the Conservation Area is shown as much the same as it is today, with dispersed halls, farms and mills in the landscape between the settlements.

Introductio

Z Specia

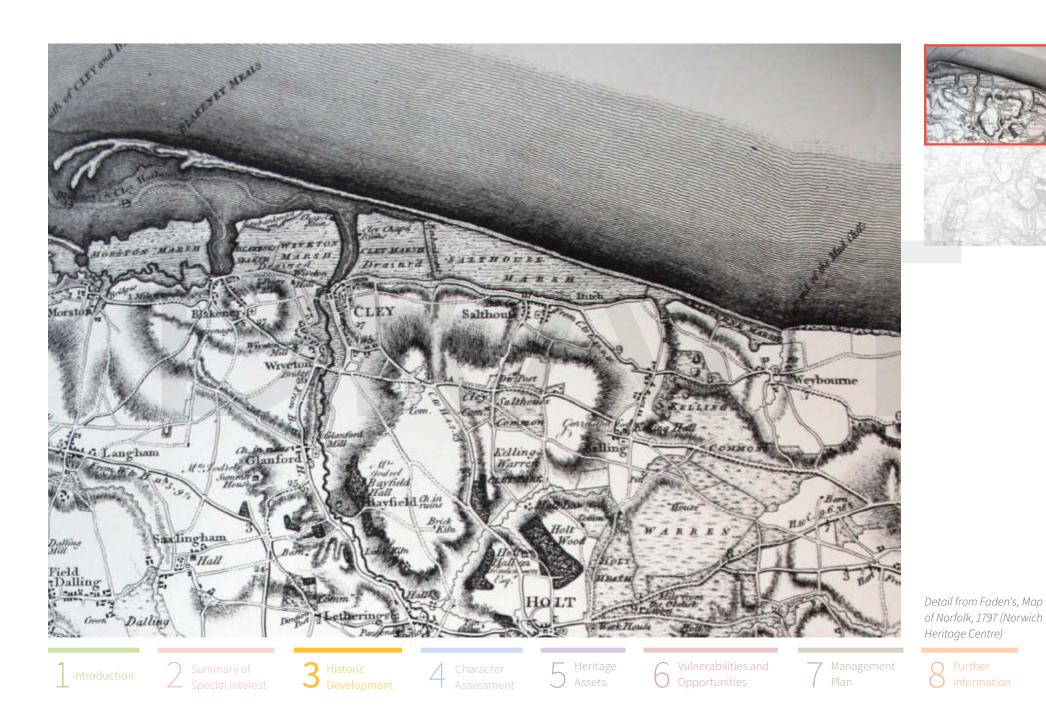
st **3** Historic Developi

4 Characte Assessm Heritage
 Assets

Vulnerabilities
 Opportunities

7 Managemer Plan





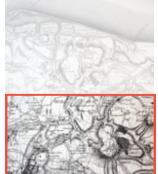






↑ Assessment

O Development



Detail from Faden's, Map of Norfolk, 1797 (Norwich Heritage Centre)

8 Further Informat

Contents Appendices Back

The Britiffe family owned much of Holt, Hunworth and the surrounding area from the seventeenth century. A map made in 1726 by James Corbridge, commissioned by Robert Britiffe, showed the extent of Robert Britiffe's estate. It centred on Hunworth Hall (1699) and also showed the adjoining parishes of Stody, Brinton, Briningham, Thornage and Holt. Stody or 'Studday' Hall, lies next to the church in Stody. Hunworth Hall, church and mill are represented on the map, but the southern end of the village around the green are not shown. Thornage Hall and its large barn are also marked.



James Corbridge, A survey of the estate of Robert Britiffe Esq being in the parishes of Hunworth, Studday, Holt, Thornage, Briningham in Norfolk, 1726 (Norfolk Record Office)

Introduction

2 Summary Special Int est **3** Historic Develop 4 Charae Assess 5 Herit

6 Vulnerabilitie Opportunitie

and 7 M

Management Plan

Further Informatio

Contents Appendices 🖓 Back

3.7 NINETEENTH CENTURY

3.7.1 Ownerships in the Early-Nineteenth Century

Through comparing the Tithe and Inclosure Maps of the area, dating from the 1820s-40s, we can discern the landowners with the largest land holdings over the area. There are a number of owners across the Glaven Valley, one of the largest being Caroline Hobart, Dowager Lady Suffield, owner of the Blickling estate between 1793 to 1850. Lady Suffield owned and rented out arable and pasture lands around Stody, Edgefield, Holt, Hunworth and Thornage, including Stody Hall and Hunworth Hall. Other key land owners included James Cooke, who owned and rented out land in Thornage and Holt; Sir Jacob Astley, who owned and rented out pasture and arable land in Thornage and Stody; and Lord George Calthorpe, William Buck, Thomas Crofts, George Nathaniel Best and John Bolding, who all owned land around Wiveton, Blakeney and Glanford. William Buck was the owner of Wiveton Hall.

3.7.2 Mills

Milling continued to be a key industry along the river and in the late-eighteenth/early-nineteenth century. The mill buildings at Hempstead (originally called Holt Mill), Thornage and Letheringsett were replaced and further sections of the river were straightened. In 1803 Richard Gurney purchased Hempstead Estate for sporting purposes and erected a dam below the junction of the main stream and a tributary. The mill, which was likely to have existed in some form in this location from the Domesday Survey (one of the five mills in Holt mentioned), was rebuilt by Gurney in the early nineteenth century, which is the building that still stands today. The mill effectively dammed the river, creating the mill pond behind the house. Selbrigg pond had also been created in c.1810 further up the river in an attempt to provide sufficient water to power the mill wheel. Water from Upper Pond, New Decoy Pond and Horsepit Pond also fed the mill. The latter was originally a horse pond for Red House Farm, just outside the current Conservation Area boundary. The mill continued to have problems with insufficient water supply and in 1905 the mill wheel was removed and replaced with a turbine.²⁰ The 1886 OS map shows this arrangement, with the mill building to the southwest, the mill pond behind and Selbrigg Pond to the north-east. The dotted line seen to the east of the mill house indicates the course of the river before it was diverted slightly to the west to accommodate the mill.²¹ Sections of the river between the pond have been straightened to aid water flow.

Introduction

Summary Special Int

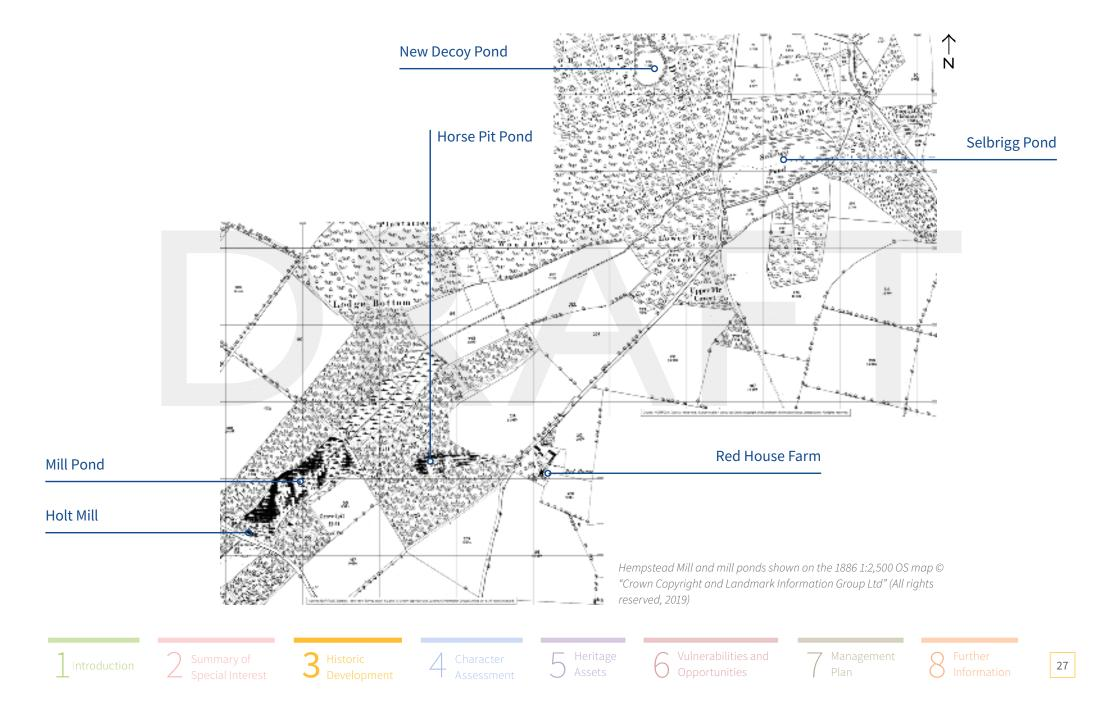
3 His Dev 4 Charact

5 Heritage

6 Vulnerabilitie Opportunitie 7 Manageme Plan



Contents Appendices Back



Contents Appendices Back 1_n)

A mill had been on the site of Thornage Mill (now Mill Farm) since the thirteenth century. In the lateeighteenth/early-nineteenth century the mill building was rebuilt. The course of the river was altered to accommodate the new building, to move it to a part of the land which could hold the mill dam without flooding.²² The mill pond is seen on the 1885-86 OS map. The mill machinery from this work still survives, though the building was converted into a house in 1986.



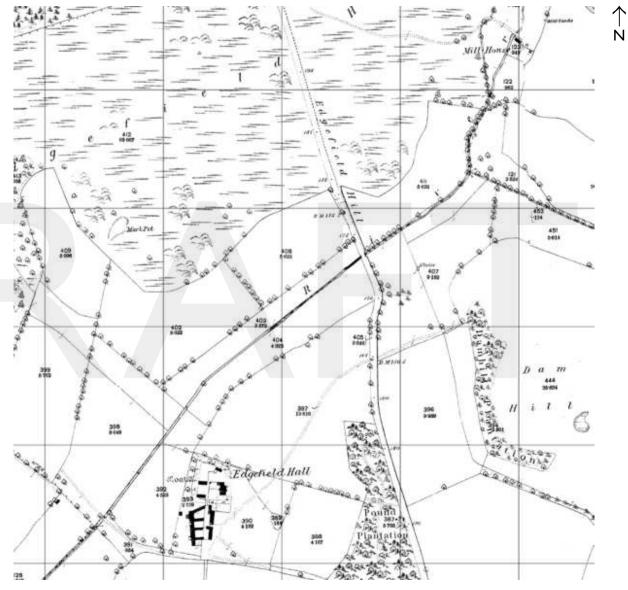
Thornage Mill and mill pond shown on the 1885-86 1:2,500 OS map © "Crown Copyright and Landmark Information Group Ltd" (All rights reserved, 2019)

Contents Appendices 🖓 Back

Letheringsett also had a new mill building in 1802, which replaced an eighteenth century building that burnt down. A mill had been on this site since Tudor times.²³ It was restored in the 1980s and is now the only working watermill in Norfolk.

As well as new mill buildings, stretches of the river were straightened and deepened during the nineteenth and twentieth centuries to speed up drainage.²⁴ This is particularly obvious in stretches between Hempstead Mill and Hunworth on the 1886-87 OS map. On the section reproduced adjacent, straight sections of the river can be seen, together with a Mill House north-east of Edgefield Hall, which is no longer present. There are, however, remnants of the tracks created in the medieval period to provide access.²⁵

Straightened section of river north of Edgefield Hall and now lost Mill House shown on the 1886-87 1:2,500 OS map © "Crown Copyright and Landmark Information Group Ltd" (All rights reserved, 2019)



Introduction

2 Summary Special In rest 3^HD

4 Character Assessment 5 Heritage Assets Vulnerabilities Opportunities 7 Managem Plan

Bruther Information

Contents Appendices 🖓 Back

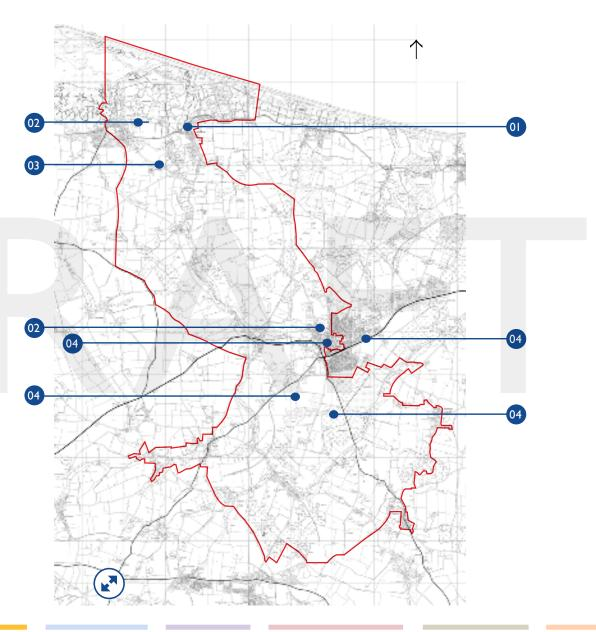
In addition to the water mills already present in the area, Cley windmill was built in about 1819. It is five storeys with a white painted wooden cap, sails and fantail and commands an impressive view over the coastline. Whilst Cley windmill is the only mill to survive with sails, former windmills survive as towers outside of the Conservation Area at West Runton, Hickling Heath, Weybourne Mill, and Roughton.

Former windmills within the Glaven Valley can be seen on Faden's Map of Norfolk 1797, Bryant's Map of Norfolk 1826 and historic OS mapping from the late nineteenth century onwards. The New Mill was located south-east of Holt whilst the successive windmills at Edgefield were located west of the village centre. A windmill also existed at Blakeney; the structure was derelict in 1912 and underwent some restoration in 1981. Earlier mills once existed elsewhere in the Glaven Valley including post mills at Hunworth, Hempstead, Letheringsett and near to Common Hill, south-west of Holt.²⁶

WINDMILLS: GLAVEN VALLEY

- 01 Cley Windmill
- 02 Windmill Corn (1886)
- 03 Possible site of Wiveton Windmill
- 04 Site of post medieval windmill

Baseplan © North Norfolk District Council. Reproduced by permission of Ordnance Survey © Crown copyright and database right [2009]. All rights reserved. Ordnance Survey Licence number 100018623. This plan is not to scale.



Introduction

Sur Sur

rest 3 Hi

4 Character Assessmer

5 Heritage Assets Vulnerabilities aOpportunities

7 Managemen Plan

3.7.3 Other Building Projects

Built development remained sparse in-between the settlements, mainly consisting of farms and mills. The owners of the larger estate houses in the area such as Wiveton Hall and Bayfield Hall introduced a formal landscape to the fields of the Glaven Valley. Some key building and landscaping projects included the lake at Bayfield Hall created as an ornamental feature in the early-nineteenth century. Holt Hall was rebuilt in the mid-nineteenth century. Baconsthorpe Hall was also rebuilt whilst Brinton Hall was remodelled. St Peter and St Paul, the medieval church on the outskirts of Edgefield, was taken down in 1883 to provide materials for a new church closer to the village centre.²⁷

The railway arrived in North Norfolk in the 1870s/80s, which enabled cheaper and faster transportation of goods, therefore terminating the already dwindling streams of trade to and from the Glaven ports. Holt was the only settlement within the Glaven Valley to have a station on the railway, which was constructed in the 1880s. The possibility of a station at Brinton was explored and abandoned as being too costly by the railway company. However, just beyond the Conservation Area, Melton Constable developed as a railway town with a major workshop at the junction built there in the early twentieth century. The now abandoned railway line from Holt runs in a 'S' shape from the south-west corner of the town, exiting the Conservation Area between Thornage and Stody. The railway bridge across the road north of Hunworth now gives views over the river and Hunworth Meadows. The railway led to the flowering of the tourist industry, with more people able to travel easily and affordably to the coast by train.

In 1882, Sir Alfred Jodrell inherited the Bayfield Hall estate, which included the land in and around Glandford. Over the next four decades, he rescued the church from ruin, rebuilt the mill and constructed a model village of brick and flint cottages with Dutch gables, which give the village its characteristic appearance.



The cottages in Glandford have Dutch gables illustrating how the feature had become part of the character of the Glaven Valley



The rebuilt church at Edgefield



The remodelled Brinton Hall

Introduction

Z Summ

: 3 Hist Dev 4 Characte Assessm Assets

Vulnerabilities ar Opportunities 7 Management Plan





3.8 TWENTIETH AND TWENTY-FIRST CENTURIES

The milling industry declined during the twentieth century, with mills closing and becoming vacant or even lost altogether, as in the case of the lost mill house near Edgefield Hall seen on the 1886-87 OS map. Milling ceased at Hempstead (Holt) Mill in the 1960s and the building is currently vacant.²⁸ At Thornage Mill (Mill Farm), milling ceased in 1938 and the mill was converted into a private residence in the 1980s.²⁹ Hunworth Mill was converted into a private house in the 1960s and Glandford Mill in the 1970s after milling had ceased in 1953.³⁰ Letheringsett is the only mill on the river still used as a working flour mill. In recent years parts of the river that had been straightened for the purposes of milling have been restored to their natural forms to put back pools, riffles³¹ and meanders for the benefit of river dynamics and biodiversity.³²

The twentieth century saw residential development increase on the outskirts of settlements. Larger housing estates were mainly concentrated around Holt and Blakeney, with smaller developments of less than 10 houses on the edges of Wiveton, Cley-next-the-Sea and Edgefield. Numbers 1-8 Holt Road, for example, are a series of semi-detached houses built in 1912 and are an unusual example of Pre-World War I parish council housing. The Stody/Blickling Estate was also active in building new dwellings, notably the thatched cottages on the Hunworth Road, the thatched lodges in Stody and, later, the red brick cottages in Hunworth. Individual houses have also been constructed within settlements filling in gap sites or replacing earlier buildings, and on a few occasions, houses have been built in the wider Glaven Valley. At the southern end of the conservation area, Stody Lodge was rebuilt in 1933.

Arable and pastoral agriculture continues to be a key industry in the Glaven Valley. Despite the majority of farms possessing dairy herds throughout the previous centuries, by the end of the 1960s most had vanished with some exceptions, such as Grange Farm, Stody.³³ Farming methods have changed and with increasing mechanisation, field boundaries, usually hedgerows, were removed to create much larger fields. The plan on page 46 indicates the field boundaries lost, which has changed the appearance of the landscape of the valley.

The tourism replaced trade as the key industry in the Glaven Ports in the twentieth century. Today the North Norfolk coast, as well as the Glaven Valley, is a draw for holiday makers, walkers, bird-watchers and those with an interest in the natural environment. In 2007, an eco-friendly visitor centre opened opposite the Cley Marshes, just outside the conservation area. The increased demand for second homes and holiday lets has resulted in an enhancement of the appearance of many historic buildings, especially in Cley and Blakeney, but also an increased number of building extensions and some suburbanisation of boundary treatments and driveways.



One of the pairs of semi-detached houses in Edgefield that is a rare example of pre-war parish council housing



The early twentieth century thatched cottages built for those living on the Stody estate

Introduction

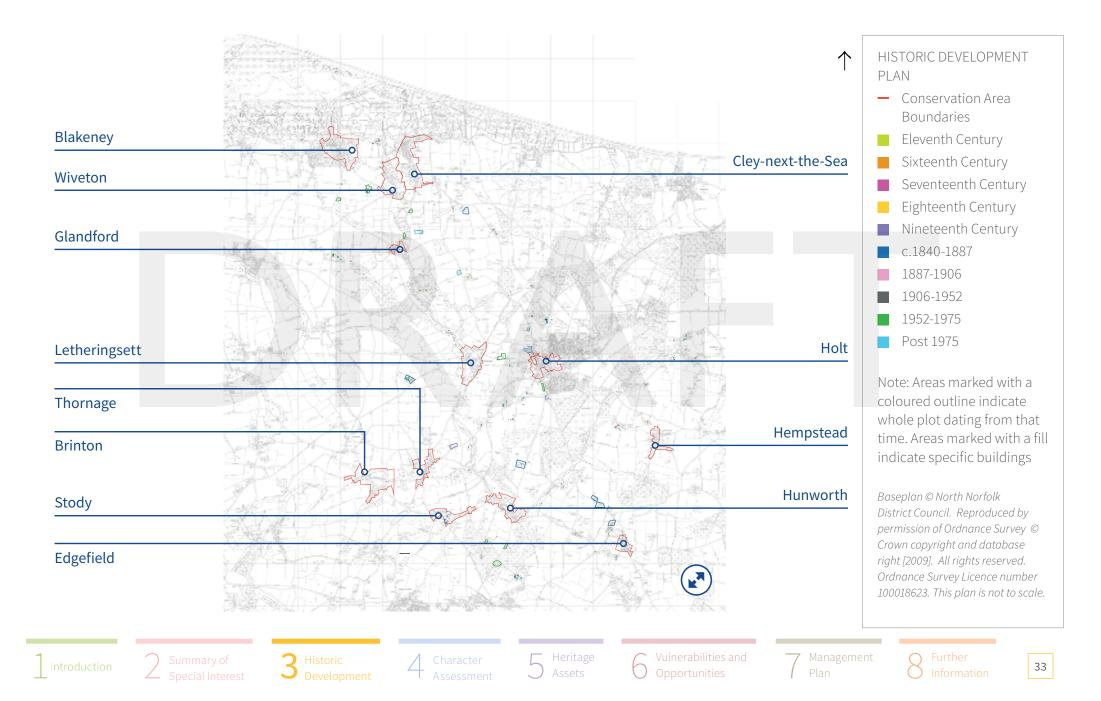
Summ Specia st **3** Hist Dev 4 Charact

5 Herita

6 Vulnerabilities Opportunities

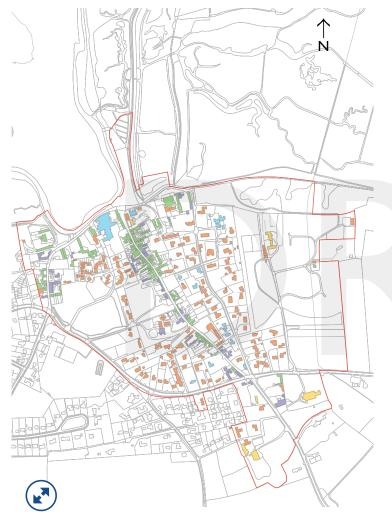






Contents Appendices 🖓 Back

Blakeney



© North Norfolk District Council. Reproduced by permission of Ordnance Survey © Crown copyright and database right [2009]. All rights reserved. Ordnance Survey Licence number 100018623. HISTORIC DEVELOPMENT

- Pre-1700
- 1700 to 1825
- 1825 to 1900
- 1900 to 1950
- 1950 to Present

This plan indicates the age of the existing built fabric of the main buildings and structures in Blakeney. It is mostly based on a comparison of historic maps with limited verification through viewing of the existing building from the street. Some buildings may have been constructed in phases but generally only the main phase is shown here. Some buildings may have been partially rebuilt or substantially repaired since they were first built but their footprint was unchanged and so the change is not obvious in map comparisons. Where this is the case, generally the building is coloured for the earliest date that it appears on the map.

This plan is not to scale

Introduction

Summary Special In



Character

5 Herita

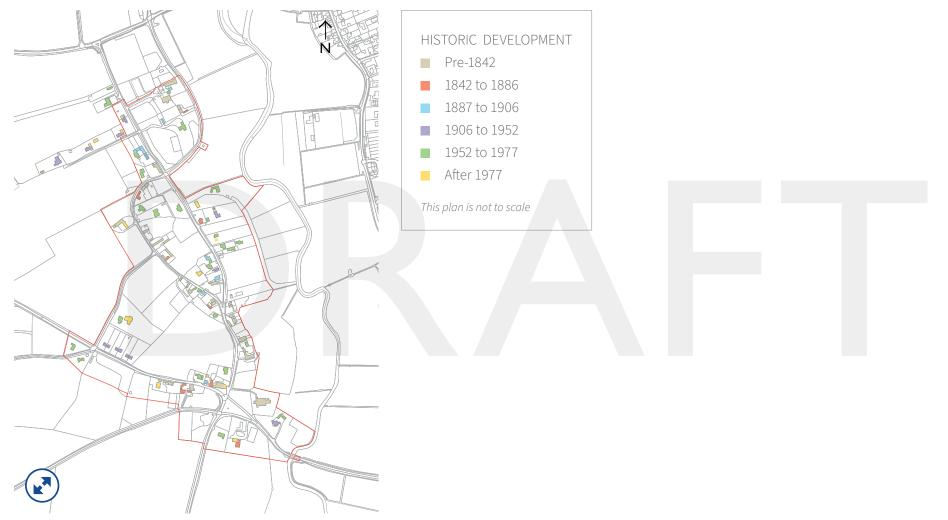
6 Vulnerabilit Opportunit







Wiveton



© North Norfolk District Council. Reproduced by permission of Ordnance Survey © Crown copyright and database right [2009]. All rights reserved. Ordnance Survey Licence number 100018623.

Introduction

2 Summary Special In 3 Historic Development

4 Character Assessment 5 Heritage Assets 6 Vulnerabilities Opportunities







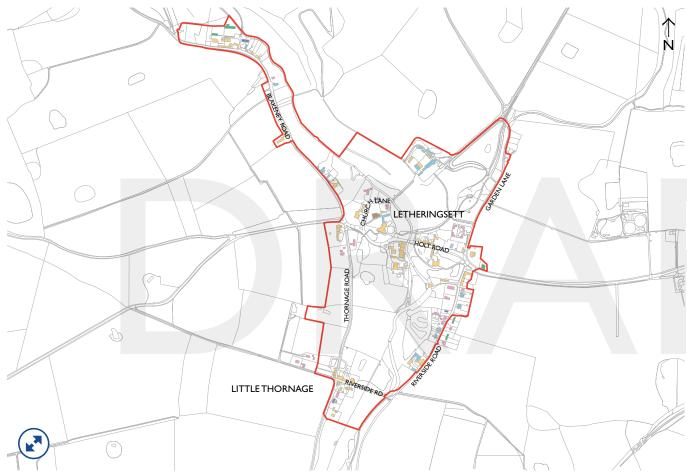


Historic Development Plan © North Norfolk District Council. Reproduced by permission of Ordnance Survey © Crown copyright and database right [2009]. All rights reserved. Ordnance Survey Licence number 100018623. This plan is not to scale.

8 Infor



Letheringsett



Historic Development Plan © North Norfolk District Council. Reproduced by permission of Ordnance Survey © Crown copyright and database right [2009]. All rights reserved. Ordnance Survey Licence number 100018623. This plan is not to scale.



This plan indicates the age of the existing built fabric of the main buildings and structures in Letheringsett and Little Thornage. It is mostly based on a comparison of historic maps with limited verification through viewing of the existing building from the street. Some buildings may have been constructed in phases but generally only the main phase is shown here. Some buildings may have been partially rebuilt or substantially repaired since they were first built but their footprint was unchanged and so the change is not obvious in map comparisons. Where this is the case, generally the building is coloured for the earliest date that it appears on the map.

Introduction

Summary Special Ir Historic Developmer 4 Character

5 Heritage

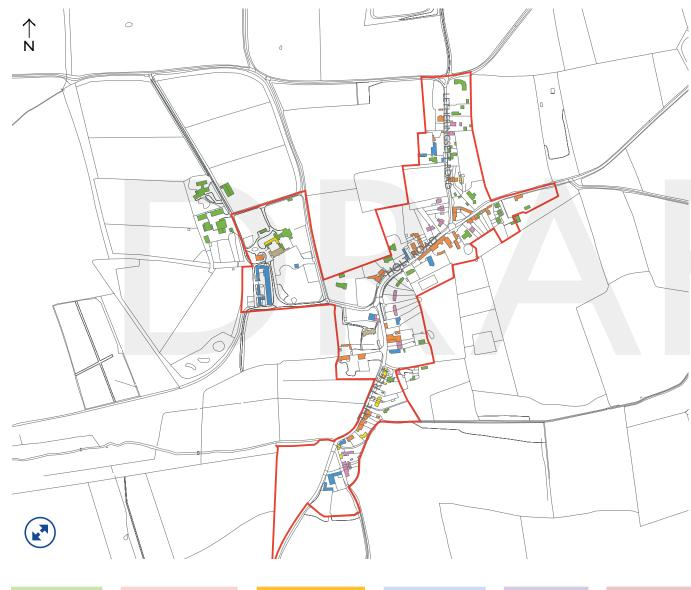
6 Vulnerabilities

7 Managemen Plan





Thornage





This plan indicates the age of the existing built fabric of the main buildings and structures in Thornage. It is mostly based on a comparison of historic maps with limited verification through viewing of the existing building from the street. Some buildings may have been constructed in phases but generally only the main phase is shown here. Some buildings may have been partially rebuilt or substantially repaired since they were first built but their footprint was unchanged and so the change is not obvious in map comparisons. Where this is the case, generally the building is coloured for the earliest date that it appears on the map.

Introduction

Summary ofSpecial Interest

Historic Developmen 4 Character Assessmen Heritage Assets

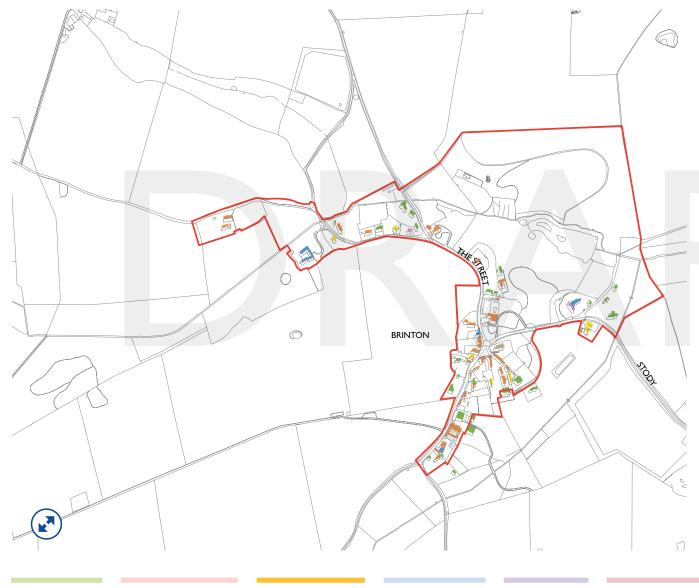
Opportunities







Brinton





This plan indicates the age of the existing built fabric of the main buildings and structures in Brinton. It is mostly based on a comparison of historic maps with limited verification through viewing of the existing building from the street. Some buildings may have been constructed in phases but generally only the main phase is shown here. Some buildings may have been partially rebuilt or substantially repaired since they were first built but their footprint was unchanged and so the change is not obvious in map comparisons. Where this is the case, generally the building is coloured for the earliest date that it appears on the map.

Introductio

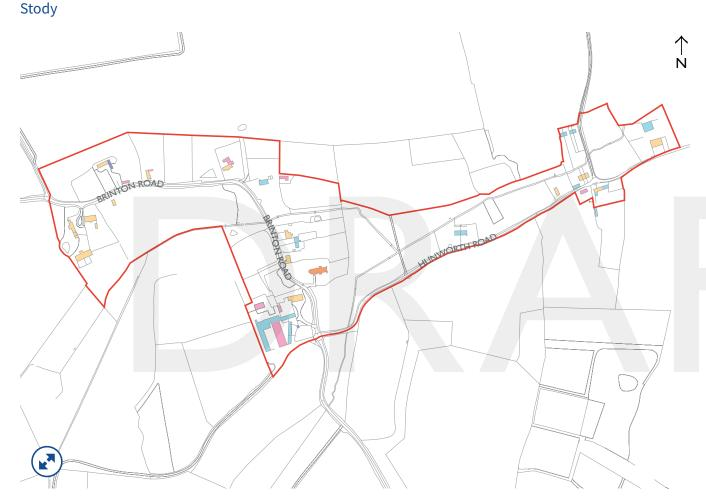
Summary of Special Interes 3 Historia Develop 4 Characte Assessme Heritage Assets

Vulnerabilities aOpportunities

7 Management Plan







Historic Development Plan © North Norfolk District Council. Reproduced by permission of Ordnance Survey © Crown copyright and database right [2009]. All rights reserved. Ordnance Survey Licence number 100018623. This plan is not to scale.

HISTORIC DEVELOPMENT Conservation Area Boundary Norman and Medieval 1600-1838 1838-1881/87 1887-1905/06 1906-Present

This plan indicates the age of the existing built fabric of the main buildings and structures in Stody. It is mostly based on a comparison of historic maps with limited verification through viewing of the existing building from the street. Some buildings may have been constructed in phases but generally only the main phase is shown here. Some buildings may have been partially rebuilt or substantially repaired since they were first built but their footprint was unchanged and so the change is not obvious in map comparisons. Where this is the case, generally the building is coloured for the earliest date that it appears on the map.

Introduction

2 Summa Special .

4 Character Assessment Heritage

6 Vulnerabilities Opportunities











Historic Development Plan © North Norfolk District Council. Reproduced by permission of Ordnance Survey © Crown copyright and database right [2009]. All rights reserved. Ordnance Survey Licence number 100018623. This plan is not to scale.



This plan indicates the age of the existing built fabric of the main buildings and structures in Edgefield. It is mostly based on a comparison of historic maps with limited verification through viewing of the existing building from the street. Some buildings may have been constructed in phases but generally only the main phase is shown here. Some buildings may have been partially rebuilt or substantially repaired since they were first built but their footprint was unchanged and so the change is not obvious in map comparisons. Where this is the case, generally the building is coloured for the earliest date that it appears on the map.

Introductio

Summai Special 3 His

4 Charact

5 Heritag

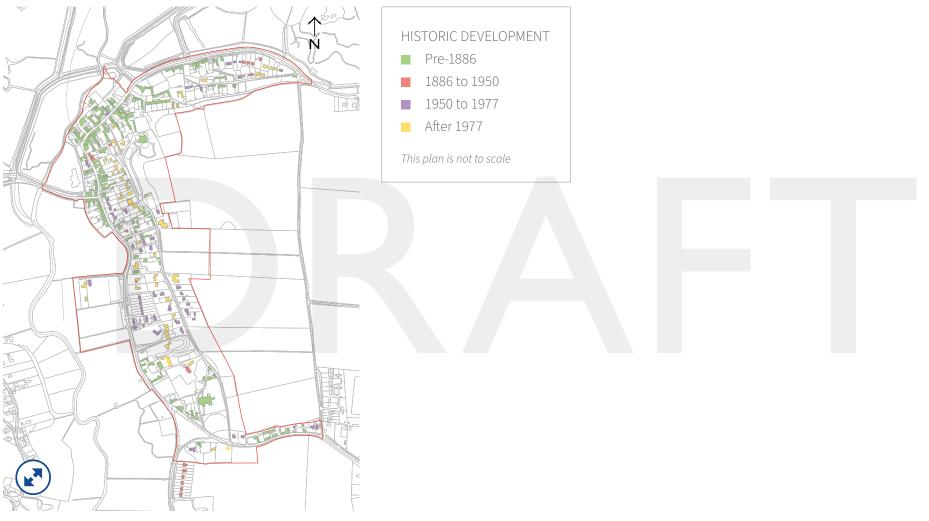
Vulnerabilities
 Opportunities

7 Managemer Plan





Cley-next-the-Sea



© North Norfolk District Council. Reproduced by permission of Ordnance Survey © Crown copyright and database right [2009]. All rights reserved. Ordnance Survey Licence number 100018623.

Introductior

Summary Special Int

Historic Development

4 Character Assessment 5 Herita

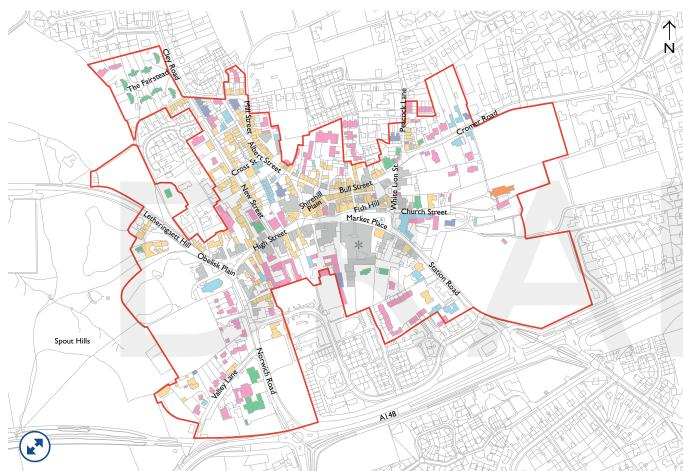
6 Vulnerabilities





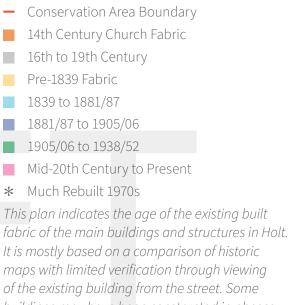


Holt



Historic Development Plan © North Norfolk District Council. Reproduced by permission of Ordnance Survey © Crown copyright and database right [2009]. All rights reserved. Ordnance Survey Licence number 100018623. This plan is not to scale.

KEY



maps with limited verification through viewing of the existing building from the street. Some buildings may have been constructed in phases but generally only the main phase is shown here. Some buildings may have been partially rebuilt or substantially repaired since they were first built but their footprint was unchanged and so the change is not obvious in map comparisons. Where this is the case, generally the building is coloured for the earliest date that it appears on the map.

Introductior

Summary Special Int 4

Character Assessment Heritage Assets Vulnerabilitie

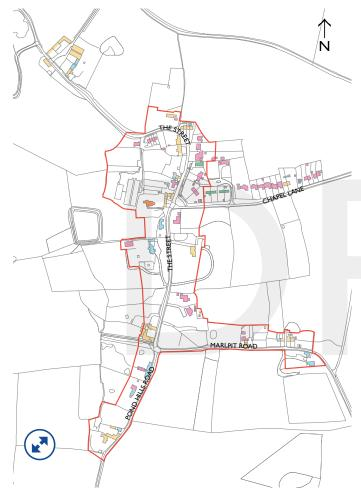
7 Manageme





Contents Appendices 🖓 Back

Hempstead



Historic Development Plan © North Norfolk District Council. Reproduced by permission of Ordnance Survey © Crown copyright and database right [2009]. All rights reserved. Ordnance Survey Licence number 100018623. This plan is not to scale.

KEY

- Conservation Area Boundary
- 14th Century Church
- 1600-1841
- 1841-1881/87
- 1881/87-1905
- 1905-1950
- 1950-Present

This plan indicates the age of the existing built fabric of the main buildings and structures in Hempstead. It is mostly based on a comparison of historic maps with limited verification through viewing of the existing building from the street. Some buildings may have been constructed in phases but generally only the main phase is shown here. Some buildings may have been partially rebuilt or substantially repaired since they were first built but their footprint was unchanged and so the change is not obvious in map comparisons. Where this is the case, generally the building is coloured for the earliest date that it appears on the map.

Introduction

Summary (
 Special International International

3 Histo Devel 4 Characte

5 Herita

6 Vulnerabilit Opportunit 7 Managem Plan





Hunworth



Historic Development plan © North Norfolk District Council. Reproduced by permission of Ordnance Survey © Crown copyright and database right [2009]. All rights reserved. Ordnance Survey Licence number 100018623. This plan is not to scale.



This plan indicates the age of the existing built fabric of the main buildings and structures in Hunworth. It is mostly based on a comparison of historic maps with limited verification through viewing of the existing building from the street. Some buildings may have been constructed in phases but generally only the main phase is shown here. Some buildings may have been partially rebuilt or substantially repaired since they were first built but their footprint was unchanged and so the change is not obvious in map comparisons. Where this is the case, generally the building is coloured for the earliest date that it appears on the map.

Introduction

Summar Special I 3 Historia

4 Characte

5 Heritage

Vulnerabilities
 Opportunities



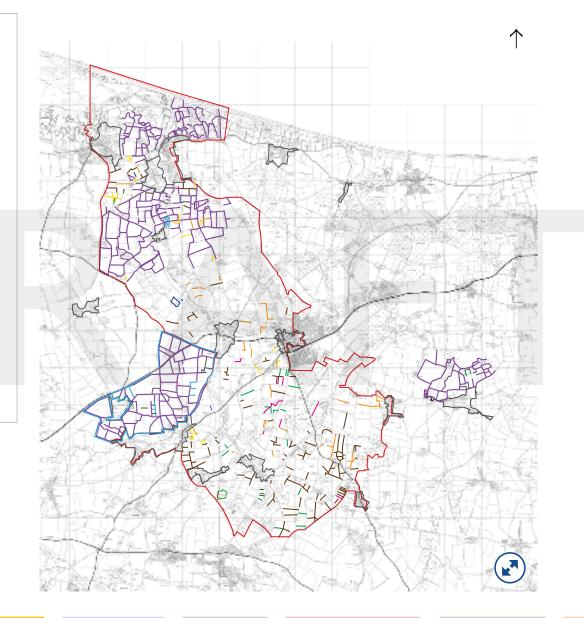


Contents Appendices 🖓 Back

HISTORIC BOUNDARIES

- Conservation Area Boundaries
- Original Tithe Boundaries
- Boundary from Tithe Maps- 1838-1845 -Disappeared by 1891 OS Maps
- Boundary Changes on 1906 OS Map made between 1891 and 1906 (disappeared)
- Boundary Changes on 1958 OS Map made between 1906 and 1958 (disappeared)
- Boundary Changes on 1981 OS Map made between 1958 and 1981 (disappeared)
- Boundary Changes on this Map made between 1981 and 2017 (disappeared)
- 2018 Additions

Baseplan © North Norfolk District Council. Reproduced by permission of Ordnance Survey © Crown copyright and database right [2009]. All rights reserved. Ordnance Survey Licence number 100018623. This plan is not to scale.



Introduction

2 Summ

f Historic Prest Develop 4 Character Assessme

– Heritage D Assets Vulnerabilities
 Opportunities

7 Management Plan



Section 4

Character Assessment

This section describes the elements of the Glaven Valley Conservation Area that contribute to its setting, architecture, form, street pattern and townscape character.

Contents Appendices Back

Contents

- 4.1 Overview and Location
- <u>4.2</u> Landscape
- <u>4.3</u> <u>Views</u>
- 4.4 Roads, Tracks, Pathways and Boundaries
- <u>4.5</u> <u>Settlements</u>
- 4.6 Buildings
- <u>4.7</u> <u>Setting</u>



2 Summar Special I



HIII

11 11

111

4 Charact Assessm

5 Herita Asset O Vulnerabilities Opportunities





4.1 OVERVIEW AND LOCATION

The Glaven Valley Conservation Area covers an area approximately nine miles long from its northern point at the eastern end of Blakeney Point down to land just north of Melton Constable in the south. At the northern end it covers an area of salt marsh and embankments at the mouth of the River Glaven. Stretching southwards it covers agricultural land and the river valley down past Glandford and the Bayfield Hall estate. The central part of the Conservation Area passes between Letheringsett and Holt and follows the course of the river down to Hunworth, Stody and the surrounding landscape. The Conservation Area then stretches eastwards towards Edgefield and Hempstead, including further agricultural land either side of the river valley and Holt Country Park.

The River Glaven itself flows for 10 miles from its source in the Baconsthorpe area. Three streams converge at Selbrigg Pond to the east of the Conservation Area. It then winds through the Conservation Area, falling 75m from its source³⁴ to a sluice at Cley-next-the-Sea where it passes out into the estuary. The subsurface geology is predominately chalk. The landscape is one of broad, low-lying hills sloping down to the river valley. Arable land and coniferous woods are located on the upper levels of the hills. The villages in the Glaven Valley vary in size but generally are attractive, historic settlements of flint and brick buildings with a flint church and few modern houses. Outside the villages, built heritage of the Conservation Area derives from agricultural use, i.e. farm houses and agricultural buildings; the historic milling industry, i.e. mills, mill ponds and straightened sections of the river; and larger manor houses and their more manicured surrounding estates. Vernacular cottages are also dispersed occasionally through the landscape or at the peripheries of villages.

4.1.1 Natural Environment Designations

The Conservation Area is covered by a series of natural environment designations, including the North Norfolk Coast Area of Outstanding Natural Beauty (ANOB) and five Sites of Special Scientific Interest (SSSIs), including the:

- North Norfolk Coast SSSI;
- Wiveton Downs SSSI;
- Glandford (Hurdle Lane) SSSI;
- Glandford (Letheringsett Road) SSSI; and
- Holt Lowes SSSI.



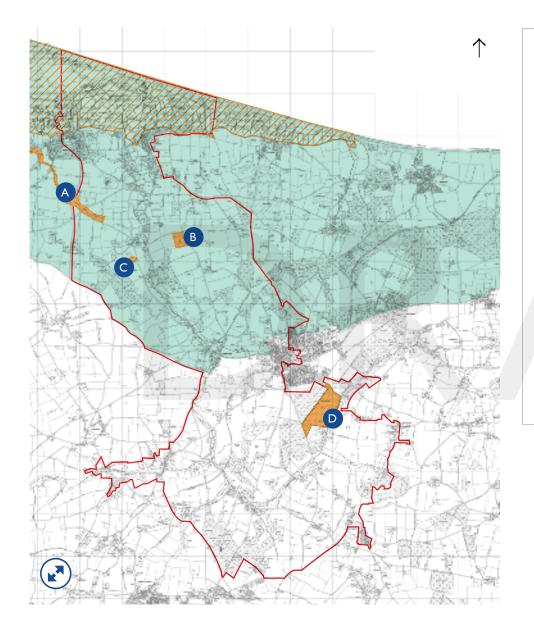












NATURAL ENVIRONMENT DESIGNATIONS PLAN

Norfolk Coast Area of
 Outstanding Natural Beauty

☑ North Norfolk Coast Site of Special Scientific Interest

Site of Special Scientific Interest

A Wiveton Downs

- B Glandford (Hurdle Lane)
- C Glandford (Letheringsett Road)
- D Holt Lowes

Baseplan © North Norfolk District Council. Reproduced by permission of Ordnance Survey © Crown copyright and database right [2009]. All rights reserved. Ordnance Survey Licence number 100018623. This plan is not to scale.

Introduction

2 Summ Specia est 3



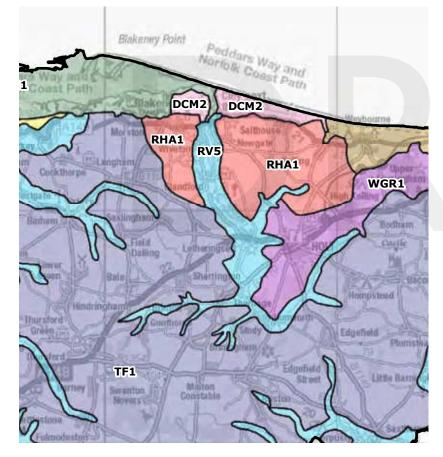
5 Herita Assets 6 Vulnerabilitie Opportunitie 7 Manageme





4.1.2 Landscape Characterisation

The North Norfolk Landscape Character Assessment (2018) sets out the national characterisation of the area: the northernmost area is described as coastal levels around Cley and stretching towards Blakeney with saltmarsh/intertidal flats beyond to the west. South of this as far as Wiveton is coastal settled farmlands whilst the land immediately around the River Glaven throughout the Conservation Area is described as valley meadowlands. East of the river is defined as wooded state sandlands giving way to plateau estate farmlands south of Hunworth. The land west of the river is also plateau estate farmlands except around Stody, which is defined as estate farmlands.³⁵ The specific classification for North Norfolk identifies the northernmost area as drained coastal marshes, the area around the river as river valley and the areas around Wiveton and southern Cley as rolling heath and arable land. South of Holt is wooded glacial ridge, which Holt also sits on. The remainder of the conservation area is defined as tributary farmland. The latter also encompasses the farmland around the rivers Bure and Stiffkey.





RV2: River Bure and tributaries RV3: River Ant and tributaries RV4: River Stiffkey and tributaries RV5: River Glaven and tributaries RV6: Mundesley Beck Rolling Open Farmland ROF1: Holkham to Raynham

- Settled Farmland SF1: Stalham, Ludham and Potter Heigham
- Tributary Farmland TF1: North Norfolk Tributary Farmland
- Rolling Heath and Arable RHA1: Blakeney, Salthouse & Kelling
- Wooded Glacial Ridge WGR1: Wooded Glacial Cromer Ridge

Detail of plan showing the landscape characterisation of North Norfolk from the North Norfolk Landscape Character Assessment (2018)

Introduction

Z Summa Specia



4 Chara

5 Herit

Drained Marshes

CS1: Weybourne to

Low Plains Farmland

Plains Farmland

Mundesley Coastal Shelf

LPE1: North Norfolk Low

Coastal Shelf

Opportunities







The following summaries are taken from the North Norfolk Landscape Character Assessment, which should be consulted for more detail.

Drained Coastal Marshes

Key Characteristics:

- 01 A flat, open low lying landscape dominated by grazing marsh and drained farmland
- 02 Enclosed by natural (sand dune, shingle banks) or man-made (clay) banks which keep the sea out
- 03 A dynamic and changing landscape
- 04 A remote, peaceful landscape, but with some 'honeypots of activity and built development
- 05 Nature conservation interest, notably the freshwater marsh which is a haven for breeding birds
- 06 Evidence of past land use including historic farmsteads and field patterns, salt pans, medieval fisheries and water mills
- 07 Access provided by tracks and footpaths, and occasional roads
- 08 Large skies and long views

River Valleys: River Glaven and tributaries

Key Characteristics:

- 01 Relatively steep valley sides
- 02 A managed landscape with high diversity
- 03 Historic villages
- 04 Bayfield Estate
- 05 Woodland influence

Rolling Heath and Arable

Key Characteristics:

- 01 Distinctive glacial topography
- 02 An open, elevated character affording long views to the coast and inland
- 03 Extensive heathlands and woodland blocks are prominent features
- 04 A strong rural character, with nature conservation interest and tourism land uses
- 05 Concentration of settlement along the coast
- 06 The Kelling Estate
- 07 Frequent disused sand and gravel pits
- 08 Characterful minor roads linking the busier A149 Coast Road and A148 Cromer to Fakenham Road

Tributary Farmland

Key Characteristics:

- 01 Undulating terrain dissected by small river valets with elevated, and occasionally expansive, open plateau areas
- 02 A rural landscape in which arable land use predominates with pasture more common around the edges of villages and in proximity to the river valleys
- 03 Hedgerows and mature hedgerow trees are frequent features within the landscape
- 04 Woodland cover is locally prominent across the area in a variety of forms
- 05 Historic parks and estates are a distinctive feature of the Landscape Type
- 06 Settlement is typically rural villages with dispersed large houses and farmsteads in the wider landscape
- 07 A network of quiet rural lanes linking settlements
- 08 Strong, visual relationship between the valleys that dissect the landscape, the coast around Morston and the Wooded Glacial ridge to the north

Introduction

2 Summ Specia st 3 Histo

4 Character Assessm 5 Herita

Vulnerabilities aOpportunities







Wooded Glacial Ridge

Key Characteristics:

- 01 Dramatic and distinct topography and geomorphology
- 02 Woodland is the dominant cover
- 03 Panoramic views of the coast and inland
- 04 Historic estates are important features
- 05 A range of semi-natural habitats including ancient woodland and remnant heathland
- 06 Holt and Holt Country Park
- 07 Relatively busy road network
- 08 Plotland developments within woodland around High Kelling

In summary, there are some shared characteristics across the different landscape types of the Glaven Valley. At the north end of the Glaven Valley, there is a dynamic landscape that is best known as a superb habitat for breeding birds but which also evidences human uses of the coastal fringe. The character of the rest of conservation area is strongly influenced by its topography, which creates expansive vistas and long views that incorporate woodland and church towers as features. The small, historic settlements and predominantly narrow, quiet lanes that connect them reinforce the rural character of the valley as well as creating a sense of deep time. Historic estates are another uniting feature across the valley as are the big and, at night, dark skies. The Landscape Character Assessment notes that many of the features of these landscape types contribute positively to the Key Qualities of the Natural Beauty of the Norfolk Coast AONB, set out in the AONB Management Plan:

- Strong and distinctive links between land and sea
- Diversity and integrity of landscape, seascape and settlement character
- Exceptionally important, varied and distinctive biodiversity, based on locally distinctive habitats
- Nationally and internationally important geology
- Sense of remoteness, tranquillity and wildness
- Richness of archaeological heritage and historic environment, particularly that relating to the coast and its character.

Introduction

Summar Special I



4 Characte

5 Heritag Assets 6 Vulnerabilities Opportunities





Contents Appendices 🖓 Back

4.2 LANDSCAPE

There are several different landscape types within the Glaven Valley Conservation Area, which are described below.

4.2.1 The River Glaven and Waterways

The valley was formed by a retreating glacial ice sheet c430,000 years ago, creating ridges and meltwater rivers beneath or emerging from the ice front. The sharp turn of the river at Hunworth reflects a time when the ice sheet came to a stand still to form the Cromer Ridge, which runs south-west to north-east along the southern end of the Conservation Area.

In the upper reaches the valley sides are relatively steep and are often wooded, such as within Holt Country Park. There is a feeling of containment to these areas of the river valley. Moving down the river past Hunworth the valley sides broaden out, with a wider river bed with meadows either side. At the lower reaches the valley widens further towards the estuary. Here fields and grazing land is located either side of the river and the amount of woodland decreases.



River bed with wooded valley sides south of Hempstead Mill



Steep slope down to the river valley at Holt Country Park



Hunworth Meadows: meandering river with meadows adjacent in the middle reaches of the river, seen from the former railway bridge north of Hunworth



Lower reaches of the river, where it meets the sluice at Cley-next-the-Sea, with wide meadows either side of the river and a broad river valley



2 Summar Special I est 3 Hist

4 Charact

5 Herit

6 Vulnerabilitie Opportunitie 7 Manageme Plan





Historically several areas of the river have been diverted or straightened for the purposes of milling, as seen on historic OS maps (see pages 21-29). This was particularly prevalent in the upper reaches to Hunworth and from Hunworth to Letheringsett. Some straight stretches remain east of Holt and south of Edgefield Wood. However, several areas have been re-meandered, putting back natural pools and riffles, narrowing the river and reconnecting it with the flood plain.³⁶

There are around nine lakes along the river, some ornamental and some formed as mill ponds. Ornamental lakes include the long, narrow lake at Bayfield Hall, dating from the late eighteenth-early nineteenth century, which diverts the river underneath the lake. A lake at Edgefield Hall was created in the late twentieth century. Mill ponds can been seen at Hempstead Mill (Selbrigg Pond), plus a further pond north-west of this (currently outside of the Conservation Area boundary).



Bayfield Hall with the lake in the middle ground



Selbrigg Pond



2 Summai



4 Characte Assessm 5 Heritag Assets 6 Vulnerabilities Opportunities



8 Further Informati

Contents Appendices Back

As well as its source at Baconsthorpe, there are several tributaries and springs which feed the river in its upper reaches, around Edgefield, Hunworth, Stody, Letheringsett, Thornage and Holt. Spout Hills at Holt has undulating hills where natural springs and rivulets have shaped the landscape. Within woodland at Pond Hills, south of Hempstead and north of Edgefield, the streams have also created this undulating landscape but a greater density of trees forms a very enclosed and intimate feel as the road winds up and down through the wood. Names, such as the above Spout and Pond Hills, are indicative of the water situated there. Other tributaries, such as around Stody, meander through wider valley, with meadows adjacent.



Springs at Spout Hills, west of Holt



Undulating woodland at Pond Hills



Tributary at Stody



2 Summary



4 Characte

5 Herita

6 Vulnerabilities Opportunities







4.2.2 Salt Marshes

The river was tidal as far as Glandford in the medieval period, before embankments were built around the river mouth to create greater areas of grazing land in the eighteenth and nineteenth centuries. These embankments now run along the Blakeney to Cley road, where the sluice is located, and around areas of the marshland along the coast. The salt marsh consists of low level vegetation, tidal creeks, reedbeds and maritime pasture. The physical character of the marshes includes a flat, open plain of grasses and reeds, stretching northwards to broad open skies.



Salt Marshes as seen from the sluice at Cley-next-the-Sea



Embankment to the salt marsh between Blakeney and Cley-next-the-Sea



2 Summar Special I



4 Character

5 Heritag

6 Vulnerabilities Opportunities







4.2.3 Agricultural

Agricultural land on hill tops is typically arable farmland. Fields typically become larger on top of the ridges, with smaller fields of wet pasture closer down towards the river. The impression within the ridge-top fields is of space and broad skies, and expansive views are afforded from many of these fields (see section 4.3: Views for more details). Gently rolling slopes lead down to the more wooded river valley. There appears to be more pastoral farming within the northern part of the Conservation Area, around the Bayfield Hall area. Farm complexes are dispersed sporadically throughout the landscape, with individual farm buildings also dispersed individually at the edges of fields.

Fields are bound by hedges or trees. Many of the boundaries are historic, appearing at least as early as the tithe maps of the early nineteenth century but have potentially existed for hundreds of years before that. Where changes have taken place, this is mainly in the southern reaches of the Conservation Area from the mid-twentieth century onwards, where boundaries have been removed to create larger fields, indicating that historically fields had been smaller.



Expansive fields on a hill top west of Hempstead, with the slope of the land down indicating the river valley Pastoral farm

Pastoral farming north of Glandford, where the landscape flattens near to the coast

Introduction

2 Summa Special



4 Charact

5 Herita

6 Vulnerabilities

7 Management Plan





4.2.4 Woodland and Plantations

There is a patchwork of woodland across the Conservation Area, with less regular, natural areas of woodland along the river valley and more formal plantations on the valley sides and tops of ridges. The latter often conform to the straight edges of plot boundaries, giving a solid edge of trees to fields. The plantations were typically planted for commercial purposes, to lessen soil loss for agriculture in exposed areas and to provide cover for game, in the eighteenth and nineteenth centuries although there are some twentieth century plantations. The woodland along the river valley is generally older.³⁷ Trees also form boundaries to roads, fields and to the watercourses. Woodland is primarily deciduous, though there are some areas with coniferous planting, such as Holt Country Park, Pond Hills and Summer House Hill.



Coniferous trees at Summer House Hill



Coniferous plantation at Holt Country Park



Deciduous wood at Common Hill west of Holt



Deciduous trees lining the Holt to Cley road

Introduction

2 Summary c Special Inte 3 Histori Develo 4 Charac Assess 5 Herita

6 Vulnerabilities Opportunities







4.2.5 Parkland and Gardens

Some formal landscaping is present around the larger estate houses. Bayfield Hall, for example, has the man-made lake, with formal lawns around the house and a formal driveway. None, however, have particularly extensive formal grounds but instead have more localised gardens with plantations on the estate.

Private gardens to smaller houses are typically well-kept cottage or suburban style gardens, with lawns, plants and trees, though typically not very visible from the public highway.



Formal driveway at Bayfield Hall



Driveway and fencing to Hall Farm at Letheringsett, showing limited formal landscaping within the Glaven Valley



2 Summary



4 Characte

5 Heritag

6 Vulnerabilities Opportunities 7 Management Plan



4.2.6 Heathland

There are areas of heathland within the central part of the Conservation Area with two areas being designated as SSSIs: one at Wiveton Downs and one at Holt Country Park.

Wiveton Downs denotes the location of the Blakeney Esker, a ridge of sand and gravel deposited by the retreating glacier which is the best example of an esker in England. Quarrying has taken place here in the past for use of the sand and gravel as building materials. The sandy, acidic soil of the esker encourages the growth of low-lying heathland plants, such as heather, gorse and bracken.³⁸ From the top of the ridge there are wide views across to the coast and south-west over agricultural land. The heathland at Holt is set within the wooded plantation on the slopes of the river valley. This has a similar range of plants as at Wiveton Downs on the slopes, while at the river bed are wetland plants such as Bog Moss and Common Butterwort.³⁹ Wide views are afforded over the heathland from within Holt Country Park.



Heathland at the Blakeney Esker (Wiveton Downs SSSI)

View across Holt Lowes heathland from Holt Country Park



2 Summa

_{est} 3

4 Char

5 Her Ass 6 Vulnerabilitie Opportunitie 7 Managemen Plan





4.3 VIEWS

The Importance of Views

The assessment of views within the setting of heritage assets is an important part of establishing its heritage value. A view may be significant for a number of reasons: it may clearly show a key building or group of buildings, it may show the relationship of one heritage asset to another or to the natural landscape, it may illustrate the unplanned beauty of a villagescape, it may tell the narrative of how a place has evolved over time, or it may show how a view has been deliberately designed. Views can be static or may change as a viewer moves through a place. They may be short or long range, or look across, through, to or from a heritage asset. The Glaven Valley Conservation Area is extensive and there are a variety of different types of views which can be afforded within the area. They can be divided into three categories, long range views typically from hill/ ridge tops, shorter range views from the river valley across fields and along roads, and designed (i.e. manmade) views.

The view photographs included in this Appraisal are a representative selection. There are many views within, into and from the Conservation Area that contribute to its character and the omission of any view imagery here does not diminish the value of these views. It should also be noted that the settlement Conservation Area Appraisals identify key views into and out of those settlements, which means they also relate to the Glaven Valley Conservation Area.

Introduction

Summary c Special Inte



4 Characte

5 Herita

6 Vulnerabil Opportun 7 Manageme Plan





4.3.1 Long Range Views

The wide hills and sharp ridges of the Glaven Valley provide excellent locations for expansive views across the countryside and coast. Views show the mix of large open fields for arable and pastoral farming, woodland and wooded field boundaries, rolling slopes of the valley sides and the wider landscape at the north end of the Conservation Area where the river meets the estuary. The overall greenness of the Conservation Area is a particular characteristic of long-range views, with only glimpses of buildings dotted in the landscape or clustered informally at villages. Churches are often the most prominent features within long-range views, as they are typically situated on higher ground and with tall towers. Along the coast these towers served a navigational purpose. Views from within the Glaven Valley Conservation Area are afforded of the villages within its setting as the viewer travels along roads that enter settlements.



Panoramic view across agricultural land to Blakeney, Wiveton and Cley, with the salt marshes and sea beyond



Summa Special



4 Characte

5 Heritage

Opportunities



Further Informatio







Rooftops glimpsed within the agricultural landscape



Zoomed in view across heathland plants on the ridge of the Blakeney Esker at Wiveton Downs, with views over to the coast



View into the valley and Glandford village from the Wiveton Downs



Wide open views across fields in the north-east part of the Conservation Area, with hedges and woods dotted around the view



View across fields and plantations near Glandford



Churches make important contributions to long distance views as in this view from Wiveton Downs towards Blakeney



2 Summary of Special Interest



4 Characte

5 Heritag

6 Vulnerabilities a Opportunities

7 Management Plan







This view of Wiveton and Blakeney churches nestled in the rolling landscape opens up suddenly at a bend in the road where Hurdle and Wall Lanes meet



The tower of Edgefield Old Church provides a focal point in views down from Hunworth



View from the water meadow towards the vernacular cottages of Thornage





4 Chara

5 Heritage Assets 6 Vulnerabilitie Opportunitie





Contents Appendices 🖓 Back

4.3.2 Shorter Range Views

Shorter range views are afforded across smaller fields, typically closer to the river bed where the landscape is more enclosed. These typically show grass fields, as opposed to crops, hedges, individual trees and woods. The landscape seen in these views often is flat at the valley bed, with undulating hills either side. Most viewers of the landscape will usually experience travelling through the Conservation Area by car. They therefore experience views along roads, channelled by trees and hedges, though often switching between enclosed woodland and more open fields either side. As with long range views, buildings are sporadic, with church towers forming key built features within the landscape



View from Stody church north-east to Vale House, showing a short range view of fields, waterway and sporadically positioned buildings in the landscape



Glandford Church, with river bed in the foreground and gently sloping valley sides



View from the coastal path looking towards Blakeney Quay



The view of Cley mill with Blakeney church tower in the distance with reed beds, bank and vast open sky epitomises the coastal views



A typical view of a curving road with a single building providing a focal point; this example is in Brinton



on 2 s



4 Charac

5 Heritag

Vulnerabilities Opportunities









A typical flint and brick dwelling in the heavily-treed area of Hunworth



Farm buildings provide eyecatchers in the landscape as here with Beck Farm, seen from the footpath north of Stody



The farm buildings of the Old Manor at Thornage viewed from the river valley



Manor Farm seen across a golden field with mature trees and hedgerows punctuating the landscape under a large sky



The church tower and a barn seen across the field in Sharrington



The approach to villages often provides attractive shorter range views of the buildings of the village in context within the landscape as here in Stody



n 2 Sun



4 Characte

5 Heritag

Vulnerabilities aOpportunities



Further Informati





The varied vernacular cottages of Thornage contrast with the open meadow around the river



Churches are important landmarks and the richness of the built landscape is especially evident when multiple churches are in view as seen here with Cley and Wiveton churches viewed from the public footpath (zoomed in)



Wiveton church seen with the scheduled bridge and two or the village's larger houses



Edgefield church from a public footpath



2 Summary of Special Interest



4 Characte Assessme 5 Herit

6 Vulnerabilities





Contents Appendices Back

4.3.3 Designed Views

There are very few designed views as such within the Conservation Area, though a few are of note. The positioning of Bayfield Hall partway up a slope means grand glimpses of it are afforded as one passes along the Letheringsett to Cley road, and within the Hall's grounds itself the Hall is a focal point when travelling northwards up the driveway. On the Bayfield Estate, to the west of the Hall, a summer house was built in the eighteenth century on what became known as Summer House Hill. This folly is located on top of a hill, with views towards Wiveton and Cley channelled through a gap in the trees. Other larger houses have more localised views within their grounds, such as down formal driveways.



View down the driveway of Stody Lodge



View of Wiveton, Cley and the sea beyond from Summer House Hill channelled through a gap in the trees



Summer House on Summer House Hill



2 Summary of Special Inter 3 Historic Develop 4 Character Assessm 5 Herita

6 Vulnerabilities a Opportunities







4.4 ROADS, TRACKS, PATHWAYS AND BOUNDARIES

Roads typically cross the landscape connecting the villages. They are often gently meandering, though there are some markedly straight sections within Edgefield Wood (Holt to Edgefield and Holt to Hunworth), and some straighter sections within the northern part of the Conservation Area (e.g. Wall's Lane). Roads also follow watercourses, such as at Hunworth Meadows north of Hunworth or between Glandford and Cley.

Surfaces are tarmac, with minimal white lines and no formal edge or kerb. Instead edges are informally demarcated with grass verges. Signage is a mixture of modern road signs, though these are limited, and traditional style finger-post signs, either in metal or timber, with black wording on a white background. Dark blue painted timber signs for the Bayfield estate are located around the area of the hall. There is little by way of other street furniture. Boundaries are usually well-established hedges, interspersed with trees, or woodland forming the edges of roads and fields. Walls are less common but where they do exist they are in traditional red brick and flint. A more modest example includes the boundary of The Mount and the former Edgefield Church, while the most prominent example is along the edge of the Bayfield Hall site where a flint and brick wall (rebuilt in place) lines most of the eastern side of the road from Letheringsett to Glandford. Very few examples of metal estate fencing or timber fencing are visible from the public highway within the Conservation Area.

Farm tracks and footpaths also cross the landscape. These are informal gravel and/or dirt surfaced, often also bounded by hedges or trees.



Example of estate fencing at Hall Farm, Letheringsett



Traditional finger-post signage, with a modern sign behind

Introduction

2 Summary Special In



4 Charact

5 Heritag

Vulnerabilities
 Opportunities









Timber fencing near Edgefield



Farm track near Holt



Flint and brick wall to The Mount near Edgefield



Footpath through Holt Country Park



Wall bounding the Bayfield Hall site



2 Summary of Special Interest



4 Charac

5 Herita

6 Vulnerabilities Opportunities







4.5 SETTLEMENTS

There are 14 other Conservation Areas which sit adjacent to or within the Glaven Valley Conservation Area.

Most of the villages are small settlements comprising a central core or strand of residential development orientated around a medieval church or landmark, a market square or a high street. A large house or hall often lies in close proximity to the centre. On the periphery of villages are often farm complexes. Larger villages, such as Blakeney or Cley, have some shops and public houses or restaurants. Holt, however, is a town and the largest settlement adjacent to the Glaven Valley Conservation Area. It has a dense core of development centred upon a market place and High Street. St Andrew's Church lies to the east. Farms and industrial sites sit on the peripheries. Buildings are typically modest in scale, with a small handful of large buildings in each village, such as the church, village hall, manor house or large barns/ granaries. They are built principally of flint with red brick, though some gault brick and render is used, with a small amount of limestone on higher status buildings. Red and black (Dutch glazed) pantiles are common, with some use of slate. Timber windows and doors are traditional, though uPVC replacements are used on some occasions across all the Conservation Areas. Flint and brick boundary walls are a distinctive feature in almost all the Conservation Areas.

All the Conservation Areas, with the exception of Holt, have a very rural feel, with trees, hedgerows and fields forming the setting, as well as being within the villages themselves. The River Glaven is also a major influence on the villages. It runs directly through some of them, such as Hunworth, Letheringsett and Glandford, and defines their topography, with most villages set within valleys. Mills or former mills set on the river are located in Hunworth, Letheringsett and Glandford. The nature of the sloping valley sides means that the settlements are generally hidden from view until very close by, though church towers are more visible in the landscape as landmarks, particularly in the north end of the Conservation Area where Blakeney, Cley-nextthe-Sea and Wiveton church towers are all prominent in long-range views.

On the following pages is a summary of each of the Conservation Areas which fall within the boundary of the Glaven Valley Conservation Area. For more detailed information, see the individual Conservation Area Appraisal for each village.

Introduction

Summary Special In



4 Chara

5 Heritag

6 Vulnerabilitie Opportunitie







Blakeney

Blakeney is set at the northern end of the Glaven Valley Conservation Area, adjacent to the salt marshes. Blakeney has early origins but flourished from the thirteenth century as an international trading port. Exports in the medieval period largely consisted of agricultural items, such as barley, malt and grain, which were grown in the landscape of the Glaven Valley to the south. It became the key port in the Blakeney Haven after the decline of the ports of Cley-next-the-Sea and Wiveton in the early nineteenth century but from the end of that century maritime trade ceased and tourism has now replaced it as the key industry.



The Quay at Blakeney



Westgate Street at Blakeney

Wiveton

Wiveton is located adjacent to the northern end of the Glaven Valley Conservation Area. Wiveton may have had pre-historic origins but it was a large town by the eleventh century and flourished as one of the Blakeney Haven trading ports. Its location and layout were determined by its relationship to the River Glaven. Enclosure of the salt marsh in the early seventeenth century cut Wiveton off from the sea and resulted in its sharp decline. Largely rebuilt since then, Wiveton became a scattered village reliant on agriculture. Today it benefits from tourism on the North Norfolk coast.



Typical vernacular dwellings along Blakeney Road flanking a view of the church



Residential and agricultural buildings on The Street in Wiveton

Introduction

Summar Special I



4 Cha

5 Herita

Vulnerabilities ar Opportunities 7 Management Plan





Cley-next-the-Sea

Cley-next-the-Sea is located at the northern end of the Glaven Valley. Cley has early origins but flourished as an international trading port from the thirteenth century. A fire in 1612 resulted in much of the town being rebuilt further north and it continued as a port into the nineteenth century. Its location and its C-shaped layout were determined by its relationship to the channel of the River Glaven, on whose eastern bank was formerly the busy port. However, with the silting up of the river estuary, water and boats are noticeably absent from Cley apart from the small, largely concealed area of The Quay to the north-west. Tourism has now replaced maritime trading as the key industry.



Cley Windmill



The High Street at Cley

Glandford

Glandford is a model village dating from the 1890s built by Sir Alfred Jodrell of Bayfield Hall, which included several flint and brick cottages employing Dutch gables details. A new church was also built based on the medieval predecessor and it is a fine example of Victorian Gothic architecture with an unusual example of bells in the tower that play different hymns on the strike of noon, three, six and nine.⁴⁰ The village also has two large farm complexes; some of these buildings have been converted for workshop of commercial use. Glandford Mill in the village is one of the few mill buildings that survive on the River Glaven, though now converted to residential use. The river passes through the eastern part of the village.



Estate cottages in Glandford featuring Dutch gables



Glandford Church

Introduction

Surr Spe st 3 Hist Dev 4 Character Assessme 5 Herita

Vulnerabilities
 Opportunities



Further Informatio



Letheringsett (which includes Little Thornage)

The village is first referenced in the Domesday book, with the church dating from the thirteenth century. The river also runs through Letheringsett, where the large Mill, Brewery and Maltings by the river dominate. Letheringsett Hall, dating from the late eighteenth/ early nineteenth century, is another important building in the village, with the rest of the residential buildings consisting of cottages and small polite Georgian houses. Farm buildings are also on the periphery of the village, some converted to residential use.

Little Thornage is a hamlet to the south of Letheringsett. It consists of small vernacular cottages and barn conversions. The small triangular green in the centre of the hamlet has an unusual wedge-shaped house constructed to fit the plot. The river passes to the east of Little Thornage, with a ford where Riverside Road turns westwards.



View of the brewery at Letheringsett



Little Thornage



2 Sumr



4 Charact

5 Heritag

6 Vulnerabilities Opportunities



Further Informatic





By the Domesday survey of 1086 Holt already had a market so was established as a local centre. There was a fire in 1708 which destroyed much of the town so that most building work dates from after this time. The town has a busy group of central streets, with shops, often with historic shop fronts, and restaurants. The Conservation Area centres on this, with St. Andrew's Church to the east. The town had five mills at the time of the Domesday survey, though some of these were outlying, such as Hempstead Mill. The town itself had a good water supply from springs at Spout Hill to the west.



Market Place in Holt



Café and shops in the centre of Holt

Brinton

The buildings in Brinton are dispersed along several roads which snake out from the central triangular village green. There may have been an Anglo-Saxon church here but the current church is fourteenth century, with nineteenth century restoration. Although an ancient settlement, the centre of Brinton is remarkable for its predominance of polite Georgian or Georgian fronted houses. Brinton Hall, the large manor house at the centre of the village, was partially rebuilt in 1822. Further from the village centre, buildings are more typical of the Norfolk vernacular. The tributary to the River Glaven passes through the northern reaches of the village from west to east.



Georgian cottages at the centre of Brinton



Farm buildings on the edge of Brinton

Introduction

2 Summa Special st 3 Hi

4 Character

5 Heritage Assets Vulnerabilities and
Opportunities







Thornage

Thornage is principally a linear settlement with houses and the church along Holt Road, with a spur of building along Letheringsett Road branching northwards. The church has origins in the eleventh century. Thornage Hall is located on the outskirts of the village, which is a former grange of the Bishops of Norwich, constructed 1482.⁴¹ Houses in the village are a mix of historic and modern cottages and small houses. The road meanders down the hill to the south-west to a tributary of the river which passes west-east under the road. The large area of meadow west of the village is an important contributor to the character of the village whilst also facilitating long distance views between different parts of the village. A notable feature of the village historically was its iron foundry and iron windows are still found in some historic buildings.



The Street in Thornage



View up to Thornage Hall



2 Summary Special Int



4 Charact

5 Heritag

6 Vulnerabilitie Opportunitie 7 Manageme Plan





Hunworth

Hunworth has two centres to the village: to the northwest is the Anglo-Saxon/medieval church and Hunworth Hall as well as Hunworth Mill whilst to the south-east there is a large village green around which are small cottages and the village public house. Further east of the village, within the Hunworth Conservation Area, are the remains of a Norman castle, prominently situated on a ridge at the bend of the river, overlooking the village. This ringwork is one of only five examples in Norfolk.⁴² The two centres are linked by King's Street which has some of the twentieth century dwellings in the village. The river passes directly to the east of the village.



The green at Hunworth



Converted agricultural buildings in Hunworth

Edgefield

Edgefield was and is an agricultural village with several farmsteads, which are dispersed around the peripheries of the village. The main focus of the village today is to the east around the green (the part of the village which is now designated as a Conservation Area), with a cluster of houses to the north-west and farms to the north and south. The medieval church is located to the west next to the Mount and Mount Farm. This was dismantled in 1883-84 and a new church built with the materials nearer to the village, though also somewhat outside the centre, to the south-west. A tributary to the river issues from near Mount Farm.



Village sign, pond and green at Edgefield



Buildings around the edge of the green at Edgefield

Introduction

Summar Special rest 3 [

4 Charac Assess 5 Heritage Assets Vulnerabilities a Opportunities







Hempstead

The older part of Hempstead is linear, along The Street, with typical vernacular cottages in red brick and flint. Farms are located on the peripheries and with modern houses mainly on Chapel Lane leading westwards. A tributary of the river issues from Hempstead, leading east through the Hempstead Hall site. The part thatched church is fourteenth century in origin. The parish's mill stood outside of the village to the east on the main river but is now lost.



Northern end of Hempstead



Main road through Hempstead looking south

Stody

Stody is characterised by its dispersed historic farmsteads along the north and south slopes of a river valley. The Grade I listed Church of St Mary is a prominent building within the landscape with a distinctive round tower of Anglo-Saxon origin. Stody Hall, a large flint and brick house, is located across the road from the church and together they form an attractive view from the south. Other dwellings are also mostly flint and brick.



Stody Hall, former farm buildings and Stody church



Cottages along Hunworth Road, Stody

Introduction

Sumr Speci





5 Heritage Assets Vulnerabilities aOpportunities







Sharrington

Sharrington is a dispersed village with dwellings only on one side of each street and fields at the heart of the village. There is a strong sense of the interconnectedness of the village and the landscape that flows around and through it, which reflects the importance of agriculture in Sharrington's history. The village's relatively high topography and its very tall church tower make it prominent in long distance views.





View along Bale Road from the east showing the cottages on the south side of the road



View of Sharrington Hall and Daubeney Farm barn across the open field near The Old Rectory

Introduction

Summary Special Ir



4 Characte

5 Herita

6 Vulnerabilities Opportunities





4.6 BUILDINGS4.6.1 Materiality

There is a common palette of building materials across the Conservation Area, particularly for historic buildings. The local building material of flint is common, used as cobbles and knapped flint. Most is uncovered, with very few examples where this has been painted over. Soft red brick is also very common, used either on its own or in conjunction with flint. These materials are sometimes used to form patterns within walls. A very few buildings are rendered and painted. Stone is only used on the highest status buildings, such as churches and halls. Lime mortar is typical for historic buildings, though cement repointing has taken place to some buildings. Red clay pantiles are usually used for roofs, though there are a few examples of black glazed (Dutch) pantiles. The historic buildings doors and windows are typically painted timber, though there are a few examples of uPVC.

Modern buildings usually are of red brick, flint and red clay pantiles. However, there are some examples of modern materials, some which are sensitive examples, such as rolled zinc roofing, timber cladding, and others which are out of character with the Conservation Area, such as uPVC windows and doors.

Modern agricultural barns are typically constructed of breeze block, with corrugated metal sheeting to walls and roofs.



Stone used at the former Edgefield Church



Zinc roof together with more traditional brick and flint to an extension to a barn



Timber cladding and glazing to a modern house near Holt



Knapped flint flushwork





est 3 Hi

4 Charact


5 Herita

Opportunities a

7 Management Plan







Red brick patterned with darker brickwork



Cobbled flint and red brick patterning, with cement mortar

∠ Special Interest



Red clay pantiles




Flint cobbles

3 Historic Development





Red brick with lime mortar



Red brick to a barn with ventilation detail







4.6.2 Building Types

Mills

While there were once 16 mills along the River Glaven, there are now only five watermills buildings remaining: Hempstead Mill (sometimes known as Holt Mill), Glandford Mill, Thornage Mill (now Mill Farm), Letheringsett Mill and Hunworth Mill.

Hempstead (Holt) Mill, built in 1830 and now vacant, is a three storey building with flint walls and red brick dressings, with red brick chimneys and a red pantile roof. It has modern windows and the mill wheel has been lost but some of the machinery and the pulley wheel on the exterior, which ran the mill via a traction engine when water power was insufficient, still survive.⁴³ Two of the mill ponds which drove the wheel still survive: Selbrigg Pond and the mill pond directly behind the mill building. Thornage Mill also is a characteristically tall three storey mill building, which has been converted to residential use. It is of red brick and red pantiles. A mill on this site was recorded in the Domesday survey but the current building dates from the late-eighteenth/ early-nineteenth century. The mill machinery and stones have been incorporated into the living area of the house. Its mill pond, seen on historic OS maps, is no longer present.

Of the other existing mills on the river, Letheringsett is the only one still in use as a mill today. It is another characteristically tall red brick mill building, constructed in 1802. Glandford Mill and Hunworth Mill have both been converted to residential use. They largely retain their mill aesthetic, though large inserted windows at Glandford Mill are somewhat at odds with the original industrial appearance. Hempstead Mill (the mill for Hempstead parish, which is different from the Hempstead/Holt mill above) no longer exists but was located east of the village on the river.⁴⁴

Summary of
 Special Interest



4 Char

5 Herita

6 Vulnerabiliti Opportuniti







Watermills: Glaven Valley



Farmhouses and Agricultural Buildings

Farm complexes are dotted throughout the landscape, generally with a farmhouse and barns, stables and other outbuildings surrounding it. There are a few other examples of outlying agricultural buildings within fields, set away from the main farm complex. Farmhouses follow the typical vernacular style and materials of other buildings within the Conservation Area, namely flint, red brick and red clay pantiles, in a two storey building. Farms vary in status, with ones associated with manor houses having larger, grander buildings and more minor farms having buildings of smaller scale.

All farms have a barn, usually a threshing barn with a larger door (or doors) on one side to accommodate full carts of wheat and a smaller one on the other side through which the empty cart left. Several of these barns are very large, such as the one at Hempstead Hall, and, with their expansive roofs, they are key features within the landscape. Other farm buildings are smaller in scale than the barns but use the same materials of red brick, flint and red clay pantiles. Farm buildings are often surrounded by walls with the buildings within arranged in a group around yards.

Many farms are still in use today, though others, such as Swan Lodge, have been converted to residential use or holiday accommodation.



Large threshing barn at Hempstead Hall



Farmhouse at Green Farm near Hempstead



Converted farm buildings at Swan Lodge



Converted threshing barn near Edgefield Old Rectory



Hay barn near Hempstead Hall



Barns at Kendles Farm in Stody



2 Summar

of terest 3 4 Character Assessme 5 Heritage

6 Vulnerabilities ar Opportunities

7 Management Plan



Individual Houses

Large Houses

There is a variety in scale of residential buildings in the Conservation Area. There are several large manor houses, including Wiveton Hall, Bayfield Hall, Hempstead Hall, Edgefield Hall and Holt Hall. Wiveton, Hempstead and Edgefield all have seventeenth century origins and retain much of their original appearance, with gabled bays or porches and typical red brick and flint used with a few more polite details, such as pediments to doors and Dutch gables. Bayfield Hall, though also seventeenth century, was extensively remodelled in the eighteenth and nineteenth centuries with a symmetrical Georgian design, uncharacteristic of the area. Holt Hall is later, built in the mid-nineteenth century in an Elizabethan style.

Stody Lodge is an<u>other</u> exception, built in the 1930s to replace an 1895 house which burned down.⁴⁵ It is designed in the Palladian style with stucco walls, which is uncommon within the Conservation Area.



Hempstead Hall



Bayfield Hall



Wiveton Hall ("File:Wiveton Hall 30 August 2014 (1).JPG" by stavros1 is licensed under CC BY 3.0)



Stody Lodge



2 Summary Special In f Зн rest Зр 4 Charact Assessn 5 Heritag

6 Vulnerabilities a Opportunities 7 Management Plan

Further Informatior

Medium Sized Houses

Medium sized houses tend to be two storey, using typical red brick and flint. They are grander than the average house, sometimes with gabled porches or patterned brickwork. Often the older houses from the seventeenth century have been modernised in the eighteenth or nineteenth centuries with larger sash windows.

The Old White Horse is another exception, being a large residential building, converted from a former public house. This is an unusual example of a public house set outside of a village centre in the area. It was built in the late nineteenth century with Neo-Tudor details.



The Mount near Edgefield



Bayfield Brecks



Old Hall Cottage on the northern outskirts of Edgefield



The Old White Horse to the south-east of Edgefield



The Pightle on the western outskirts of Edgefield



2 Summar Special I



4 Charac

5 Heritag

6 Vulnerabilities Opportunities





Cottages and Smaller Houses

Smaller properties also display the same materiality, though with more vernacular designs. They display fewer details, though are not totally without ornamentation. A dentilled cornice and brick and flint patterning can be seen on a cottage outside Edgefield for example. There are even some with Gothic pointed windows north of Letheringsett. Generally though, windows are casements rather than sashes.





Smaller houses within the countryside near Holt



Cottages to the north of Letheringsett



Cottages on the northern outskirts of Edgefield



Cottage in Stody



2 Summary of Special Intere



4 Character Assessme 5 Heritage

Vulnerabilities ar
 Opportunities

7 Management Plan





Thatched Cottages

These five cottages on Holt Road were built some time between 1906 and 1950 on land previously used for allotments. They are particularly unusual in the Conservation Area, as a designed set of estate cottages for the Stody estate using thatched roofs, an uncommon material in the Conservation Area.⁴⁶ They are each in red brick, with a full ground floor and a second floor set within the roof. Their original doors and windows have been replaced with uPVC doors and casement windows. Each has its own front garden set beside the road, delineated by coniferous hedges.

Two further cottages were added at the same time as gate lodges to the south entrance to the former site of Stody Lodge.



Thatched cottages to the south of Hunworth

Thatched cottages to the south of Hunworth



2 Summ



4 Character

5 Heritage

6 Vulnerabilities







Modern

There is a wide variety of modern houses within the Conservation Area. These are typically on the periphery of villages. There is also a mix of single houses, modern extensions to historic houses or housing



Modern side extension to an historic cottage in Stody



Modern houses on Saxlingham Road in Blakeney

estates. Some are good quality, using vernacular materials, detailing and style, such as dormers and casement windows. Others are basic in design using materials not typical of the area, such as buff coloured brick, and lacking character.



Late-twentieth century housing development on the northern outskirts of Holt



Late-twentieth century housing development on the northern outskirts of Holt



Mid-twentieth century semi-detached houses south of Cley



Modern bungalows on the western edge of Holt



tion 2 S

nmary of cial Interest

3 Hist Dev 4 Charact Assessn Heritage
 Assets

Vulnerabilities a Opportunities

7 Managemen Plan



Churches

Each village has a fine flint church. Most are medieval but those in Glandford and Edgefield were rebuilt in the late nineteenth and early twentieth centuries respectively. Whilst the churches are impressive buildings, it is their towers that arguably make the most important contribution to the Glaven Valley Conservation Area. These are highly visible in the landscape and sometimes it is possible to see three or four in one view. Near the coast, there is a particularly notable interplay of Blakeney, Cley and Wiveton churches in views.

In addition, there are two ruined churches that lie outside village centres: the former Edgefield Church, and the ruins of St. Margaret's church at Bayfield Hall. St. Peter and Paul at Edgefield dates from the twelfth to fourteenth century but was abandoned when a new church was constructed nearer to the village in 1884. Now the octagonal tower and a few short sections of wall remain. St. Margaret's has origins in eleventh century, with fourteenth century work. It once served the lost village of Bayfield. Flint walls and a bellcote remain now. The church has been in ruins since the eighteenth century. Both churches are flint, with stone dressings and feature Gothic detailing.



Former Edgefield Church



2 Summary Special In:



4 Characte

5 Heritag

6 Vulnerabilitie Opportunitie



FurtherInformatic

4.7 SETTING

Definition of Setting

The setting of a conservation area provides its physical context, reflecting the landscape character around it. Setting is made up of several elements beyond just topographical or natural parameters; it is also made up of sounds, smells, environmental atmosphere and the way people move around it and experience. It can contribute both positively and negatively to the significance of a site and can provide evidence of the historic context of a place. Views also form part of the contribution to the setting of conservation areas. They may include views from, to, within or across an area, taking into consideration the area's surroundings, local topography, natural and built features, and relationships between buildings and spaces. In the Glaven Valley this also includes the settlements that are adjacent to it (designated as Conservation Areas themselves). The Glaven Valley in turn also forms the setting of the settlements.

4.7.1 Overview

The Glaven Valley Conservation Area is set within the North Norfolk district, which is predominantly rural with small, historic, vernacular villages punctuating the landscape as well as larger settlements, such as Sheringham, Wells and Cromer. Much of the coastline is undeveloped and its natural beauty as well as its wildlife attracts tourists. Whilst there are similarities with the Glaven Valley, there has been more change and modern development than in the Glaven Valley.

Immediately around the Glaven Valley are other small villages. Baconsthorpe borders the Glaven Valley Conservation Area to the east and is a historic village. Other historic village conservation areas close to the Glaven Valley Conservation Area are Morston and Salthouse along the Coast Road, Kelling, Langham, Saxlingham, Field Dalling, Bale, Gunthorpe and Matlaske. The core of the railway town of Melton Constable to the south of the valley is also a conservation area. In addition there are two larger conservation areas covering the Melton Constable Park estate to the south-west and the Mannington and Wollerton conservation area covering the two estates to the south-east. The density of conservation areas in this part of the district reflects the number of areas of historic and architectural interest. However, there are also other villages close to the Glaven Valley Conservation Area that are not designated, such as Briningham, Bodham and Briston, where there has been more change and there is a less cohesive historic environment surviving. Nonetheless, the immediate setting of the Glaven Valley Conservation Area is broadly sympathetic to the Conservation Area.



Introductio

Summary Special Int



4 Characte

5 Heritag

Vulnerabilities





Section 5

Heritage Assets

This section provides details of those buildings or structures that are nationally designated, as well as information regarding buildings adopted on the Local List. It also gives details of archaeological potential within the conservation area.

Appendices <a>Back 1 п) Contents

Contents

5.1 Introduction

98

- 5.2 Listed Buildings
- 5.3 Locally Listed Buildings
- 5.4 Scheduled Monument
- 5.5 Heritage Assets Plar
- 5.5 Archaeology Summary



2 Summar Special est 3



5 He

6 Vulnerabili Opportuni







5 Heritage Assets

5.1 INTRODUCTION

The Glaven Valley Conservation Area, a heritage asset in its own right, contains numerous individual heritage assets, including both designated and non-designated buildings. (For a definition of heritage asset, see page 12.)

This section of the Conservation Area Appraisal outlines the heritage assets within the Conservation Area and is accompanied by a detailed Audit of Heritage Assets in Appendix B. This identifies the individual designated and non-designated heritage assets and their special interest.

The audit has been carried out by means of visual examination from public thoroughfares. The principal intention is to identify these heritage assets, not to provide a fully comprehensive and detailed assessment of each individual building. It should not be assumed that the omission of any information is intended as an indication that a feature or building is not significant. A detailed assessment of significance specific to a building or site within the Conservation Area should be carried out prior to proposing any change. Also included in this section are details of known archaeological finds in the Conservation Area. The potential presence of archaeology will be a factor in determining the appropriateness of development, as it is a heritage feature which warrants protection.

5.2 LISTED BUILDINGS

Listed Buildings are designated under the *Planning* (*Listed Buildings and Conservation Areas*) *Act* 1990 for their special architectural or historic interest. Listing gives them protection as alterations, additions or demolitions are controlled by listed building consent, which is required by local planning authorities when change is proposed. Listing ranges from Grade I (the highest level of protection) through to II* and II.

The Conservation Area (excluding the settlement conservation areas) includes 30 listed buildings of Grades I, II* and II. The types of building within the area are varied: there are a large number of barns and farmhouses; country houses; religious buildings and ruins; cottages and other residential housing; a rectory; a castle; a dovecot; and water mills. These buildings date from the eleventh century to the twentieth century, with many displaying recent alterations and extensions from subsequent centuries. Many of the earlier buildings are largely built in flint, such as the Church of St. Margaret. The majority of the buildings from the seventeenth century onwards are built using brick and flint, such as the Water Mill and Mill House. Pantiles remain a prominent feature throughout the buildings. The buildings also vary from single to three storeys. The listed buildings in the settlement conservation areas are described in more detail in the respective settlement conservation area appraisal.

Outbuildings associated with Listed Buildings are likely to be within their 'curtilage'. That is, a building or structure which is associated with a Listed Building and has been since before July 1948. This could be, for example, a wall attached to a Listed Building or a barn within a farmyard where the farmhouse is listed. In case of curtilage listing, the curtilage listed structure has the same level of protection as the main Listed Building and will be subject to the same Listed Building Consent procedures.

The location of listed buildings is shown on pages 83-85 and all listed buildings, including those in the settlement conservation areas, are listed in detail in Appendix B.

Introduction

Summary Special In st 3^{F}

4 Characte

5 Heritage Assets 6 Vulnerabil Opportun s and 7





5.3 LOCALLY LISTED BUILDINGS

A Locally Listed Building is one that has been identified as having a degree of significance meriting consideration in planning applications, but which are not formally designated.⁴⁷ The maintenance of a Local List allows a community and local planning authority to identify heritage assets that are valued as distinctive elements of the local historic environment and provide clarity on what makes them significant. This in turn helps to ensure that planning authorities can adequately manage their conservation.

Historic England gives advice regarding the assessment criteria for locally listed buildings in Historic England Advice Note 7: Local Heritage Listing: Identifying and Conserving Local Heritage (2021). The document advises that locally listed buildings should be positive contributors to the overall character of the local area and that their historic form and value should not have been eroded. Locally listed buildings usually have qualities such as being a landmark building, being designed by a named architect, being associated with an historic event or being associated with a designed landscape. NNDC also have their own adopted criteria for locally listed buildings, which include, age, rarity, landmark quality, group value, archaeological interest and social value.

Buildings within Glaven Valley have been examined against these criteria and those which are proposed in this Appraisal for inclusion on the Local List are identified in the Audit of Heritage Assets in Appendix B together with those already identified as locally listed in the settlement conservation area appraisals.

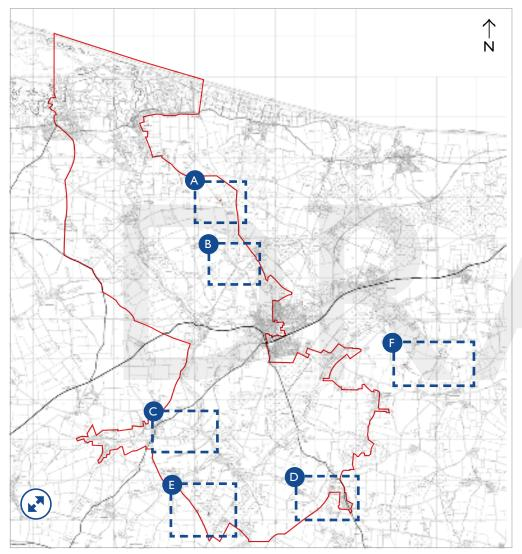
Given the size of the Glaven Valley it has not been possible to view every building within the area. If there are any further nominations for locally listed buildings, please let us know via the email address provided on NNDC's website: caaconsultation@north-norfolk.gov.uk

2 Summary c Special Inte 3 Histo Deve 4 Charact

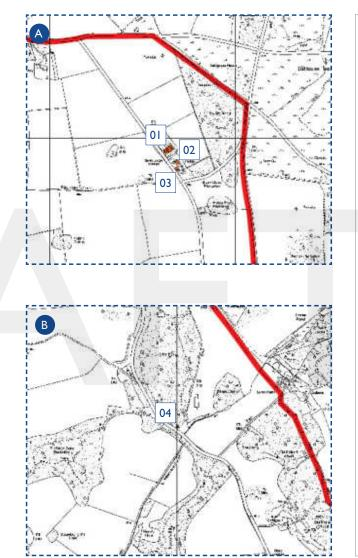
5 Heritag

6 Vulnerabilit Opportunit 7 Managem Plan





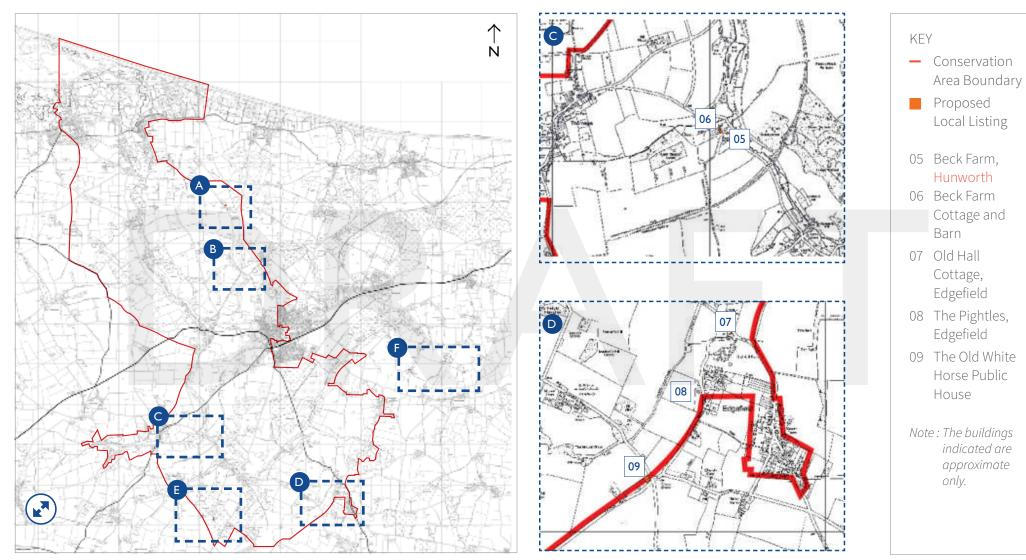
Proposed Locally Listed Buildings Plan © North Norfolk District Council. Reproduced by permission of Ordnance Survey © Crown copyright and database right [2009]. All rights reserved. Ordnance Survey Licence number 100018623. This plan is not to scale.





Heritage Assets





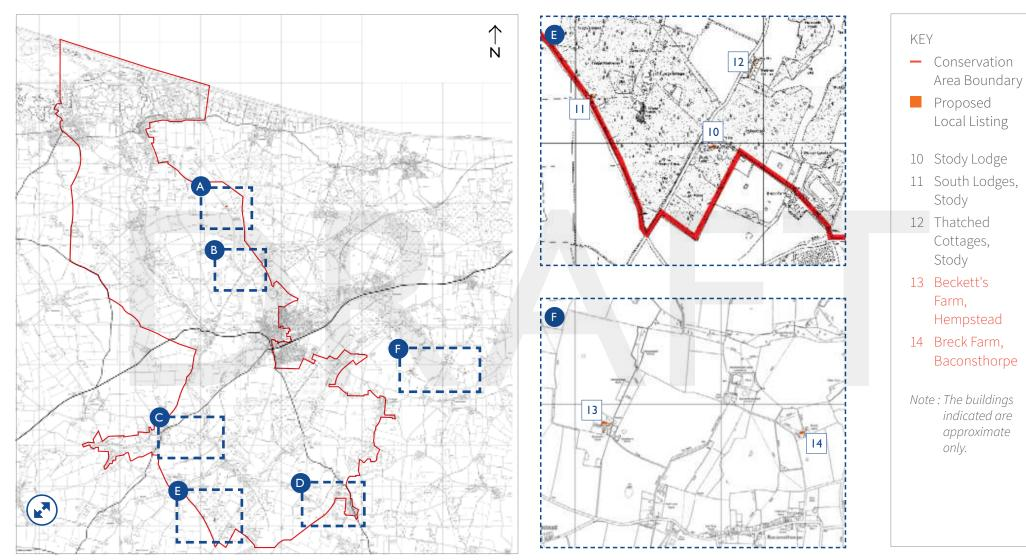
Proposed Locally Listed Buildings Plan © North Norfolk District Council. Reproduced by permission of Ordnance Survey © Crown copyright and database right [2009]. All rights reserved. Ordnance Survey Licence number 100018623. This plan is not to scale.

Introductior

Summar Special II st 3 [

4 Character Assessme Heritage Assets 6 Vulnerabilities Opportunities 7 Managemen Plan





Proposed Locally Listed Buildings Plan © North Norfolk District Council. Reproduced by permission of Ordnance Survey © Crown copyright and database right [2009]. All rights reserved. Ordnance Survey Licence number 100018623. This plan is not to scale.

Summary of

st 3 l

4 Cha

5 Heritage Assets

6 Vulr

ties and – ties **7** Management Plan





5.4 SCHEDULED MONUMENT

Scheduled monuments are sites or structures designated under the *Ancient Monuments and Archaeological Areas Act* of 1979 as having archaeological interest. Scheduling gives sites or structures protection as alterations, additions or demolitions are controlled by scheduled monument consent, which is required by Historic England when change is proposed.

There are two groups of scheduled monuments in the Conservation Area. There are four designations covering five bowl barrows near Salthouse Heath which date from the Late Neolithic to the Late Bronze Age (with further designations just outside the Conservation Area boundary. The second group of sites is covered by a single designation at Edgefield Heath and protects evidence of prehistoric habitation sites. These are illustrated on the plan on the following page. There is also five single scheduled monuments in the Glaven Valley Conservation Area. At the north end of the Conservation Area there are the ruined foundations. of a medieval chapel on the marshes north of Cley, which are the remains of Blakeney Chapel. In Blakeney itself, close to the Quay, is a medieval undercroft, known as the Guildhall. It is a fifteenth century brickvaulted undercroft that was part of a merchant's house and is now in the care of English Heritage. Crossing the river at Wiveton is Wiveton bridge, a stone a brick bridge from c.1500 that may incorporate the site of a chapel north of the village of Baconsthorpe are the ruins of the Baconsthorpe Castle moasted site, fortified house, gatehouse, courtyards and formal gardens. In the south of the Conservation Area is the medieval ringwork of a fortification on the bend of the river in Hunworth.

Introduction

Summary Special Ir st 3 De

4 Chara

5 Heritag Assets 6 Vulnerabilitie Opportunitie 7 Managemen Plan

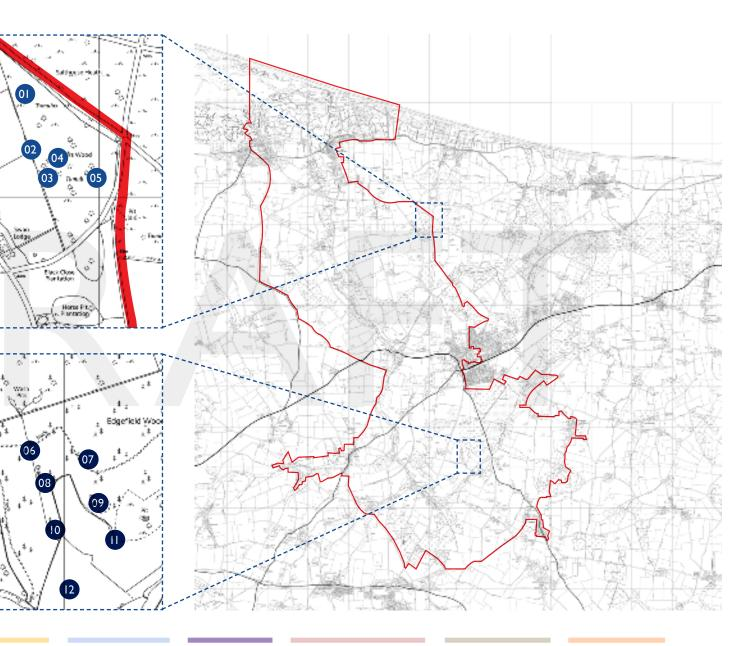


Salthouse Heath Scheduled Monuments:

- 01 Bowl barrow in Taylors Wood, 400m north of Swan Lodge: part of a barrow cemetery on and around Salthouse Heath
- 02 Bowl barrow in Taylors Wood, 270m north east of Swan Lodge: part of a barrow cemetery on and around Salthouse Heath
- 03 Bowl barrow in Taylors Wood, 260m north east of Swan Lodge: part of a barrow cemetery on and around Salthouse Heath
- 04 Bowl barrow in Taylors Wood, 260m north east of Swan Lodge: part of a barrow cemetery on and around Salthouse Heath
- 05 Bowl barrow in Taylors Wood, 350m north east of Swan Lodge: part of a barrow cemetery on and around Salthouse Heath

Edgefield Woods Scheduled Monuments:

- 06 Habitation site on Edgefield Heath
- 07 Habitation site on Edgefield Heath
- 08 Habitation site on Edgefield Heath
- 09 Habitation site on Edgefield Heath
- 10 Habitation site on Edgefield Heath
- 11 Habitation site on Edgefield Heath
- 12 Habitation site on Edgefield Heath



Introduction

Summary Special Int t Char Asse

Character Assessment Heritage Assets Vulnerabilities and Opportunities 7 Management Plan







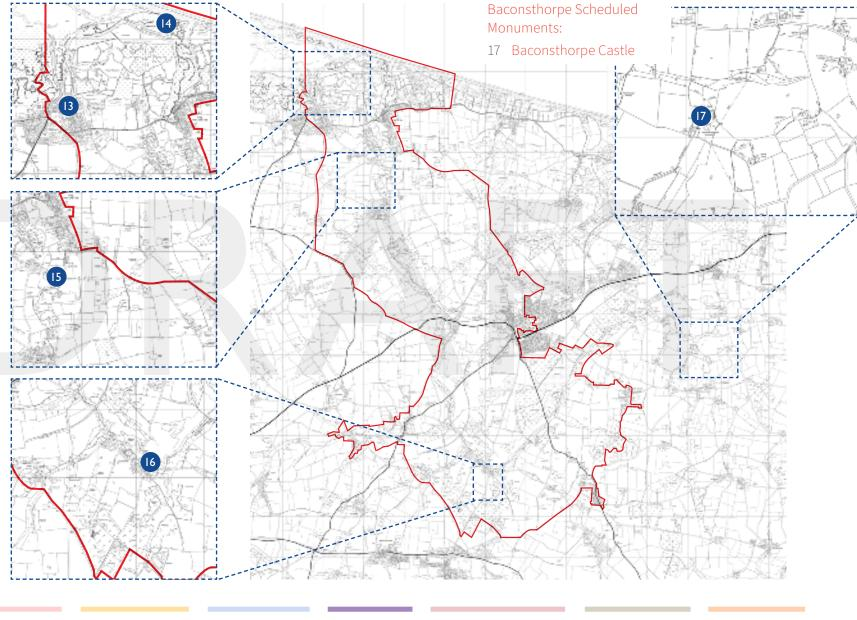
- 13 Medieval Undercroft known as the Guildhall, Blakeney
- 14 Remains of Blakeney Chapel

Wiveton Scheduled Monuments: 15 Wiveton Bridge

Hunworth Scheduled

16 Castle Hill Medieval Ringwork, Hunworth

Monuments:







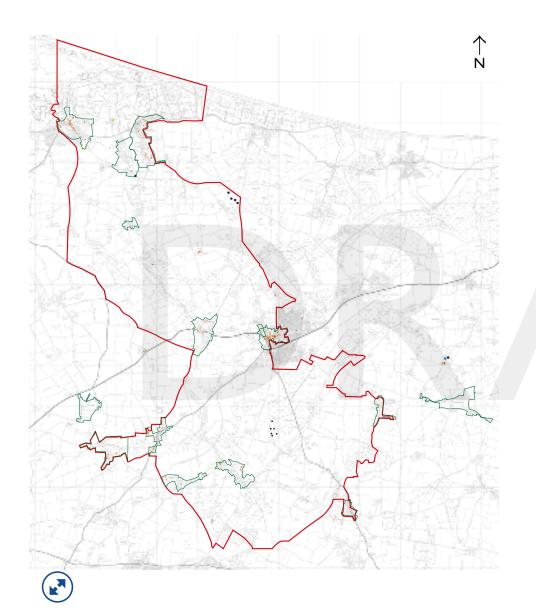


Heritage Assets Vulnerabilities an Opportunities









5.5 HERITAGE ASSETS PLAN

The following plan highlights the spread of listed buildings within the Conservation Area. This accompanies the Audit of Heritage Assets in Appendix B. Omission of a specific feature should not lead to the presumption that such a feature is insignificant, and proposed alterations within the Conservation Area should be subject to individual assessment of significance.

HERITAGE ASSETS PLAN

- Glaven Valley Conservation Area Boundary
- Village Conservation Area Boundaries
- Gradel
- Grade II*
- Grade II
- Scheduled Monuments

Note: The buildings indicated are approximate only. Additional structures attached to listed buildings, such as boundary walls and outbuildings, may also be curtilage listed.

© North Norfolk District Council. Reproduced by permission of Ordnance Survey © Crown copyright and database right [2009]. All rights reserved. Ordnance Survey Licence number 100018623. This plan is not to scale.

Introduction

2 Summary Special In : A His



5 Heritage Assets 6 Vulner Oppor and 7





5.6 ARCHAEOLOGY SUMMARY

At present no Landscape Characterisation has been published for North Norfolk, and therefore the information contained within this section is largely gathered from the Norfolk Historic Environment Database which includes useful summaries by parish. The Glaven Valley Conservation Area encompasses or borders a number of villages with their own separate conservation area appraisals which should be consulted in association with this section.

The Glaven Valley Conservation Area focuses on the River Glaven, a rare 17 km long chalk river - one of only 200 in the world. The river and its valley are recognised for their special qualities which display a long connection between natural heritage and its rich historical, cultural, and archaeological heritage. In more recent times this has been evidenced by the establishment of the Glaven Ports, and of water mills along is banks. However, archaeological evidence indicates that the river valley has attracted humans for millennia.⁴⁸

Norfolk has the earliest evidence for human occupation in Britain, with the internationally significant Palaeolithic site of Happisburgh approximately 30km to the south-east of Holt. Here a small assemblage of struck flints was recovered from river channel deposits thought to date to between approximately 900,000 and 800,000 BP. The periods between glacial episodes allowed intermittent occupation of the area, although the landscape of the Glaven Valley and the rest of Norfolk would have been unrecognisable from today. The discovery of flint implements such as handaxes from the Palaeolithic Period are rare; much of the evidence of occupation has been removed by episodes of glaciation. Finds generally occur within river terrace gravels and related deposits along the county's major river valleys and are often uncovered in deep excavation such as gravel extraction or quarrying. There have been no major finds recorded in the Glaven Valley but a Palaeolithic flint handaxe was found near Hempstead (NHER 6509), another two were found near Brinton (NHER 34848 and 37709) just outside of the Conservation Area, and a Palaeolithic flint flake was recovered from Cley beach (NHER 6177), again on the boundary of the Conservation Area.

Following the final glacial episode, the Norfolk landscape was laid out and river systems like the Glaven were formed. Rising sea levels saw the land bridge between Britain and continental Europe finally breached around 7000 years ago. Rivers have been exploited from at least the Mesolithic period (8,500 - 4,000 BC); much of the landscape would have been wooded and watercourses like the Glaven may have offered an opportunity to move through the landscape as well as a source of food and materials. Within the archaeological record, the evidence of Mesolithic activity is best represented by lithic artefacts such as tranchet axeheads and microliths; the latter a refinement and miniaturisation of the techniques seen in the Late Upper Palaeolithic. Sites in Norfolk tend to be concentrated on current or former water environments such as river valleys, former lakes, coastlines, and the Norfolk fen-edges.⁴⁹ Only a few stray finds have been dated to this period in the Glaven Valley. The NHER records Mesolithic flint implements near Wiveton (NHER 15636 and 15637) and flint flakes near Blakeney (NHER 6127).

During the Neolithic period (5,000 - 2,400 BC), the hunter-gatherer lifestyle was gradually replaced by more static way of life. This period saw the first farmers, the gradual clearance of woodland and settling of larger communities in the landscape. The assemblages from this period now include pottery as well as flint implements recovered as stray finds from across the Glaven Valley; for example, Neolithic flint axe heads (NHER 6533 and 6535) have been found near Edgefield and Baconsthorpe (NHER 6553) as well as pottery recovered west of Glandford (NHER 25863). Evidence of settlement enclosures, pits and funerary monuments also feature within the Glaven Valley; a possible Neolithic long barrow or mortuary enclosure (NHER 27173) has been identified as ploughed-out crop marks on aerial photographs on the eastern edge of the valley within Cley parish, 700m southwest of Swan Lodge.

The round barrow appeared in the late Neolithic period and are the characteristic of funerary monument of the Bronze Age (2,400 - 700 BC) symbolising the veneration of ancestors, whilst also acted as prominent territorial

Introductio

Z Summar

 $3^{\text{His}}_{\text{De}}$

4 Characte

5 Heritage Assets Vulnerabilitie
 Opportunitie

7 Manageme Plan



markers. A number of barrows can be found across the Conservation Area, whilst the barrow cemetery on Salthouse Heath (NHER 38629) is probably the largest barrow group recorded in Norfolk. It straddles the north-eastern edge (and therefore the higher ground) of the Conservation Area and covers approximately 1.6km by 1.2km. Barrows are typically found on heathland where they have been undisturbed by more recent agricultural activity. However, within the lower reaches of the valley in agricultural areas of the Glaven Valley there are barrows which are now only visible as cropmarks from the air; for example, ring ditches have been recorded in the Letheringsett Parish in a field east of Bayfield Hall (NHER 12793). Alongside the funerary monuments, evidence of activity from the Bronze Age can be found right across the Conservation Area in the form of casual finds including lithics, pottery and metallic objects such as copper alloy palstaves, daggers, and spearheads, as well as dress fittings. For example, an early Bronze Age spiral headed pin was found in the Hempstead parish (NHER 22866), whilst near Hunworth a socketed axe head and dagger were discovered by a metal detectorist in 1998 (NHER 35016).

Prehistoric occupation sites have also been identified in the Glaven Valley in Edgefield Woods near Hunworth (NHER 6508). These survive as mounds and concentrations of burnt flint which may have been used for cooking or ritual purposes and are typical of prehistoric settlement sites.⁵⁰ From around 800BC, iron became the predominant metal. It had advantages over bronze and the technology of ironmaking spread rapidly across Norfolk. Little is known about settlement during this period although life in the Glaven Valley is likely to have been focused on small farmsteads. The people of this period, like the previous, would have been exploiting the valley's natural resources and working the land. They are likely to have lived in family groups but were also organised into larger tribal groups; within Norfolk, the tribe was known as the Iceni. The Iron Age appears to have left little evidence on the landscape of the Glaven Valley, although a few finds such as pottery fragments, dress fittings and iron objects, indicate activity in the area. Of interest is a find by a metal detectorist in the 1990s, who located an Iceni gold coin (NHER 28045) in the parish of Letheringsett with Glandford

Although the Roman's invaded in AD 42, control of Norfolk was not achieved until 18 years later. The Iceni tribe continued to remain independent of Rome until the defeat of Boudicca in AD 61. The Glandford Valley is likely to have been mainly cleared of woodland by this time and scattered with farmsteads connected by trackways. Industrial activity has been found throughout Norfolk but there is, as yet no evidence of large-scale activities like pottery-making in the area. Evidence suggests that some of the buildings within the landscape were more substantial than the timber and wattle structures of the preceding period building materials have been uncovered in a number of parishes in the Conservation Area, for example, near Baconsthorpe Hall which may have been a villa site or settlement (NHER 6560). Another potential Roman settlement site is thought to be at Brinton (NHER 32786), whilst there was probably a settlement in Blakeney parish during this period.

Elsewhere in the Conservation Area, activity from this period is evidenced by finds of Roman pottery, coins, brooches, pins, pendants, nail cleaners and horse harness fittings, amongst other objects. Significantly, to the north of the Baconsthorpe parish a Roman coin hoard (NHER 6559) of 9000 to 17000 silver and copper alloy coins dating to the 3rd century has been found. Coin hoards of this date reflect the growing instability and uncertainties of the later Roman period.

Before the end of the Roman period, the Glaven Valley may have been affected by a wider population decline known to have impacted upon Norfolk due to raids by Saxons and Picts. However, this was followed by a period of migration into Norfolk following the departure of the Romans in AD 410 when Germanicspeaking settlers arrived from north-west Europe. Norfolk is rich in Anglo-Saxon archaeology and the cultural shift from Romano-British to Anglo-Saxon is clearly evidenced in the Glaven Valley, both from the early Saxon to the later period. These tend to take the form of stray finds such as metalwork (including harness mounts, box mounts, coins, strap ends,

Introductio

Summary Special Ir

st 3

4 Cha

5 Heritage Assets Vulnerabilities
 Opportunities

7 Managem Plan



brooches, and other dress items as well as pottery. However, items have also been uncovered as grave goods, including the Early Anglo-Saxon burial of a male found within the parish of Letheringsett with Glandford (NHER 39278); grave goods included an early Anglo-Saxon skillet, spear, several pottery vessels, a knife, and iron-bound wooden bucket and two 5th or 6th century silver buckles. An early Anglo-Saxon cemetery has been identified in Cley parish following the identification of various metal finds (NHER 31348) and in Holt parish (NHER 31172). Metal detecting within agricultural areas of the Glaven Valley have contributed towards a rich assemblage of Anglo-Saxon artefacts and suggest a busy and settled landscape, with good potential for survival.

Most buildings from this period would have been timber framed and survive in the archaeological record as cuts in bedrock or stains in the soil. However, we also have evidence that many of the valley's settlements were founded during the later Anglo-Saxon period. Many of the parish churches in the Conservation Area are likely to have been built on Anglo-Saxon foundations and some retain standing masonry from this time. For example, St Andrew's church in Letheringsett (NHER 6481), St Lawrence's church, Hunworth (NHER 6529), St. Peter's and St Paul's, Edgefield (NHER 3321) and All Saints church in Thornage (NHER 3172).

It is clear from documentary and archaeological

evidence that many of the settlements in the Glaven Valley were already established by the Norman Conquest. The period is represented by many extant buildings and the built heritage of this period and of the post-medieval is further explored elsewhere within this report and within the separate Conservation Area Appraisals. Outside of the settlements, was a busy agricultural landscape, which, as the population grew, pushed agriculture onto the less productive soils. The medieval period in the Glaven Valley is also represented by findspots, and settlement earthworks, field boundaries, or banks and ditches of former trackways. The site of a moated medieval manor house of Loose Hall has been investigated to the west of Hempstead (NHER 6074); excavations revealed the walls of a three roomed building - two of the rooms had glazed tile floors. To the east of Edgefield, tofts, a hollow way (NHER 29583) and enclosures (NHER 29584) have been recorded evidencing a former medieval settlement; similar evidence of settlement has been found across the Glaven Valley, such the tofts and tofts and hollow way found east of Hunworth (NHER 29583). Finds such as coins, buckles and pottery are encountered in investigations or as stray finds. For example, a metal detectorist recovered a strap fitting and medieval pottery in a field to the west of Holt in 1991 (NHER 28638).

The distinctive earthworks known as ridge and furrow, the remains of the medieval open field system, evidence agricultural activity within the Glaven Valley during this period. In arable areas ridge and furrow is likely to have been ploughed away, but where fields remain undisturbed, the banks and ditches can still be observed. For example, ridge and furrow has been recorded outside of Wiveton beside the River Glaven (NHER 38281 and 27920).

The post-medieval period is represented by built heritage as explored elsewhere, such as the former water mills of the Glaven. The enclosure of land for parks is also found, such as Bayfield Hall (NHER 6176) within the 18th century parkland (NHER 30493) and Holt Park (NHER 33477), a 19th century designed landscape. Post-medieval chance finds within field walking or metal detecting are also common within the Glaven Valley.

The two World Wars are also represented in the archaeological record. The World War One airfield of Bayfield or Holt (NHER 13549), for example, was located to the south-west of Swan Lodge within Letheringsett with Glandford parish. The site was reused during the Second World War with earthwork remains of gun emplacements, an anti-aircraft battery and slit trenches identified. Other anti-aircraft gun emplacements have been recorded in other locations within the Glaven Valley such as World War Two barbed wire obstructions and spigot mortar emplacement below Salthouse Heath (NHER 27932). A World War Two defensive position (NHER 24988), possibly the site of a searchlight or gun battery, was located within Edgefield Woods.

Introductio

2 Summary Special Inf st 3 d

4 Charact Assess 5 Heritage Assets Vulnerabilitie Opportunitie

7 Man Plan



Section 6

Vulnerabilities and Opportunities

This section describes the threats which face the significance of the conservation area and identifies any opportunities to remove or enhance these threats.



Contents

- 6.1 <u>Negative Features</u>
- 6.2 Condition and Vacant Buildings
- 6.3 Man-Made Versus Natural River
- 6.4 Pressures from Development
- 6.5 <u>Rural Character and</u> <u>Suburbanisation</u>
- 6.6 Coastal and River Location and Climate Change
- <u>6.7</u> <u>Tourism</u>



2 Summar Special I



4 Charact

5 Herita

O Opportunities







6 Vulnerabilities and Opportunities

For more information on Vulnerabilities and Opportunities in the villages and Holt, see the relevant settlement Conservation Area Appraisal.

NEGATIVE FEATURES 6.1

There are few negative man-made features within the Glaven Valley Conservation Area. Most built features contribute positively to the character of the area. However, there are a few elements which detract from the area's character and could be removed or improved.

Modern agricultural barns are often large scale and tend to sit on the peripheries of villages or farm complexes where they are very visible in the landscape. Their materials are usually concrete blocks with corrugated metal sheeting for the upper walls and roofs. These are very incongruous materials when compared with the typical materiality of the Conservation Area, which includes red brick and flint. These barns are therefore often in contrast to the smaller scale historic farm buildings which they sit next to. For agricultural buildings, permitted development

allows that if a farm is more than five hectares. the owner has the right to erect, extend or alter a building. These barns are essential for the continued agricultural use of the land. However, there could be opportunities to soften their appearance, such as with weatherboarding. New barns could be located where they are less visually intrusive and could use materials that are more in character with the Conservation Area.



Example of a modern barn on the edge of a village





The replacement of historic or traditional doors and windows with inappropriate alternatives, such as those in uPVC, is a significant threat to individual historic buildings and to the Conservation Area as a whole. Changes to traditional fenestration causes the loss of historic fabric, can alter the appearance and aesthetic value of a building and can also affect the historic fabric of the remainder of the building by changing its breathability. It is preferable to repair damaged windows and to undertake regular maintenance to ensure their enduring longevity. Well executed likefor-like replacement windows (i.e. same size and proportions of elements constructed using the same materials and finishes as the existing) maintain the aesthetic, though not the evidential value, of the historic windows. It can also be possible with some windows to incorporate slimline double-glazing to traditional style timber windows without affecting the appearance substantially. Visible trickle vents also disrupt the appearance of both timber and uPVC windows, uPVC windows should not be used in historic. buildings in a Conservation Area and are undesirable on modern buildings within the Conservation Area. uPVC conservatories are also likely to be inappropriate, particularly where they are visible from the public highway.

The cumulative impact of changes can result in a severe loss of historic character, which reduces the visual interest of individual buildings and the Conservation Area as a whole. Such features include satellite dishes prominently on the front of houses, plastic downpipes and gutters, solar panels, ventilation pipes, and excessive aerials on properties. If deemed acceptable, added features like solar panels should be located away from view from the public highway. Rainwater goods would ideally be in cast iron but if this is not possible then plastic version in black should be located as discreetly as possible. Wheelie bins are an unfortunate suburban feature which spoil the setting of historic buildings and places. Where possible these should be stored away from the roadside and potentially screened from view by planting or a sensitive enclosure.

The rendering of buildings which were traditionally exposed brick or the use of cement mortars is not appropriate as this also traps moisture and reduces the breathability of buildings. Traditional lime mortar should be used for renders or pointing to historic buildings if they are deemed appropriate. The painting of brickwork is not normally good conservation practice, as plastic paints also reduce breathability. Breathable traditional paints are therefore preferable to modern plastic paints. Quarrying of aggregates is an industry in the Glaven Valley. This was carried out historically, with disused quarries to be found on the Blakeney Esker. Today they are found at the southern end of the Conservation Area to the south of Hunworth and to the southwest of Holt. This has had some localised impact on landscape character but generally the quarries are self-contained and not visible from the public highway. Any applications for new quarries or extensions to existing ones will need to be considered carefully with regard to the potential impact on the character of the Conservation Area. Quarries can be converted to small agricultural reservoirs or relandscaped when they cease to be used.

Introductio

2 Summary of Special Int

 $_{t}$ 3

4 Charac

5 Heritag

6 Vulnerabilitie Opportunitie 7 Manage Plan





6.2 CONDITION AND VACANT BUILDINGS

Generally, the condition of the Conservation Area is good with well-maintained buildings, landscapes and boundaries. As of 2020, there are no buildings within the Conservation Area on Historic England's Buildings at Risk Register. It is important for buildings and structures individually and for the Conservation Area as a whole for built fabric to be maintained to a high standard. This maintains their aesthetic qualities, the integrity of the built fabric and prevents loss of historic fabric.

There are few examples of structures in poor condition within the Glaven Valley Conservation Area. However, some examples of vacant farm buildings which are in deteriorating condition highlights the difficulties and cost in the upkeep of this type of building, where often large modern barns are now required as opposed to smaller historic ones. These farm sites are often remote from settlements meaning a new use not related to farming is challenging to implement. Hempstead (Holt) Mill is also another prime example of a vacant building at risk of decay if not brought back into a viable use. In this case it includes the threat of decay or loss of the historic milling machinery. Vacancy is a particular threat to historic buildings as it means maintenance issues tend not to be spotted or addressed quickly, leading to irreversible damage or loss which is costly to repair and is a permanent diminishing of our heritage.

There is an opportunity to bring these buildings back into use. The examples of the converted mills at Thornage, Glandford and Hunworth show that residential conversion can be successful. In the case of Thornage it included the incorporation of the milling machinery into the living spaces, ensuring this important remnant of an industrial past was retained. Farm buildings, such as those at Swan Lodge, have also been converted sensitively into residential use or holiday accommodation. Works need to carried out with regard to the historic characteristics of the buildings and the setting of the Conservation Area in order to avoid erosion of character.



Vacant buildings and derelict structures at Green Farm



Hempstead Mill, which is vacant though there appears to be building work on the site. The building also has modern uPVC and timber windows that are out of character with the historic building and Conservation Area

Introduction

Summar Special li J His Dev 4 Charact

5 Herit

6 Vulneral Opportu







6.3 MAN-MADE VERSUS NATURAL RIVER

Historically, sections of the river have been straightened and deepened in order to increase water flow and therefore power to the mills sitting on the river. These straight sections are part of the man-made history of the river and therefore have significance in built heritage terms. There may be places where this is deemed to have an adverse impact on wildlife diversity and management of the flood plain. Several areas of the river have been re-meandered in recent years, to the benefit of ecology but with the loss of an important functional part of the area's milling heritage. Some straightened sections of the river should be preserved to ensure that not all of this part of the river's heritage is lost. Discussions with NNDC's Conservation and Landscape teams in advance of any proposed works would be beneficial.

6.4 PRESSURES FROM DEVELOPMENT

As pressure for housing increases there is a risk of the spreading the settlement edges into the landscape of the Glaven Valley. While some housing will be required, this should be weighed against need and carefully planned to be located as sensitively as possible, with minimal or no negative impact on heritage values. Housing developments should remain small in order to reduce or eliminate visibility within the surrounding landscape. Harsh edges to settlements should be avoided. Screening with existing and new hedgerows, trees and woodland could assist with reducing visibility. However, this should not be used as the sole justification for development⁵¹ as other factors, such as the impact from subdivision of historically open space or the contextual relationship of a development to its setting, are relevant. Development should therefore respect existing scales, densities, materiality and the local vernacular. It should also respect historic property and field boundaries.

Planning legislation allows for buildings of high design quality to be constructed in historically sensitive areas, which enables the continuing evolution of a place whilst ensuring the quality of the environment. Provided the design is of high quality and construction, the materials and style of the new building do not necessarily have to match those of the existing buildings in the area. However, there is a risk that the construction of too many buildings of contrasting design and materials could erode the character of the Conservation Area and it is important that the collective impact of the growing numbers of such buildings is taken into account each time one is proposed. Wherever possible, applicants should be encouraged to make use of sympathetic traditional materials, scale and massing so that new buildings sit harmoniously within the streetscape or immediate landscape and the wider Conservation Area. Consideration should also be given to the impact of large areas of glazing in a design of otherwise traditional materials as these can create detrimental blank spaces in views.

Introduction

Summary Special Int 3 Histori Develo 4 Charact

5 Heritag

6 Vulnerabilities

7 Management Plan





6.5 RURAL CHARACTER AND SUBURBANISATION

The Glaven Valley's rural character is one of the things that make it so special. With a gradual growth in houses on the edges of settlements, the desire of owners to alter their properties and the conversion of once functional agricultural buildings into residential use, there is a risk of suburbanisation or over restoration of buildings and public realm or surfacing treatments. Elements such as hard surfacing, for example kerbs, bricks or concrete as opposed to gravel, formal gates, loss of grass verges, coniferous hedging, high or hard fences and larger parking areas could erode the informal, rural feel of the area. External lighting and light pollution at night is also a threat, as part of the night time character of the area is one of darkness, with the ability to see the stars on clear nights. Excessive signage should be avoided and traditional signage, such as timber finger posts as opposed to modern metal road signs, should be encouraged. Road markings are generally quite minimal and this should remain the case.



Coniferous hedging is out of keeping with the traditional rural character of the Conservation Area

Introduction

2 Summary of Special Inte

: J His Dev 4 Charac

5 Heritag

6 Vulnerabilities Opportunities 7 Management Plan





6.6 COASTAL AND RIVER LOCATION AND CLIMATE CHANGE

The northern part of the Conservation Area is next to the coast. Sea level rates are estimated to increase by between 68 and 80cm over the course of the twenty-first century whilst changes in temperature and precipitation are also likely to occur.⁵² The North Norfolk Coast AONB Climate Change Action Plan identifies key changes that are likely to result from climate change including:

- Rising sea levels with an associated increase in the frequency and severity of flooding;
- Increased frequency and severity of storms affecting beaches and other facilities associated with visitors, which could in turn affect the tourist economy;
- Warmer and drier springs and summers resulting in a potential longer tourist season; and
- Loss of habitats and species.

In the Glaven Valley this could lead to the river becoming tidal again, up as far as Bayfield Lake. More intense rainfall alternating with periods of drought has implications for the river, the floodplain and water management,⁵³ both in ecological terms and as a threat to historic buildings. Those buildings on or next to the river, such as the mills, are more at risk than those set further away. Flooding can cause structural damage and a general increase in water levels causes problems with damp. Wet conditions promote decay and increase the risk of subsidence. Gutters and drainpipes may not be sufficient to cope with increased rainfall resulting in water ingress, damp and associated rot caused by water not being carried away from the built fabric.

Damage may also occur to below ground archaeology that has the potential to enhance understanding of the village's history and development. This may be as the result of flooding or drying out of the ground.

The need to respond to changing climatic conditions may also put pressure on the historic environment and individual buildings with the incorporation of renewable energy sources, increased insulation, the fitting of window shutters and other measures. In addition, the sea around Norfolk is shallow and ideal for wind farms that can generate energy offshore. Particularly on clear days, such wind farms can detract from views of the horizon. Energy generated off-shore needs to be brought onshore and fed into the national grid, which necessitates the construction of substations and new pylons. Such structures would detract from the Glaven Valley.

6.7 TOURISM

The popularity of the North Norfolk coast and the inland villages and landscape with tourists will create demand for new facilities and infrastructure. There could be pressure for an increase in size and number of camp and caravan sites, which would not be suitable in the Glaven Valley as they would cause visual harm to the setting of historic buildings and landscape. There may be pressure for more conversions of historic buildings into holiday lets if the demand for this type of rental spills out from the villages. Whilst holiday lets allow tourists to experience the North Norfolk landscape and heritage, as well as create some jobs and revenue, there is also a risk in terms of the hollowing out of local communities, especially in winter, creating a distorted population which undermines local services and pricing locals out of the area. Traffic levels will also increase with increased tourism demands.

Introduction

2 Summa Special



4 Characte

Heritage
 Assets

6 Vulnerabi Opportur 7 Manag Plan





Section 7

Management Plan

This section sets out recommendations for the management and enhancement of the Conservation Area. It also includes details of a review of the boundary of the Conservation Area.



Contents

- 7.1 Introduction
- 7.2 Conservation Philosophy
- 7.3 Recommendations

Introduction

Summary of Special Interes



4 Characte Assessme

5 Herita

6 Vulnerabilitie Opportunities







Management Plan 7

7.1 INTRODUCTION

This management plan provides:

- An overarching **conservation philosophy** which • sets out the guiding principles for the retention and enhancement of the character and appearance of Glaven Valley Conservation Area.
- **Recommendations** which give more detailed guidance for the protection of existing features of special interest and the parameters for future change to existing buildings or new development.

Once this Conservation Area Appraisal and Management Plan has been adopted by NNDC, the philosophy and recommendations in this section will become a material consideration in the council's determination of planning applications, listed building consents and appeals for proposed works within the Conservation Area.

Building owners and occupiers, landlords, consultants and developers should refer to these recommendations when planning change within the Conservation Area. Adherence to this guidance will ensure designs consider the special interest of Glaven Valley from the outset and that change makes a positive impact on the Conservation Area.

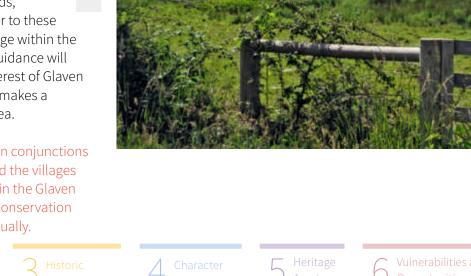
This Management Plan should be read in conjunctions with the management plans for Holt and the villages conservation areas. Where a site is within the Glaven Valley Conservation Area and another Conservation Area, both management plans apply equally.





```
Management
```







Contents Appendices Back

7.2 CONSERVATION PHILOSOPHY

The overarching aim of the recommendations in this management plan is the preservation and enhancement of the character, appearance and special architectural and historical interest of the Glaven Valley Conservation Area.

- Nationally and locally designated heritage assets should be preserved and enhanced. This includes listed buildings and locally listed buildings within the Conservation Area, as well as the Conservation Areas and listed buildings within the setting of the Glaven Valley.
- Where possible, detracting features should be removed where they already exist and the addition of detrimental features should be avoided.
- Sensitive reinstatement of features that have been lost or replaced with inappropriate alternatives will be encouraged where based on a sound understanding of the significance of the building/ landscape and its historic development.
- Some examples of the sections of river straightened or deepened for the purposes of milling should be retained in order that this evidence of historic industry is not lost completely.
- It is important that the historic built environment of the Glaven Valley is well-maintained. Regular maintenance is vital to achieving this as it prolongs the life of historic fabric. Timely repairs should be undertaken on a like-for-like basis.

- Viable new uses should be found for vacant buildings, especially those at risk of deterioration.
- The rural character of the Glaven Valley Conservation Area should be preserved: urban or suburban introductions will not be permitted and an overly manicured public realm will be avoided.
- The current dispersed pattern of development should be maintained, with individual houses and farm complexes through most of the area, with concentrations of housing in villages and Holt.
- The character of the Conservation Area will be preserved through the maintenance of a built environment in which the buildings predominately use traditional local materials, namely flint with brick dressings and clay pantiles.
- Any new development, whether attached to an existing building or detached in its own plot, must be appropriate in terms of scale, massing, design and materials. Buildings in the Conservation Area are generally two storeys. There are historical exceptions to this scale and massing, such as large barns or country houses, but they are, by definition, rarities and will not be regarded as precedent for new development.
- New development should be the minimum necessary to meet the required demands for housing.

- Alterations or new development will be of high quality in both its design and construction so that it is valued by current and future generations.
- Landscaping associated with alterations or new development should be appropriate to the area of the Conservation Area in which it sits. There will be a presumption in favour of the retention of existing mature trees for all new developments.
- Alterations or new development will not negatively impact on views within or towards the Conservation Area and views of landmark buildings, including church towers, will be preserved.
- Without curtailing agricultural permitted development rights, new agricultural buildings will be sited to minimise impact on the Conservation Area and will be built with reference to traditional materials and forms as far as possible.
- Mature trees will be protected within the conservation area. Woodland blocks will be maintained through appropriate management.
- The preservation and reintroduction of hedgerows will be encouraged.
- The conservation of a variety of landscape types within the Glaven Valley will be encouraged as far as climate change allows.

Introductio

J Hist Dev 4 Characte

Heritage Assets Vulnerabilities
 Opportunities







7.3 **RECOMMENDATIONS**

7.3.1 Repairs, Materials and Techniques

There is a consistency to the materials palette used in the Glaven Valley that is a fundamental part of its character, which is predominately flint, complemented by brick, render and pantiles. These traditional materials require repair and maintenance using traditional techniques, particularly the use of lime mortars and renders, in order that the breathability of the historic buildings is maintained and moisture does not become trapped within the fabric, leading to decay.

Regular maintenance ensures the appearance of the Conservation Area is preserved and is also of benefit as it ensures that small problems do not escalate into larger issues, which cause more damage to historic fabric and a greater cost to put right.

Recommendations

- Buildings and structures should be maintained in good condition.
- Repairs should be on a like-for-like basis wherever possible. That is, a repair that matches the historic element removed in terms of material, method of construction, finish and means of installation.
- Maintenance and repairs should be undertaken on a regular basis to prevent problems with condition and to rectify any issues before they escalate.

- Reversibility i.e. the ability to remove a modern repair or material without damaging underlying historic fabric, is an important consideration, as better alternatives may become available in the future.
- Historic materials should be reused for repair wherever possible, for example rebuilding a brick wall in poor condition using as many of the original bricks as possible.

7.3.2 Retention of Existing Features and Details Architectural features and details and the design, materials and form of buildings, as outlined in Section 4, make important contributions to the appearance of individual buildings, as well as to the character of the Conservation Area overall. Loss or inappropriate replacement of such features and details causes the incremental diminishment of appearance and character.

Existing features and details may not be original to a building but may be later additions which are also historic. Such features and details still have aesthetic value and also illustrate the changes to the building and the Conservation Area over time. Some features and details may also record past uses of a building and so contribute to the evidential record of the Conservation Area's history, such as the milling machinery still remaining in Hempstead (Holt) Mill.

Recommendations

- Original and historic windows and doors should be preserved and maintained through diligent repair.
- The appearance of windows and doors that are recent replacements made to match the original or historic designs should be retained.
- When uPVC windows are at the end of their lives and require replacement, it is preferable that this should be done with painted timber windows. If this is impossible, any new uPVC window should be of high quality, closely imitate timber windows and which, where the requisite information is available, has been designed to match the window that existed historically in that particular location in that specific building. This will enable the character of the Conservation Area to gradually be improved over time.
- Chimneys and chimney pots should be retained and preserved. Where rebuilding is necessary, the design and form of the existing chimney should be retained and historic materials reused where possible.
- Patterns of flint and/or brickwork in buildings and boundary walls should be preserved. If rebuilding is necessary, a record will be taken in advance of works starting and the wall rebuilt to match exactly.

Introductio

Summar Special I 3 Hist Dev 4 Charact

5 Heritag Assets Vulnerabilities ar Opportunities

7 Management Plan





- Inscription stones and decorative features should be retained and preserved in situ.
- Historic gates, railings and walls should be retained and preserved. Where new gates, railings or walls have been made to match removed historic ones, the pattern, form and materials will be preserved in any future replacements.

7.3.3 Alterations, Extensions and Demolition

The built environment of the Glaven Valley has evolved over centuries and its built fabric reflects both historic uses and prevailing fashions. It is not the purpose of designation to prevent future change, which is necessary for the enduring sustainability of the heritage asset. Instead, the purpose of designation is to ensure change is carried out in a manner that does not cause harm and also, where appropriate, enhances the heritage asset.

Loss of fabric (demolition) and additions of new fabric can cause harm to individual buildings and the landscape setting of the Conservation Area more widely. Proposed change will be evaluated on a case by case basis as the small variations in location, past change and detailing between one existing building/ site and another means that what is acceptable for one building/site may not be acceptable on another. The impact of proposed changes on the heritage asset or assets affected should be undertaken through a formal Heritage Impact Assessment, which will be a requirement of any planning application for change in the Conservation Area (see information box to the right). This should consider the heritage asset or assets affected, their setting and key views. Any change in the Conservation Area or close to it (in its setting) may require assessment in terms of its impact on the Conservation Area as a heritage asset. Further assessment may be required in relation to an individual listed building or listed buildings near the subject of the proposed change. Where the scale of change proposed is small, the heritage impact assessment may simply be a short section within a Design and Access Statement.

When considering change to individual sites, the impact should be assessed both in terms of the impact of the change and the impact in conjunction with other changes that are either proposed or have taken place. It may be acceptable for a change to be made once but to repeat the change multiple times would diminish the character of the area.

What is a Heritage Impact Assessment?

Heritage Impact Assessment (HIA) is a process of identifying what is historically and architecturally important about a heritage asset, in order to be able to assess whether proposed changes will have a positive, negative or no impact on the heritage values of the place. Advice may be given by a specialist heritage consultant. The resulting conclusions presented in a report should include:

- Identification and description of the proposals site and its setting;
- Identification of any designations, such as listing, which the site is subject to or which are within the setting of the site;
- Description of the history of the property;
- Identification of the 'significance' of the site, i.e. its historic and architectural interest;
- Assessment of the impact the proposals will have on the significance of the site, as well as recommendations for any changes to the scheme that will reduce any negative impacts that are identified.

Introduction

Summar Special I



4 Characte

5 Heritage

6 Vulnerabilities









Alterations to existing buildings should be carried out using materials that are of appropriate appearance and of a composition that will not cause harm to the existing fabric. For example, alterations should not be carried out using brick that is harder than the existing as it will cause the existing brick to deteriorate.

Buildings can be important records of their own development. There should not be a presumption that reversing historic changes will be acceptable as this can diminish the illustrative value of a building. However, not all past changes are beneficial to a building and the removal of negative features or reinstatement of lost features can enhance a building.

Therefore, demolition or removal of buildings or features that detract from the Conservation Area may be beneficial. Whether or not the existing building contributes positively to the Conservation Area in terms of its appearance, if it has illustrative value, i.e. contributes to the layout or pattern of building in the Conservation Area, demolition should only be permitted where rebuilding is proposed.

Alterations and extensions should be of a scale, design and quality that will enhance the Conservation Area. The addition of modern fittings also needs to be considered carefully as items such as satellite dishes and aerials can be visually detrimental to the Conservation Area. These should be located on rear elevations away from sight of the public highway. The addition of solar panels will require planning permission if they protrude 200mm above the roofline or are sited on a wall adjacent to the highway.

Article 4 Directions can be placed on individual properties by local planning authorities to restrict certain permitted development rights. This can be a means of providing extra controls over the type and extent of development that is allowed. Given the existing controls that Conservation Area designation brings, plus the number of listed buildings and proposed locally listed buildings within the Glaven Valley Conservation Area, which themselves are subject to controls over development, no Article 4 Directions, which would control development to unlisted buildings, are deemed necessary at this time.

Recommendations

- The heritage impact of proposed alterations, extensions and demolition will be assessed prior to approval of works.
- Proposed changes should preserve or enhance the character of the Conservation Area. This means that changes should be respectful of the typical architectural styles and details, and visual character of the Conservation Area.

- Extensions should be subsidiary to the existing buildings in their massing and design. The scale of extensions should be in keeping with the existing buildings.
- The use of traditional materials will be encouraged, though thoughtful and sensitive design with modern materials may be acceptable.
- Extensions should be of a high quality of design and construction.
- Negative features should be removed when the opportunity arises. Enhancement could be achieved through removing a feature which is outof-character with the characteristics of the area and replacement with something more in-keeping.
- Modern additions, such as (but not limited to) solar panels or satellites dishes, should not be located on primary elevations or street frontages.
- Any modern materials added to a building should be high quality and sympathetic.
- External lighting will be kept to the minimum and uplighting will not be used to minimise the impact of the area's dark skies.

Introduction

2 Sumr

: 3 Hist Dev 4 Characte

5 Herita Assets Vulnerabilities
 Opportunities





Historic Buildings and Sustainability

Historic buildings embody carbon and their retention and reuse is inherently sustainable. Maintaining the existing fabric minimises the need for replacements that require additional carbon to create. Historic England encourages a "whole life building" approach to applying ideas of sustainability to historic buildings with an emphasis on understanding how the historic building works as a whole rather than trying to "fix" one element. It also urges consideration of the whole carbon-life of materials when making decisions. In essence, it is necessary to think long-term, undertake sympathetic and informed maintenance to save energy and minimise replacements, and upgrade and reuse buildings to minimise energy loss and use the embodied carbon of old buildings whilst not putting the historic building fabric at risk.

For example, replacing a historic window with a uPVC double glazed window may seem an affordable way of reducing energy loss and therefore energy consumption. However, historic buildings work as a whole and typically require the ventilation from traditional "leaky" windows to prevent damp that can lead to both the deterioration of the rest of the fabric and potentially harmful mould growth. Introducing non-breathable materials, such as plastic windows and cement mortar around them. can cause the decay of the adjacent historic materials. Furthermore, uPVC windows tend to last less than 20 years before needing replacement. The replacement of a uPVC window with another uPVC window means the loss of the carbon embodied in the first window and the addition of the carbon in the new window. Furthermore, the plastic of the window will not quickly and easily decay causing pollution. Theoretically uPVC windows can be recycled but it is very difficult and most are dumped. Regularly painted timber or metal windows can last for centuries, and can in some cases be re-glazed saving the creation of completely new units.

Historic England is constantly undertaking research on the important subject of enhancing the energy performance of historic buildings. On its website, guidance documents include:

- Energy efficiency in historic buildings
- Energy efficiency in traditional homes
- The application of building regulations (Part L) to historic buildings
- Energy Efficiency and Historic Buildings: Energy Performance Certificates (including advice for landlords and building managers)
- Solar Panels on historic buildings
- Heat Pumps in historic buildings
- Installing insulation and draughtproofing in historic buildings for:
 - o Roofs
 - o Walls
 - o Windows and Doors
 - o Floors.

New advice is constantly being published as the technologies develop.

Introduction

Summary c

est 3 Hi

4 Chara

5 Herita

6 Vulnerabilit Opportunit







7.3.4 New Development

New development will be subject to local and national planning policies. It may take the form of replacement buildings or construction on undeveloped plots. There are large landscape areas within the Glaven Valley but these are key elements of the character of the area, as well as being important in ecological terms. Development sites will therefore be limited and any large-scale developments would not be appropriate.

Historic field and plot boundaries are important historic markers of agriculture and ownerships. There has been a trend from the mid-twentieth century for removal of boundaries to create larger fields. This should be avoided where possible. New developments should retain historic boundaries, incorporating new buildings within existing boundaries or retaining historic boundary lines between new buildings.

Any new development should respect the character of the immediate part of the Conservation Area in which it is proposed, in order to preserve the differentiation between areas within the Conservation Area and so preserve the diversity of the Conservation Area as a whole. For example, only individual new buildings are likely to be appropriate within the wider landscape of the Conservation Area, adjacent to an existing farm complex or smaller villages. However, on the peripheries of the larger settlements of Blakeney and Holt there may be scope for small housing developments, as this would reflect their pattern of development. New development should not compete with or overshadow existing buildings, particularly where the existing buildings are historic. This is so that the character defining historic buildings, structures and landscaping remain preeminent and their setting is not harmed.

Whilst agricultural permitted development rights allow for the construction of new buildings in the Conservation Area within certain parameters, it is desirable that the siting and appearance of such buildings be given careful consideration to minimise their visual impact on the character of the Conservation Area and views within it.

The materiality of new development is important. High quality materials should be used to maintain the overall quality of the built environment and to ensure, from a sustainability point of view, that the building has durability. Traditional local materials are widely used in the Conservation Area and are a major contributor to its character, though with good design it may be possible to incorporate some limited modern materials.

Recommendations

- The heritage impact of proposed alterations, extensions and demolition will be assessed prior to approval of works.
- New development should be of the same or a lesser scale and massing as the buildings around it.

- Traditional local vernacular materials should generally be used for new development, namely flint, red brick and clay pantiles. There may be scope for limited use of timber, timber weatherboarding, render, stone, slate and other traditional materials, though thoughtful and sensitive design with modern materials may be acceptable.
- The design of new development should be of a high quality that will be valued now and in the future. There is no presumption in favour of either traditional or contemporary design.
- The quality of construction should be high.
- Historic plot or field boundaries should be preserved when new development occurs.
- If new development areas are required, these are most likely to be appropriate on the peripheries of the larger settlements of Blakeney and Holt.
- New development along the salt marsh should be restricted.
- External lighting associated with new development should be kept to the minimum and uplighting will not be used to minimise the impact of the area's dark skies.

Introduction

Summ

st $3^{
m H}_{
m D}$

4 Chara

5 Herit Asse Vulnerabilitie Opportunitie nd **7** M







7.3.5 Public Realm

The rural character of the Glaven Valley Conservation Area should be preserved, with the addition of suburban elements resisted. Additions of bollards, railings, new surface materials and the like. could appear a small change individually but over time, these changes add up to substantially alter the visual appearance of a place. For example, the addition of many hard surfaced driveways or kerbed pavements would alter the character of the area detrimentally. Efforts should be concentrated on ensuring the longterm conservation of the built fabric, for example, through the removal of vegetation from flint walls to improve condition, rather than creating a pristine public realm.

Recommendations

- Suburban elements, such as (but not limited to) hard landscaping should be resisted.
- Historic boundary walls should be preserved and regularly maintained.
- New development should have defined boundaries demarcated with boundary treatments that are in keeping with the character of the Conservation Area.
- Traditional forms of signage should be encouraged.
- Excessive signage will be avoided.
- Bright external lighting should be avoided to preserve the natural dark skies of North Norfolk.

• Road markings should be the minimum necessary to comply with safety regulations.

7.3.6 Setting And Views

The setting of the Glaven Valley Conservation Area consists of the neighbouring settlements (themselves Conservation Areas), the agricultural land surrounding to the east, south and west, and the salt marshes to the north. These settings should be preserved so that development within the setting of the Glaven Valley does not impact negatively on the Conservation Area.

Views within, into and out of the Conservation Area are important, giving pictures of contrasting landscapes (e.g. coastal, river, agricultural). The ability to appreciate the Conservation Area and heritage assets individually and collectively from key viewpoints contributes to its special interest.

Recommendations

- The setting of the Conservation Area will be protected from inappropriate development.
- New development on the edges of the
 Conservation Area, if deemed appropriate, should
 be screened with planting to preserve views form
 the surrounding Glaven Valley landscape.
- Key views within, into and out of the Glaven
 Valley Conservation Area and the neighbouring
 Conservation Areas will be preserved.

Views of landmark buildings, such as the church towers and Bayfield Hall, will be preserved.

7.3.7 Man-Made Versus Natural River

As well as constructing buildings, people have manipulated the landscape of the Glaven Valley through the diversion, straightening and deepening of the river and the creation of mill ponds and embankments. These are important remnants of the industrial past of the Glaven Valley. The need to preserve this man-made history is in conflict with ecological concerns and pressures to naturalise the river once again. The ecological benefits of works to naturalise the river should be assessed against the loss heritage significance and some sections of man-made river should be retained in order to preserve part of the river's man-made milling history.

Recommendations

- Some sections of straightened river should be retained in order to preserve part of its man-made milling history.
- Ecological organisations should consult with the Conservation and Design team at NNDC before undertaking works to naturalise the river.
- The heritage impact of the naturalisation of the river should be assessed when proposals are put forward.

Introductio

Special Int

3 Histor Develo 4 Character Assessme Heritage Assets Vulnerabilities a Opportunities



Further Informat



7.3.8 Boundary Review

In accordance with the Planning (Listed Buildings and Conservation Areas) Act 1990, the National Planning Policy Framework and Historic England best practice guidance, the boundary of a conservation area should be periodically reviewed and suitably revised in accordance with findings made during this exercise.

The need to review the boundary can be in response to a number of factors: unmanaged incremental changes which have, over time, diluted the character of an area; the boundary may have been drawn too tightly originally; or the special interest of a feature may not have originally been evident to the assessor. Although it is principally the built structures that are recognised in amending the boundary, their accompanying plots often provide an important historical context which should be incorporated together with the building(s).

The boundary has been reviewed and proposed changes are detailed below. It was initially proposed that the saltmarshes north of Blakeney and Cley were excluded on the basis that they are protected by natural environment designations. However, during the public consultations representations were made as to the value of its manmade landscape and it has therefore been retained in the conservation area. Similarly at the southern tip of the conservation area it was proposed to remove a quarry but in response to public representation, this is now to be retained within the conservation area as in time it will cease to be used for quarrying. It was also initially proposed to remove all the village conservation areas from the Glaven Valley Conservation Area as the villages are already protected as conservation areas in their own right. However, following public consultation, the villages will retain their dual designation.

Recommendations

A number of additions or alterations to the boundary have been proposed below. Some of the changes are to include areas which are historically linked to the milling and farming industry of the Glaven Valley and some to correct anomalies where only half of a farm complex is located within the Conservation Area. Alterations to the boundaries near Edgefield and Holt are also proposed, where the low architectural quality modern residential development on the outskirts of the villages is not part of the character of either the Glaven Valley or the place-specific Conservation Area. There are also small areas, often parts of fields, that have been excluded from the proposed village conservation areas and are also proposed from exclusion from the Glaven Valley Conservation Area as they will not be contiguous with the new boundary.

As a result of representations during the public consultation, it is proposed to include land to the south and east of Sharrington as well as the Sharrington Conservation Area, and also to include land north of Baconsthorpe to include the springs and streams that feed the River Glaven.

A: Selbrigg Pond

An extension to the boundary is proposed to include a further section of the river up to Selbrigg Pond, which was created in the early nineteenth century to feed Hempstead (Holt) Mill, which currently lies within the Conservation Area to the south-west. This and the straightened sections of river between Selbrigg Pond and the Mill Pond demonstrate the historic practice of manipulating the river for the purposes of milling.



B: Springs north of Baconsthorpe

East of Selbrigg Pond are a series of springs and streams that feed the River Glaven. These are the source of the river and is therefore proposed for inclusion. In addition, the area proposed includes the ruins of Baconsthorpe Castle and two historic farms.

Introductio



est 3

4 Characte

5 Herita

Vulnerabilities
 Opportunities









C: Red House

Horsepit Pond, lying just inside the Conservation Area across the road from Red House, was once the horse pond for the Red House farm. The House and pond therefore have a historic link. The farm would also be characteristic of other farms within the Conservation Area.

D: Hempstead Hall

This proposed boundary change incorporates the course of a tributary to the River Glaven, and also includes Hall Cottages, a good quality pair of historic semi-detached cottages.

E: Green Farm

The barn at Green Farm, on the south side of the road, is included within the Conservation Area, while the farm house and other farm buildings on the north side of the road. This proposed boundary change incorporates the whole of the farm complex in the Conservation Area.



Introduction

Summary of Special Interest 3 Historic Developn 4 Character

5 Heritag

6 Vulnerabilities Opportunities







F: Modern housing north of Edgefield

The proposed boundary amendment excludes the modern housing north of Edgefield, which has neither the historic character of the village nor of the Glaven Valley Conservation Area.

G: Modern housing south of Edgefield

The proposed boundary amendment excludes the modern housing south of Edgefield, which has neither the historic character of the village nor of the Glaven Valley Conservation Area.

H: Fields and Old Rectory west of Edgefield

The Old Rectory is a historic building associated with the village and church of Edgefield but located at a distance across fields from both. The fields that surround it are farmland and are appropriate for inclusion in the Glaven Valley Conservation Area.









Introduction

2 Summary o Special Inte



4 Charac

5 Herit Asse 6 Vulnerabilities Opportunities 7 Management Plan







I: Stody

Stody is an anomaly within the Glaven Valley as it is the only village which is not designated as an individual conservation area. This proposed boundary alteration removes the village from the Glaven Valley Conservation Area and creates a new Stody Conservation Area.

J: Stody

A small section of the Glaven Valley Conservation Area to the south of Stody does not cover the built development of the village and is therefore proposed for removal from both the Glaven Valley and proposed Stody Conservation Areas.

K: Partial field south of Thornage

This area of field has been excluded from the revised Thornage Conservation Area and also should be excluded from the Glaven Valley Conservation Area.





Character Assessment Heritage

6 Vulnerabilitie Opportunitie



) Further) Informatic





L: Partial fields south of Brinton

There are three areas of parts of fields that are included in the Glaven Valley Conservation Area by virtue of being part of the Brinton and Thornage Conservation Area. The partial fields are proposed for exclusion from the Brinton Conservation Area and therefore should also be excluded from the Glaven Valley Conservation as they will no longer be contiguous with the Glaven Valley Conservation Area.

M: Fields north of Brinton

There are two small fields that are included in the Glaven Valley Conservation Area by virtue of being part of the Brinton and Thornage Conservation Area. The fields are proposed for exclusion from the Brinton Conservation Area and therefore should also be excluded from the Glaven Valley Conservation as they will no longer be contiguous with the Glaven Valley Conservation Area.

N: Breck Farm

The west boundary of the Glaven Valley Conservation Area in this location passes unusually close to the river when compared with the rest of the boundary and does not include the rise in the valley on the west bank. This extension creates more of a buffer to the river, as well as including Breck Farm to the west. This is a farm complex with large barns, now sensitively converted into a farm shop and café.



Summary of Special Inte



4 Characte

5 Heritag

6 Vulnerabilit Opportunit







O: Valley Farm and Sharrington

A spring rises by the historic Valley Farm and a stream flows into the River Glaven. The village of Sharrington is on the edge of the Glaven Valley and shares some characteristics with the other villages, including its predominantly agricultural character.

P: Saxlingham Road

This amendment removes an area of modern housing sitting on the edge of Blakeney which is of average architectural quality. This residential development is also not one of the primary characteristics of the Glaven Valley Conservation Area which is important for its milling and agricultural history.

Q: Car Park east of Cley

Parts of the car park are included in the Glaven Valley Conservation Area by virtue of being part of the Cleynext-the-Sea Conservation Area. The areas have been excluded from the revised Cley Conservation Area and therefore should also be excluded from the Glaven Valley Conservation as they will no longer be contiguous with the Glaven Valley Conservation Area.





Summary Special In



4 Characte Assessm 5 Herita

6 Vulnerabiliti Opportuniti









R: Lawn Farm

The approach to the farm is already part of the Conservation Area. Lawn Farm may have been the original estate farm to Holt Hall and there may have been a mill here. The surviving farmhouse dates from the late seventeenth century. It is considered to contribute positively to the Glaven Valley's special interest and merit inclusion in the Conservation Area.

S: Woodland on the edge of the Holt Hall estate

Most of the woodland in this block is included but there are two small areas that are not and it is therefore proposed to include them in the Glaven Valley Conservation Area for completeness.

T: Holt

An area of modern housing of low architectural quality is proposed for removal from both the Glaven Valley and Holt Conservation Areas.







4 Character Assessmer 5 Heritag

6 Vulnerabilities Opportunities



Further Informatio





U: Holt

An area of modern housing of average quality is proposed for removal from the Glaven Valley Conservation Area as it does not contribute to the character of the Conservation Area. Pereer's Farm is historic and relates to the agricultural character of the Glaven Valley so will be retained in the Glaven Valley Conservation Area

V: Holt

An area of modern housing of average quality is proposed for removal from the Glaven Valley Conservation Area as it does not contribute to the character of the Conservation Area.

W: Holt

An area of modern housing of average quality is proposed for removal from the Glaven Valley and Conservation Area.







X: Lodge Farm, Holt

Part of Lodge Farm is currently included within the Glaven Valley Conservation Area, while some of its farm buildings to the north are not included in either the Glaven Valley or Holt Conservation Areas. It is proposed to include these in the Glaven Valley Conservation Area, as they relate to the agricultural use of the landscape surrounding the town. Two fields to the south of Holt are also proposed for inclusion to give a buffer to the edge of the Glaven Valley Conservation Area.





2 Summar Special I



4 Character

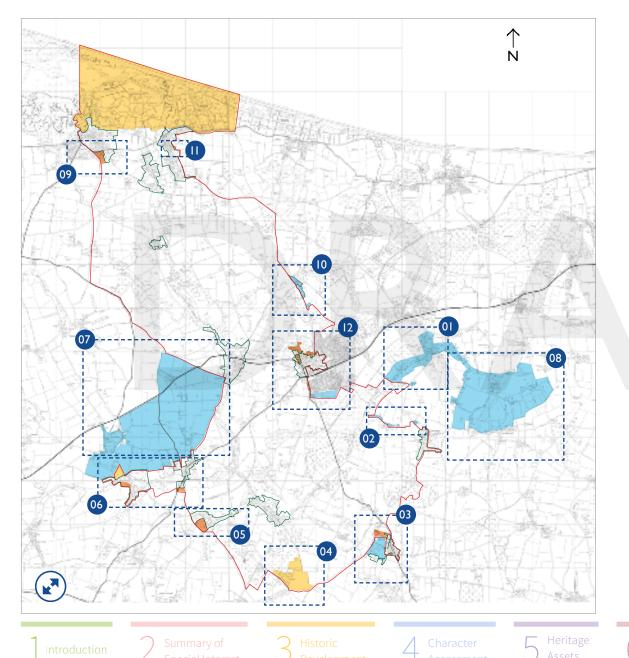
5 Herita

6 Vulnerabili Opportuni



Further Informatic





KEY

- Current Conservation Area Boundary
- Village Conservation Area Boundaries
- Proposed Exclusion from Conservation Area Boundary
- Proposed for Exclusion in November 2022 but retained in response to public consultation
- Proposed Inclusion in the Conservation Area Boundary
- A Selbrigg Pond
- B Baconsthorpe Castle
- C Red House
- D Hempstead Hall
- E Green Farm
- F Modern Housing North of Edgefield
- G Modern Housing South of Edgefield
- H Fields and Old Rectory West of Edgefield
- Stody

J Stody

- K Partial Field South of Thornage
- L Partial Fields South of Brinton
- M Fields North of Brinton
- N Breck Farm
- O Valley Farm and Sharrington
- P Saxlingham Road
- Q Car Park East of Cley
- R Lawn Farm
- S Woodland on the Edge of the Holt Hall Estate
- T Holt
- U Holt
- V Holt
- W Holt

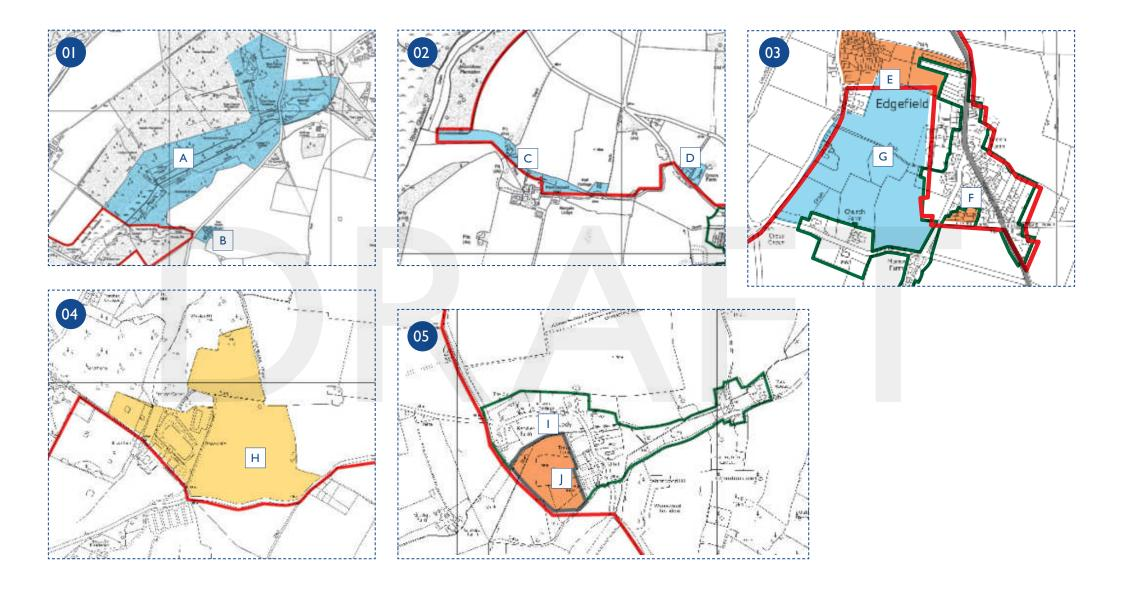
Management

X Lodge Farm, Holt

Boundary Review Plan © North Norfolk District Council. Reproduced by permission of Ordnance Survey © Crown copyright and database right [2009]. All rights reserved. Ordnance Survey Licence number 100018623. This plan is not to scale.



Contents Appendices Back



Introduction

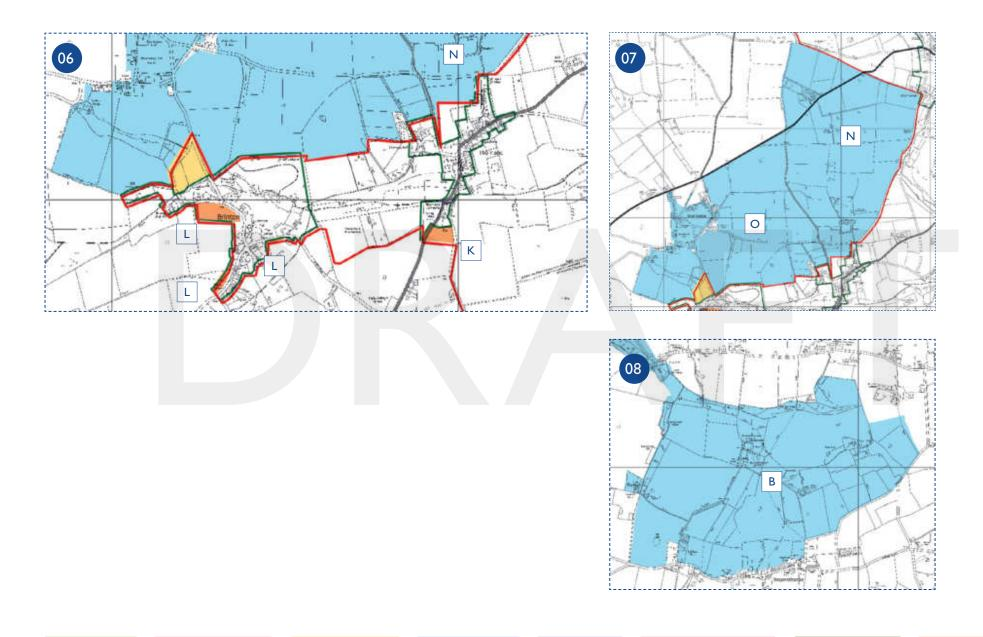
2 Summary of Special Interest

3 Historic Development 4 Character Assessment 5 Heritag

6 Vulnerabilities Opportunities 7 Management Plan



Contents Appendices Back





2 Summary of Special Interest

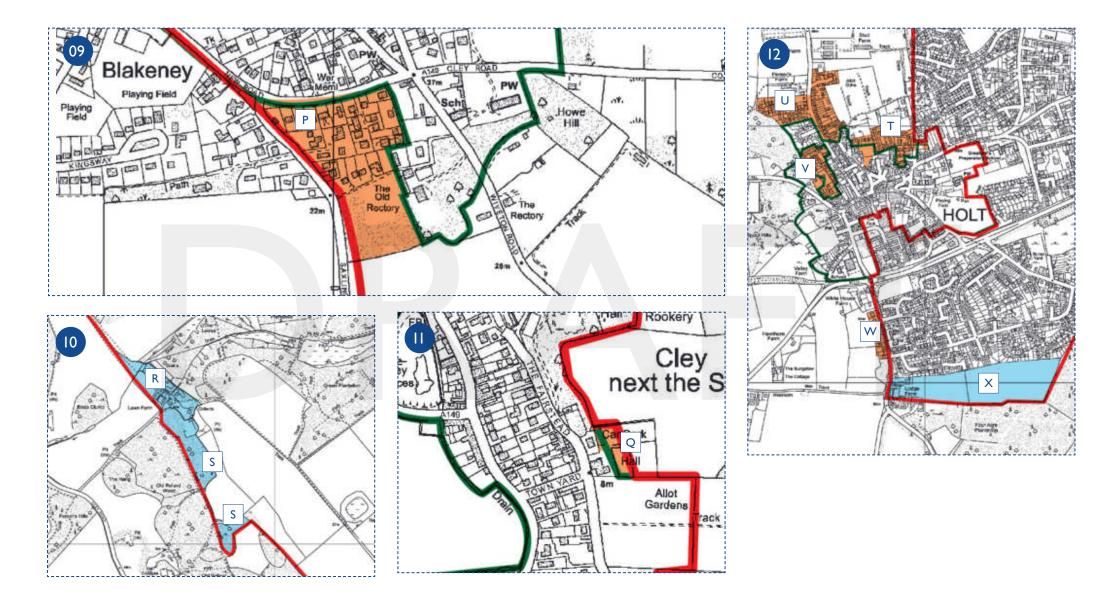


4 Character Assessment 5 Heritage Assets 6 Vulnerabilities and Opportunities











2 Summary of Special Interest

3 Historic Development 4 Character Assessment 5 Herita

Opportunities





Section 8

Further Information

Details on researching your building, guidance documentation, next steps and contacts.

Contents Appendices Back



2 Summa





5 Herita Assets 6 Vulnerabilities Opportunities







8 Further Information



RESEARCHING THE HISTORY OF A BUILDING OR SITE

Before proposing any change, it is important to understand the significance of a building or site. This will require research into historical development. Some useful places to start your search are detailed below.

- **The National Heritage List for England**, to find out whether your building is listed.
- The Norfolk Heritage Centre at the Norfolk and Norwich Millennium Library.
- The Blakeney Area Historical Society, who run a History Centre containing documents on local history.
- The Norfolk Records Office. You can search their catalogue online before you visit or request research to be carried out on your behalf.

- Norfolk Heritage Explorer, the Heritage Environment Record for the county.
- Holt Library. Interlibrary loans mean that you can always borrow books from other libraries if necessary.
- The National Archives. These are located at Kew, London, but the catalogue can be searched online.
- British Newspaper Archive Online, which can often be a useful source of local history information.
- National Library of Scotland, which allows you to view numerous historic plans online.
- England's Places (Historic England), a digitalised collection of images from Historic England's archive.

PLANNING ADVICE

If you need further advice on buildings in conservation areas, design guidance and planning permissions, visit the Heritage and Design pages of North Norfolk District Council's website, <u>https://www.northnorfolk.gov.uk/</u> <u>section/planning/heritage-design/</u> or contact the Planning Department: <u>planning@north-norfolk.gov.uk</u>

ADVICE ON CONSERVATION BEST PRACTICE

Historic England's website contains a range of advice and guidance, such as *Conservation Principles: Policies and Guidance* and guides on understanding heritage value, setting and views, to specific guides on types of repairs or types of buildings. This information can largely be found in the advice area of the website. <u>https://historicengland.org.uk/advice/</u>

FINDING A CONSERVATION ARCHITECT, CONSULTANT OR CONTRACTOR

When undertaking work to an historic building it is important to employ contractors who have worked with them before and understand what would be appropriate in terms of change. There are several organisations that maintain lists of experienced conservation and heritage professionals from architects and surveyors to leadworkers and roofers. The following are databases of consultants who have a proven track record of working with historic buildings:

- The Institute of Historic Building Conservation (IHBC), who have a database of accredited practitioners.
- Royal Institute for British Architects (RIBA) list of conservation architects.
- The Register of Architects Accredited in Building Conservation (AABC).

Introduction

2 Summary Special Ir



4 Character

Heritage

VulnerabilitiesOpportunities





Contents Appendices 🖓 Back

TRACKING OR COMMENTING ON PLANNING APPLICATIONS

If you or a neighbour submits a planning application, there will be a period when members of the public can comment on the application. This can be done electronically online via the Council's Planning website: <u>https://idoxpa.north-norfolk.gov.uk/</u><u>onlineapplications/</u>

If you are planning works to your own property, it can be useful to check the planning applications that have been approved for similar works in the village to understand what might be acceptable.

It may also be useful to review the planning history for your own site to find out what changes may have been made to your property prior to your ownership. Note that the council only holds planning application records online for recent years. For older applications please contact the planning department (planning@ north-norfolk.gov.uk) for details of how to access the documentation.

COMMUNITY ACTION

The Government recognises that local communities care about the places where they live and, in light of this, has developed neighbourhood plans as a tool for local communities to shape the future of their built environment. These are documents that are created by the local community to sit alongside the local Council's planning policies to provide planning policies that are specific to that area. It acts as guidance for anyone wanting to make change to that place and for those who are assessing proposals for change.

Introduction

2 Summary Special In 3 Histori Develo 4 Cha

5 Herita

6 Vulnera

d 7 Ma Pla







Contents Appendices Back

Contents

- <u>A</u> <u>Endnotes and Bibliography</u>
- <u>B</u> <u>Glossary of Terms</u>
- <u>C</u> <u>Audit of Heritage Assets</u>
- <u>D</u> <u>Historic Buildings that are not</u> <u>Prominent from Pubic Roads and</u> <u>Footpaths</u>
- <u>D</u> <u>Full Size Plans</u>

Introduction

2 Summa Specia



4 Charact

5 Herita Assets Opportunities







Appendix A



Endnotes and Bibliography





2 Summary of Special Interest

3 Histo

4 Chara Asses

5 Heri Asse 6 Vulnerabilities Opportunities 7 Management Plan



ENDNOTES

- 01 Section 69 (1), *Planning (Listed Buildings & Conservation Areas) Act* 1990
- 02 Section 71 (1), *Planning (Listed Buildings & Conservation Areas) Act* 1990.
- 03 Section 71 (2) and (3), *Planning (Listed Buildings & Conservation Areas) Act* 1990.
- 04 See Appendix B for details in the Audit of Heritage Assets.
- 05 Cozens-Hardy, Basil, 'The Glaven Valley', Norfolk Archaeology, DATE, p.491
- 06 James, Albone, Sarah Massey and Sophie Tremlett, The Archaeology of Norfolk's Coastal Zone, Norfolk Landscape Archaeology, 2007, p.14
- 07 Cozens-Hardy, Basil, 'The Glaven Valley', *Norfolk Archaeology*, DATE, p.491 and 496
- 08 <u>https://historicengland.org.uk/listing/the-list/list-entry/1017672</u>, accessed 23/10/18
- 09 Jonathan Hooton, *The Glaven Ports: A maritime history of Blakeney, Cley and Wiveton in North Norfolk*, p. 28.

- 10 James Albone, Sarah Massey and Sophie Tremlett, The Archaeology of Norfolk's Coastal Zone, Norfolk Landscape Archaeology, 2007, p.14
- 11 Hooton, p. 61 and *Wiveton Draft Conservation Area Appraisal*, p. 4.
- 12 Schmoelz, Michael, 'Pilgrimage in medieval East Anglia: A regional survey of the shrines and pilgrimages of Norfolk and Suffolk', 2017, pp18-37.
- 13 The Gough Map can be viewed here: <u>http://www.goughmap.org/map/</u>
- 14 Hooton, The Glaven Ports, p. 92.
- 15 Pevsner, 382.
- 16 Len Bartram. Hunworth and Stody: The Millennium, A Souvenir Booklet,2.
- 17 See Appendix B for details in the Audit of Heritage Assets.
- 18 Len Bartram. Hunworth and Stody: The Millennium, A Souvenir Booklet, 30.
- 19 Pevsner 382
- 20 Holt-Wilson, The Glaven River Catchment links between geodiversity and landscape, 2014, p.13
- 21 <u>http://www.norfolkmills.co.uk/Watermills/</u> <u>hempstead.html</u>, accessed 24/10/18

- 22 <u>http://www.norfolkmills.co.uk/Watermills/</u> <u>thornage.html</u>, accessed 24/10/18
- 23 <u>http://www.norfolkmills.co.uk/Watermills/</u> <u>letheringsett.html</u>, accessed 24/10/18
- 24 Holt-Wilson, p.5
- 25 Hempstead Hall Watermill, <u>http://www.</u> norfolkmills.co.uk/Watermills/hempstead-hall.html
- 26 Norfolk Heritage Explorer, 'Windmills,' http://www.heritage.norfolk.gov.uk/mapselection?queryGUID=04b01fa8-f022-48c7-86a3-78f8ef380af2&BBOX=547386,278565,65 3409,344116&CRS=EPSG:27700&count=685& ck_MONS=true&ck_MON=false
- 27 Pevsner, p.454
- 28 <u>http://www.norfolkmills.co.uk/Watermills/</u> <u>hempstead.html</u>, accessed 24/10/18
- 29 <u>http://www.norfolkmills.co.uk/Watermills/</u> <u>thornage.html</u>, accessed 24/10/18
- 30 <u>http://www.norfolkmills.co.uk/Watermills/</u> glandford.html, accessed 24/10/18
- 31 A rocky or shallow part of a stream where the water flows brokenly. <u>https://www.google.co.uk/</u><u>search?q=Dictionary</u>, accessed 25/10/18

2 Sumr

t Jeve

4 Charact

5 Herita

Vulnerabilities a Opportunities







32 Holt-Wilson, 2014, p.5

- 33 Len Bartram. Hunworth and Stody, p.2
- 34 Holt-Wilson, *The Glaven River Catchment links* between geodiversity and landscape, 2014, p.1
- 35 North Norfolk District Council and Land Use Consultants, North Norfolk Landscape Character Assessment, November 2018, p.14. https:// www.north-norfolk.gov.uk/media/4720/northnorfolklandscapecharacter-assessment-2018final-draftspd.pdf
- 36 Holt-Wilson, 2014, p.15.
- 37 DRAFT North Norfolk Landscape Character Assessment, May 2018, p.9
- 38 Wiveton Downs SSSI Citation, <u>https://</u> <u>designatedsites.naturalengland.org.uk/</u> <u>PDFsForWeb/Citation/1002122.pdf</u>
- 39 Holt Lowes SSSI Citation, <u>https://designatedsites.</u> <u>naturalengland.org.uk/PDFsForWeb/</u> <u>Citation/1002710.pdf</u>
- 40 <u>http://www.glavenvalleychurches.org.uk/index.</u> <u>php/glandford-parish/glandford-history/</u>, accessed 25/10/18

- 41 <u>http://www.heritage.norfolk.gov.uk/record-</u> <u>details?TNF1675-Parish-Summary-Thornage-</u> <u>(Parish-Summary</u>), accessed 23/10/18
- 42 https://historicengland.org.uk/listing/the-list/listentry/1017672, accessed 23/10/18
- 43 <u>http://www.norfolkmills.co.uk/Watermills/</u> <u>hempstead.html</u>, accessed 23/10/18
- 44 <u>http://www.heritage.norfolk.gov.uk/record-</u> <u>details?mnf6526</u>, accessed 23/10/18
- 45 <u>https://www.stodyestate.co.uk/gardenhistory</u>, accessed 23/10/18
- 46 Stody Estate, Residential properties, <u>https://www.stodyestate.co.uk/residential</u>, accessed 2/2/21.
- 47 Historic England, Local Heritage Listing (2016)
- 48 Kelly Powell, 2014, 'Prehistoric Activity in the Glaven Catchment' in The River Glaven: A State of the Environment Report, Norfolk Biodiversity Information Service, p28. Available at: https://norfolkriverstrust.org/wp-content/ uploads/2019/02/River-Glaven-State-of-the-Environment-Report.pdf Last accessed 3rd February 2021

- 49 Norfolk Heritage Explorer: 'Mesolithic Norfolk' http://www.heritage.norfolk.gov.uk/recorddetails?TNF2352. Last Accessed 5th February 2021
- 50 Powell, 2014, p28
- 51 DRAFT North Norfolk Landscape Character Assessment, May 2018, p.9
- 52 North Norfolk Coast AONB Climate Change Action Plan, p.10, <u>http://www.norfolkcoastaonb.org.uk/</u> <u>mediaps/pdfuploads/pd004256.pdf</u>, accessed 2 March 2018.
- 53 Holt-Wilson, 2014, p.8





4 Cha

5 Heritag Assets 6 Vulnerabiliti Opportunitio







ARCHIVE MATERIAL

NORFOLK RECORD OFFICE Maps: BL49/1: 1769 survey of Blakeney

MC 2443/3: Cnineteenth Map of Cley

C/SCA2/72: Cley next the Sea and Wiveton Inclosure Act map

DN/TA 445: Tithe Map of Cley, 1841

DN/TA 111: Tithe Map of Glandford, 1838-39 DN/TA 230: Tithe Map of Thornage, 1840 DN/TA 370: Tithe Map of Hunworth, 1838 DN/TA 323: Tithe Map of Stody, 1840 DN/TA 494: Tithe Map of Holt, 1839 DN/TA 912: Tithe Map of Edgefield, 1845 C/Sca2/39: Award and Map, 1820 and 1824 C/Sca2/72: Award and Map, 1821 and 1824 FX 250/ 1+2: 1672? Map of Morston MS 4541: Tithe map of Morston

NRS 21385: James Corbridge, Survey of the estate of Robert Britiffe Esq being in the parishes of Hunworth, Studday, Holt, Thornage, Birningham in Norfolk, 1726

NORFOLK HERITAGE CENTRE Maps: 1835 Map of Cley and Blakeney by H.R. Palmer

Map of Blakeney by Captain G. Collins, c.1774

C 9111.4261 Faden Map of Norfolk

Photographs: BLA/B 5924: Guildhall BLA/O 30113: Aerial view BLA/E 18306: Blakeney Church BLA/B 5853: C14th Guildhall BLA/B 5255: Old Guildhall BLA/HIG 18665: The High Street BLA/HIG 26279: The High Street BLA/HIG 19112: The High Street No reference, Blakeney Harbour taken by Cliff Temple, 1950s

BLA/R 18455: Quay

BLA/R 18470: Quay

BLA/R 5253: Blakeney Straithe

BLA/R 6157: Quay

No reference, Blakeney post office corner and main street, Frith

C/CLE 25723: Cley Channel

C/CLE 25721: Street in Cley

C/CLE 25722: Street in Cley

C/CLE 3554: Cley Church

C/CLE 5544: Church, South transept

C/CLE 5521: Church, North transept

C/CLE 17634: Street in Cley

C/CLE NS 2975: High Street

C/CLE 23650: Street in Cley

C/CLE (no reference): View of Cley Mill (N. Taylor photographer, 1975)

Introduction

2 Summary Special Int rest 3 De

4 Chara Asses 5 Heritage Assets Vulnerabilities a Opportunities

7 Managemer Plan







C/CLE (no reference): View across Cley Marshes (1974)

C/CLE 7079: Cley flood 1953

C/CLE 12224: Cley Nature Reserve

C/CLE 12092: Aerial view of Cley and surrounds

C/CLE 30110: Aerial view of Cley

C/CLE 7084: Cley flood

C/CLE 5525: Fishmonger's Arms

C/CLE 5254: Old gateway from chapel now in High Street

C WIV 13628: Photograph of illustration of Wiveton Bridge

C/WIV 29673: Wiveton Bridge

C/WIV 5252: Wiveton Church

C/WIV NS 4529: Wiveton Church from Cley

C/MOR 9159: All Saints Church

SECONDARY SOURCES

L. Bartram, Hunworth & Stody: *The Millennium Souvenir Booklet* (2000)

Blakeney History Group, *Blakeney in the eighteenth century* (Blakeney, 1991)

Blomefield Francis, "Holt hundred: Stody," in An Essay Towards A Topographical History of the County of Norfolk: Volume 9, (London: W Miller, 1808), 438-442. British History Online, accessed August 23, 2018, <u>http://www.british-history.ac.uk/topographical-hist-norfolk/vol9/pp438-442</u>.

P. Brooks, *Have you heard about Blakeney?* (Blakeney, 1981)

B. Cozens-Hardy, 'The Glaven Valley', in *Norfolk Archaeology*, vol. XXXIII

B. Cozens-Hardy, *The History of Letheringsett in the County of Norfolk* (1957)

D. W. Durst, *Letheringsett: The industrial history of a Norfolk village* (2013)

J. Hooton, *The Maritime Trade and Decline of the Port of Blakeney and Cley, 1500-1900* (Norwich, 1973)

J. Hooton, The Glaven Ports: A maritime history of Blakeney, Cley and Wiveton in North Norfolk (1996)

F. Meeres, The North Norfolk Coast (2010)

T. Palmer, A day out in Blakeney with Morston, Cley, Weybourne and Holt

N. Pevsner, The Buildings of England: Norfolk I, Norwich and North-East (1997)

G.R. Sayers, A brief history of Blakeney (197?)

F. Stephenson, The Story of Blakeney (Blakeney, 1970)

S. Whittley, Cley: seasons to be cheerful (2015)

CONSERVATION AREA APPRAISALS

Blakeney (2019): <u>https://www.north-norfolk.gov.uk/</u> media/5266/caa_blakeney.pdf

Brinton: <u>https://www.north-norfolk.gov.uk/</u> media/8082/caa_brinton.pdf

Cley-next-the-Sea (2019): <u>https://www.north-norfolk.</u> gov.uk/media/5267/caa_cley.pdf

Glandford (2021): <u>https://www.north-norfolk.gov.uk/</u> media/7098/caa_glandford.pdf

Hempstead (2021): <u>https://www.north-norfolk.gov.uk/</u> media/7099/caa_hempstead.pdf

Introduction

2 Summ Specia est 3 Histo

4 Charact Assessr 5 Heritage Assets Vulnerabilities a Opportunities







Holt (2021): <u>https://www.north-norfolk.gov.uk/</u> media/1455/caa_holt.pdf

Hunworth: <u>https://www.north-norfolk.gov.uk/</u> media/8083/caa_hunworth.pdf

Letheringsett with Little Thornage (2021): <u>https://www.</u> north-norfolk.gov.uk/media/7100/caa_letheringsett. pdf

Stody: <u>https://www.north-norfolk.gov.uk/media/8086/</u> caa_stody.pdf

Thornage: <u>https://www.north-norfolk.gov.uk/</u> media/8087/caa_thornage.pdf

Wiveton (2019): <u>https://www.north-norfolk.gov.uk/</u> media/5269/caa_wiveton.pdf

PAST REPORTS

Blakeney Village Design Statement: the supplementary design statement (1998)

Blakeney Draft Conservation Area Appraisal (2008)

Cley Conservation Area form and character description (1998)

Morston: Village Design Statement, prepared as supplementary planning guidance to the North Norfolk Local Plan (December 2005)

Morston Draft Conservation Area Appraisal

Morston Conservation Area: form and character description (1997)

Wiveton Draft Conservation Area Appraisal

WEBSITES

An Assessment on the effects of conservation areas on value (May 2012) Gabriel M Ahfeldt, Nancy Holman, Nicolai Wendland. <u>https://historicengland.org.uk/</u> <u>research/current/social-and-economicresearch/valueand-impact-of-heritage/valueconservation-areas/</u>

Historic England list entry, <u>https://www.</u> <u>historicengland.org.uk/listing/the-list/map-</u> <u>search?clearresults=true</u>

History of the Blickling Estate, <u>https://www.</u> <u>nationaltrust.org.uk/blickling-estate/features/history-</u> <u>of-the-blickling-estate</u>, accessed 31.08.2018

Norfolk Heritage Explorer, <u>http://www.heritage.norfolk.</u> gov.uk/

LEGISLATION

Ancient Monuments and Archaeological Areas Act 1979

Section 69 (1), *Planning (Listed Buildings & Conservation Areas) Act* 1990

Section 71 (1, 2, 3), *Planning (Listed Buildings & Conservation Areas) Act* 1990

Section 16, National Planning Policy Framework 2019

HISTORIC ENGLAND GUIDANCE

Historic England Advice Note 1: Conservation Area Appraisal, Designation and Management (2019). https://historicengland.org.uk/images-books/ publications/conservation-area-appraisal-designationmanagement-advice-note-1/heag-268-conservationarea-appraisal-designation-management/

Historic England Advice Note 7: Local Heritage Listing: Identifying and Conserving Local Heritage (2021). <u>https://historicengland.org.uk/images-books/</u> <u>publications/local-heritage-listing-advice-note-7/</u> heag301-local-heritage-listing/

Historic England Advice Note 12: Statements of Heritage Significance: Analysing Significance in Heritage Assets (2019). <u>https://historicengland.org.</u> <u>uk/images-books/publications/statements-heritagesignificance-advice-note-12/heag279-statementsheritage-significance/</u>

Introduction

2 Summ

est 3 [

4 Chara Asses 5 Herita Assets 6 Vulnerabilities Opportunities

7 Manageme Plan Further Informatic



Appendix B

Glossary of Terms

Introduction

2 Summary of Special Interest



4 Chara Asses 5

Heritage Assets Vulnerabilities aOpportunities







B Glossary of Terms

Alteration

Work intended to change the function or appearance of a place (HE, Conservation Principles, 2008, 71).

Conservation Area

'An area of special architectural or historic interest, the character or appearance of which it is desirable to preserve or enhance', designated under what is now s69 of the Planning (Listed Buildings and Conservation Areas) Act 1990 (HE, Conservation Principles, 2008, 71).

Conservation

The process of maintaining and managing change to a heritage asset in a way that sustains and, where appropriate, enhances its significance (NPPF, 2018, 65). The process of managing change to a significant place in its setting in ways that will best sustain its heritage values, while recognising opportunities to reveal or reinforce those values for present and future generations (HE, Conservation Principles, 2008, 71).

Designated heritage asset

A World Heritage Site, Scheduled Monument, Listed Building, Protected Wreck Site, Registered Park and Garden, Registered Battlefield or Conservation Area designated under the relevant legislation (NPPF, 2018, 66).

<u>Heritage asset</u>

A building, monument, site, place, area or landscape identified as having a degree of significance meriting consideration in planning decisions, because of its heritage interest. It includes designated heritage assets and assets identified by the local planning authority (including local listing) (NPPF, 2018, 67).

Historic environment

All aspects of the environment resulting from the interaction between people and places through time, including all surviving physical remains of past human activity, whether visible, buried or submerged, and landscaped and planted or managed flora (NPPF, 2018, 67).

<u>Preserve</u>

To keep safe from harm (HE, Conservation Principles, 2008, 72).

<u>Renewal</u>

Comprehensive dismantling and replacement of an element of a place, in the case of structures normally reincorporating sound units (HE, Conservation Principles, 2008, 72).

<u>Repair</u>

Work beyond the scope of maintenance, to remedy defects caused by decay, damage or use, including minor adaptation to achieve a sustainable outcome, but not involving restoration or alteration (HE, Conservation Principles, 2008, 72).

Restoration

To return a place to a known earlier state, on the basis of compelling evidence, without conjecture (HE, Conservation Principles, 2008, 72).

<u>Reversible</u>

Capable of being reversed so that the previous state is restored (HE, Conservation Principles, 2008, 72).

Setting of a heritage asset

The surroundings in which a heritage asset is experienced. Its extent is not fixed and may change as the asset and its surroundings evolve. Elements of a setting may make a positive or negative contribution to the significance of an asset, may affect the ability to appreciate that significance or may be neutral (NPPF, 2018, 71). The surroundings in which a place is experienced, its local context, embracing present and past relationships to the adjacent landscape (HE, Conservation Principles, 2008, 72).

Significance (for heritage policy)

The value of a heritage asset to this and future generations because of its heritage interest. The interest may be archaeological, architectural, artistic or historic. Significance derives not only from a heritage asset's physical presence, but also from its setting. For World Heritage Sites, the cultural value described within each site's Statement of Outstanding Universal Value forms part of its significance (NPPF, 2018, 71). The sum of the cultural and natural heritage values of a place, often set out in a statement of significance (HE, Conservation Principles, 2008, 72).

<u>Value</u>

An aspect of worth or importance, here attached by people to qualities of places (HE, Conservation Principles, 2008, 72).

Introduction

2 Sun

3 Histo Devel 4 Character Assessm Heritage
Assets

Vulnerabilities a Opportunities





145



Appendix C

Audit of Heritage Assets

Identification of all the designated and adopted locally listed heritage assets within the Conservation Area.





2 Summar

_{st} З н

4 Chara

5 Herita

6 Vulnerabilities Opportunities 7 Management Plan







This Heritage Asset Audit provides brief entries on all the designated heritage assets and the locally listed buildings in the Glaven valley Conservation Area. It is organised alphabetically by parish. Within each parish's section, the heritage assets that are only in the Glaven Valley are listed first and are followed by the parish's heritage assets that are also included in the village conservation area.

List of Parishes - click on the name to be taken to the relevant page:

- Baconsthorpe
- Cley-Next-The-Sea
- Edgefield
- Hempstead
- Holt
- Hunworth
- Letheringsett with Glandford
- Sharrington
- Stody
- Thornage
- Wiveton

BACONSTHORPE

| Address / Building Name | Baconsthorpe Castle moated site with fortified house, gatehouse, courtyards and formal gardens |
|----------------------------|---|
| Parish | Baconsthorpe |
| Status | Scheduled Monument |
| List Entry Link | <u>https://historicengland. org.uk/listing/the-list/list- entry/1013093</u> |
| Brief History | House built in the mid-late C15, altered in the early C17 and many of the buildings were demolished in mid-C17. |
| Brief Description | Moated site with the remains of a fine fortified house built by the Heydon family. The site includes a mere and associated earthworks, an outer gatehouse, courtyards and earthwork remains of formal gardens. |

| Address / Building Name | Remains of Baconsthorpe Castle |
|----------------------------|---|
| Parish | Baconsthorpe |
| Status | Grade I |
| List Entry Link | <u>https://historicengland.</u> org.uk/listing/the-list/list- entry/1049845 |
| Brief History | House built in the mid-late C15, altered in C16 before demolition in mid-C17 |
| Brief Description | Ruins of castle of flint with brick. Square court with three storey roofless gatehouse and roofless remains of two storey east range. |



| Address / Building Name | Remains of Baconsthorpe Hall 80m South of Baconsthorpe Castle |
|----------------------------|---|
| Parish | Baconsthorpe |
| Status | Grade II |
| List Entry Link | https://historicengland. org.uk/listing/the-list/list- entry/1049846 |
| Brief History | Built in C16 as outer gatehouse to the CAstle, converted to a house in late C16 or early C17, altered C19. |
| Brief Description | Roofless remains of outer gatehouse of galletted flint. Two or the three original bays survive; turret to right gable, |

| | Address / Building Name | Barn at Hall Farm circa 35m west of Baconsthorpe Hall |
|---|----------------------------|---|
| | Parish | Baconsthorpe |
| | Status | Grade II |
| l | List Entry Link | <u>https://historicengland.</u> org.uk/listing/the-list/list- entry/1373486?section=official- list-entry |
| | Brief History | C16 with lateralterations |
| | Brief Description | Stone dressed flint barn of six steads. Pantile roof. |



| Address / Building Name | Breck Farmhouse and barn |
|----------------------------|---|
| Parish | Baconsthorpe |
| Status | Proposed Local Listing |
| List Entry Link | N/A |
| Brief History | Buildings are indicated on Faden's 1797 map of Norfolk and the buildings included for local listing appear on the 1882 OS map. |
| Brief Description | Flint and brick, single range farmhouse with central gable, two chimneystacks and a pantile roof. The barn has a large pantile roof and was part of a larger complex of historic |

partly octagonal with a stone cupola.

farm buildings that has since been partially rebuilt.







BACONSTHORPE: ALSO INCLUDED IN THE BACONSTHORPE CONSERVATION AREA

CHURCH LANE/PLUMSTEAD ROAD

| Church of St Mary |
|---|
| Church Lane/Plumstead Road |
| Grade II* |
| <u>https://historicengland.</u> org.uk/listing/the-list/list- entry/1049847 |
| Medieval parish church, restored 1868. |
| Flint with stone dressings, lead roof. West tower, nave, chancel, north and south aisles, north porch. |
| |

| Address / Building Name | The Manor House |
|----------------------------|---|
| Street-by-Street Area | Church Lane/Plumstead Road |
| Status | Grade II* |
| List Entry Link | <u>https://historicengland.</u> org.uk/listing/the-list/list- entry/1049848 |
| Brief History | Early eighteenth century house built on a sixteenth century core. |
| Brief Description | Brick, black glazed pantiles to shallow pitched hipped roof. Main façade to west, symmetrical brick plinth, rusticated quoins and window surrounds, platbands above and below first floor windows. Main door flanked by fluted columns with coat of arms above of the Newman family. |

| Address / Building Name | Left and Right Gate piers and attached to Splayed Garden wall |
|----------------------------|--|
| Street-by-Street Area | Church Lane/Plumstead Road |
| Status | Grade II |
| List Entry Link | https://historicengland. org.uk/listing/the-list/list- entry/1373488 and https://historicengland. org.uk/listing/the-list/list- entry/1049849 |
| Brief History | Eighteenth century gate piers at entrance of Manor House. |
| Brief Description | Square, in rendered brick having recessed semi-circular headed panels to faces; square stone cap with cyma recta of classical leaf moulding, pier surmounted by stone griffin's head erased (the crest of the Newman family who held the manor late seventeenth/ early eighteenth century). Low curved brick wall with stone cap attached to right. |
| | shife o |







Contents Appendices Back

BACONSTHORPE: ALSO INCLUDED IN THE BACONSTHORPE CONSERVATION AREA

CHURCH LANE/PLUMSTEAD ROAD (CONT.)

| Address / Building Name | The Old School |
|----------------------------|--|
| Street-by-Street Area | Church Lane/Plumstead Road |
| Status | Grade II |
| List Entry Link | <u>https://historicengland.</u> org.uk/listing/the-list/list- entry/1049850 |
| Brief History | Former school, now village hall, dated 1816. |
| Brief Description | Pebble flint with brick dressings; hipped roof, corrugated tiles to front, black glazed pantiles to sides, pantiles to rear. Three bays with outshuts to rear. South front with chamfered brick cap to flint plinth, dentil cornice, axial stack to right. Inscription '1816 National School' within third pediment. |

| Address / Building Name | The Rectory |
|----------------------------|---|
| Street-by-Street Area | Church Lane/Plumstead Road |
| Status | Proposed Locally Listed |
| List Entry Link | N/A |
| Brief History | Late-18th or early-19th century |
| Brief Description | Three storeys in red and gault brick, with a stone parapet an, a slate roof. Timber sash windows, a Classical architrave frames the painted timber panelled front door. Proposed for local listing for its link with the church, its elegant appearance and as one of the larger, grander buildings in the |

MANOR FARM HOUSE

| Address / Building Name | Manor House Farmhouse |
|----------------------------|---|
| Street-by-Street Area | Church Lane/Plumstead Road |
| Status | Grade II |
| List Entry Link | <u>https://historicengland.</u> org.uk/listing/the-list/list- entry/1373487 |
| Brief History | Eighteenth century façade on earlier core dated 1635. |
| Brief Description | Brick, black glazed pantiles and pantiles. Two phases now under a continuous roof. Two storeys plus attic. Nineteenth century door and windows. |





Conservation Area.



BACONSTHORPE: ALSO INCLUDED IN THE BACONSTHORPE CONSERVATION AREA

THE STREET (1)

| Address / Building Name | Pitt Farm and barns to the rear |
|----------------------------|---|
| Street-by-Street Area | The Street |
| Status | Proposed Locally Listed |
| List Entry Link | N/A |
| Brief History | Sixteenth to seventeenth century house, with large flint and timber barns. Anecdotally has a connection with Anne Boleyn. |
| Brief Description | Red brick house with steep dutch gable hipped roof. Small casement windows. Window to rear looks to be sixteenth century. Proposed for local listing because of its considerable age, the impressive size of historic barns to the rear of the house, and the potential historic connection to Anne Boleyn. It is unusual that a building of this age is not nationally listed. |



THE STREET (2)

| Address / Building Name | The White House |
|----------------------------|---|
| Street-by-Street Area | The Street (2) |
| Status | Grade II |
| List Entry Link | https://historicengland. org.uk/listing/the-list/list- entry/1373489 |
| Brief History | Eighteenth century house at right angles to the street. |
| Brief Description | Rendered, black glazed pantiles, unglazed to right. Three bays, two storeys. Gable parapets on shaped kneelers, end internal stacks in gault brick each with projecting base and oversailing cap having two yellow chimney pots with hexagonal cups. |



THE STREET (3)

| Address / Building Name | Wesleyan Chapel |
|----------------------------|---|
| Street-by-Street Area | The Street (3) |
| Status | Proposed Locally Listed |
| List Entry Link | N/A |
| Brief History | 1844 |
| Brief Description | Former Wesleyan Chapel now converted to residential. Pebble flint with gault brick dressings. Arched windows and door to north end are distinctive. Name and date plaque on north elevation. Proposed for local |

| Address / Building Name | Ash Tree Farm |
|----------------------------|---|
| Street-by-Street Area | The Street |
| Status | Proposed Locally Listed |
| List Entry Link | N/A |
| Brief History | Pre-eighteenth century. |
| Brief Description | Red brick house with red brick dressings and pantile roof. Proposed for local listing because of its elegant symmetrical façade, good quality doors and windows, and as one of the larger and better quality farmhouses within the village. |

Contents Appendices Back



150

elevation. Proposed for local listing for its distinctive design, its demonstration of the popularity of Methodism in the area and as a former communal building.





CLEY-NEXT-THE-SEA

| Address / Building Name | Swan Lodge, Holt Road, Cley NR25 7EA |
|----------------------------|--|
| Parish | Cley-next-the-Sea |
| Status | Proposed Local Listing |
| List Entry Link | N/A |
| Brief History | Pre-1886 |
| Brief Description | Red brick lodge house with slate roof. Glimpsed views |

| Address / Building Name | Swan Lodge Barn |
|----------------------------|--|
| Parish | Cley-next-the-Sea |
| Status | Proposed Local Listing |
| List Entry Link | N/A |
| Brief History | Pre-1886 |
| Brief Description | Large, converted flint barn with red brick dressings and catslide roof of red clay pantiles. Visible |

| Address / Building Name | Swan Cottage |
|----------------------------|--|
| Parish | Cley-next-the-Sea |
| Status | Proposed Local Listing |
| List Entry Link | N/A |
| Brief History | Pre-1886 |
| Brief Description | Cottage of cobble flints with red brick dressings and iron windows. Very visible |







| Address / Building Name | Five Bowl Barrows north-east of Swan Lodge |
|----------------------------|---|
| Parish | Cley-next-the-Sea |
| Status | 4 Scheduled Monuments |
| List Entry Link | <u>https://historicengland.</u> org.uk/listing/the-list/list- entry/1013559 |
| | https://historicengland. org.uk/listing/the-list/list- entry/1013562 |
| | <u>https://historicengland.</u> org.uk/listing/the-list/list- entry/1013560 |
| | <u>https://historicengland.</u> org.uk/listing/the-list/list- entry/1013561 |
| Brief History | Late Neolithis to Late Bronze Age (typically 2400-1500 BC) |
| Brief Description | Five bowl barrows that are funerary monuments comprising earthen mounds containing burials. Each |

containing burials. Each mound is encircled by a ditch.

COAST ROAD

| Address / Building Name | The Old Hall |
|--------------------------------|--|
| Street-by-Street Assessment | Coast Road |
| Status | Listed Building Grade II |
| List Entry Link | <u>https://www.historicengland.</u> org.uk/listing/the-list/list- entry/1373491 |
| Brief History | C16th C17th with stair turret and window alterations of mid- C20th |
| Brief Description | Flint with brick dressings and pantiles. Seven bay structure over two storeys plus attic. Probably standing on site of medieval manor house. |



| Address / Building Name | Umgeni |
|--------------------------------|--|
| Street-by-Street Assessment | Coast Road |
| Status | Locally Listed |
| List Entry Link | N/A |
| Brief History | C19th |
| Brief Description | Two and half storey brick and flint house with prominent Dutch gables overlooking marshes. Variety of window styles including one oriel and one with round headed arch. |

| Address / Building Name | Barns 40m SE of Old Hall |
|--------------------------------|--|
| Street-by-Street Assessment | Coast Road |
| Status | Listed Building Grade II |
| List Entry Link | <u>https://historicengland.</u> org.uk/listing/the-list/list- entry/1373492 |
| Brief History | Early C18th with later alterations including the rebuilding of the oversailing eaves cornice. |
| Brief Description | Four flint and brick barns under 3 roofs. |





| Address / Building Name | Rushmere |
|--------------------------------|---|
| Street-by-Street Assessment | Coast Road |
| Status | Locally Listed |
| List Entry Link | N/A |
| Brief History | C19th |
| Brief Description | Two storey, three bay, late- nineteenth century flint cottage with brick dressings. Central bay projects with third gable. Clay pantile roof with bargeboards to front gable and red brick chimney over each end gable. Two over two painted timber sash windows appear original. |



| Address / Building Name | Watchers Cottage |
|--------------------------------|--|
| Street-by-Street Assessment | Coast Road |
| Status | Locally Listed |
| List Entry Link | N/A |
| Brief History | Late C20th |
| Brief Description | Square two-storey two-bay cottage with hipped roof and central red brick chimney stack. Prominent location on small rise. Six over six painted timber sash windows. Plaque NNT – 1986. |



Brick and flint porch extension to west of central bay.





THE FAIRSTEAD

| Address / Building Name | Cley Hall |
|--------------------------------|--|
| Street-by-Street Assessment | The Fairstead |
| Status | Listed Building Grade II |
| List Entry Link | <u>https://www.historicengland.</u> org.uk/listing/the-list/list- entry/1373453 |
| Brief History | c.1770 |
| Brief Description | Red brick façade of five bays, double depth plus rear wings to left and right. Symmetrical south front of two storeys with central pediment, wide eaves and modillions. |
| | |

| Address / Building Name | Fairstead House |
|--------------------------------|---|
| Street-by-Street Assessment | The Fairstead |
| Status | Listed Building Grade II |
| List Entry Link | https://www.historicengland. org.uk/listing/the-list/list- entry/1049854 |
| Brief History | C18th and later |
| Brief Description | House, formerly five cottages. Coursed flint with mosaic brick dressings and pantile roof. Irregular plan of long range with six uneven bays. |

| Address / Building Name | The Cottage |
|--------------------------------|--|
| Street-by-Street Assessment | The Fairstead |
| Status | Listed Building Grade II |
| List Entry Link | https://www.historicengland. org.uk/listing/the-list/list- entry/1305114 |
| Brief History | Early C19th front C17th/ C18th rear range |
| Brief Description | Pebble flint with gault brick dressings and pantiles to hipped roof. Two bays of double depth, two storey façade. |



| Address / Building Name | The Old School |
|--------------------------------|---|
| Street-by-Street Assessment | The Fairstead |
| Status | Locally Listed |
| List Entry Link | N/A |
| Brief History | 1860 with 1896 Infants extension |
| Brief Description | Former school, large-scale, single storey structure with tall windows, original tall red brick chimneys and a bell turret. Flint with red brick dressings and small cornice. |



| Address / Building Name | Holly Cottage |
|--------------------------------|--|
| Street-by-Street Assessment | The Fairstead |
| Status | Locally Listed |
| List Entry Link | N/A |
| Brief History | Early C19th |
| Brief Description | Painted brick two storey cottage with historic sash windows and red pantile roof. Simple timber porch with trellis. One red brick chimney and one rendered chimney. |



| Address / Building Name | Little Cottage |
|--------------------------------|---|
| Street-by-Street Assessment | The Fairstead |
| Status | Locally Listed |
| List Entry Link | N/A |
| Brief History | Probably C18th |
| Brief Description | One and a half storey cottage perpendicular to road. Flint and red brick with brick dressings including a dentil cornice. Red pantile roof with catslide dormer windows and a single replacement chimney. |





replacement chinney



THE FAIRSTEAD (CONT.)

| Address / Building Name | The Lodge |
|--------------------------------|---|
| Street-by-Street Assessment | The Fairstead |
| Status | Locally Listed |
| List Entry Link | N/A |
| Brief History | Early C19th with 1950 and 2011 extensions |
| Brief Description | Nineteenth century flint and brick cottage, serving as entrance lodge to Cley Hall. Octagonal red brick chimneys and tall dormer windows to pantile roof. Cast iron windows. |



HIGH STREET

| Address / Building Name | The Long House |
|--------------------------------|---|
| Street-by-Street Assessment | High Street (East Side) |
| Status | Listed Building Grade II |
| List Entry Link | https://www.historicengland. org.uk/listing/the-list/list- entry/1172597 |
| Brief History | Late C15th |
| Brief Description | House now two dwellings. Rendered and colour-washed. Four bays of one and a half storeys, with passage to rear between bays three and four. |



| Address / Building Name | The Fairstead and Fairstead Cottage |
|--------------------------------|---|
| Street-by-Street Assessment | The Fairstead |
| Status | Locally Listed |
| List Entry Link | N/A |
| Brief History | C18th and C19th |
| Brief Description | Two storey former barn with inserted casement windows and two heights of pitched roof. Some windows are metal whilst others are replacement timber. Small red brick chimneys to pantile roof. |
| 1. 11 · · · | |



| Address / Building Name | London House |
|--------------------------------|--|
| Street-by-Street Assessment | High Street (East Side) |
| Status | Listed Building Grade II |
| List Entry Link | <u>https://www.historicengland.</u> org.uk/listing/the-list/list- entry/1049858 |
| Brief History | c.1700 C19th wing to east. |
| Brief Description | Brick and flint with pantile roof, one bay double depth structure, of two storeys plus attic. |



Contents Appendices Back






HIGH STREET (CONT.)

| Address / Building Name | Medieval arch at Maison du Quay |
|--------------------------------|--|
| Street-by-Street Assessment | High Street (East Side) |
| Status | Listed Building Grade II |
| List Entry Link | <u>https://www.historicengland.</u> org.uk/listing/the-list/list- entry/1049857 |
| Brief History | C15th |
| Brief Description | Stone arch of former doorway, heavily weathered. Set into right hand façade of Maison du Quai |



| Address / Building Name | Rocket House |
|--------------------------------|---|
| Street-by-Street Assessment | High Street (East Side) |
| Status | Listed Building Grade II |
| List Entry Link | <u>https://www.historicengland.</u> org.uk/listing/the-list/list- entry/1172519 |
| Brief History | Mid-C18th on earlier core |
| Brief Description | Brick colour-washed pink with black glazed pantile roof. Three bays, two storeys plus attic. Central door enclosed by C19th porch |

| Address / Building Name | Sunbeams |
|--------------------------------|---|
| Street-by-Street Assessment | High Street (East Side) |
| Status | Listed Building Grade II |
| List Entry Link | <u>https://www.historicengland.</u> org.uk/listing/the-list/list- entry/1049856 |
| Brief History | Early C18th |
| Brief Description | House, previously inn (Fishmongers Arms), closed 1958. Rendered with black glazed pantile roof. Five irregular bays with two bay addition to right. Two storeys. |



| Address / Building Name | Whalebone House |
|--------------------------------|--|
| Street-by-Street Assessment | High Street (East Side) |
| Status | Listed Building Grade II |
| List Entry Link | https://www.historicengland. org.uk/listing/the-list/list- entry/1049855 |
| Brief History | C18th façade with alterations |
| Brief Description | House, formerly shop. Flint with stone dressings, pantile roof and gable parapet. Two storeys and two bays. |

| Address / Building Name | K6 Telephone Kiosk |
|--------------------------------|---|
| Street-by-Street Assessment | High Street (East Side) |
| Status | Listed Building Grade II |
| List Entry Link | <u>https://www.historicengland.</u> org.uk/listing/the-list/list- entry/1373505 |
| Brief History | 1935 |
| Brief Description | Square iron kiosk with domed roof, to designs by Sir Giles Gilbert Scott |



| Address / Building Name | Starr House |
|--------------------------------|---|
| Street-by-Street Assessment | High Street (East Side) |
| Status | Listed Building Grade II |
| List Entry Link | https://www.historicengland. org.uk/listing/the-list/list- entry/1172486 |
| Brief History | House c.1700 Shop c.1800 |
| Brief Description | At right angles to High Street, shop façade to street. Gault brick, three bays, two storeys. Raised platform reached by stone steps. Ground floor façade punctuated by square fluted pilasters. |







155

HIGH STREET (CONT.)

| | | - |
|--------------------------------|--|---|
| Address / Building Name | Lark House | |
| Street-by-Street Assessment | High Street (East Side) | |
| Status | Locally Listed | |
| List Entry Link | N/A | |
| Brief History | C18th and C19th | |
| Brief Description | Two storey dwelling formed of two cottages, evidenced by different roof pitches and doorway revealed by recent removal of the render. Flint with brick dressings including dentil cornice (revealed Summer 2018), and two brick chimneys. C19th sash windows of varying proportions and fine doorcase and panelled door. | |
| | | |
| | | |

| Address / Building Name | The Harnser |
|--------------------------------|---|
| Street-by-Street Assessment | High Street (East Side) |
| Status | Locally Listed |
| List Entry Link | N/A |
| Brief History | C18th |
| Brief Description | Prominent corner location. Formerly King's Head public house. Flint with red brick dressings including dentil cornice and rendered façade to street. Sash and casement windows, mostly replacements. Two red brick chimneys to hipped Dutch pantile roof. |



| Address / Building Name | Warehouse behind Crabpot Books |
|--------------------------------|--|
| Street-by-Street Assessment | High Street (East Side) |
| Status | Locally Listed |
| List Entry Link | N/A |
| Brief History | Early-mid C20th |
| Brief Description | Converted painted brick warehouse with flat roof and Crittall windows. |

| Address / | Worthington House |
|--------------------------------|---|
| Building Name | |
| Street-by-Street Assessment | High Street (East Side) |
| Status | Locally Listed |
| List Entry Link | N/A |
| Brief History | Late C19th/early C20th |
| Brief Description | Slightly off-centre symmetrical façade of flint and brick with brick dressings and late nineteenth/early twentieth century sash windows. Red clay pantile roof with small rebuilt chimneys. |

| Address / Building Name | The Crab Pot |
|--------------------------------|--|
| Street-by-Street Assessment | High Street (East Side) |
| Status | Locally Listed |
| List Entry Link | N/A |
| Brief History | C19th |
| Brief Description | Single storey book shop with late nineteenth or early twentieth century shop front. Painted brick walls with brick cornice and Dutch pantile roof. |



| Address / Building Name | The George |
|--------------------------------|--|
| Street-by-Street Assessment | High Street (East Side) |
| Status | Locally Listed |
| List Entry Link | N/A |
| Brief History | C18th with late C19th frontage |
| Brief Description | Public house in prominent location on High Street. Building incorporates C18th fabric but has a late C18th façade. Brick built with terracotta detailing and Dutch gable. Modern single storey additions not included in the listing. |







156

HIGH STREET (CONT.)

| Address / Building Name | Bank Cottages |
|--------------------------------|--|
| Street-by-Street Assessment | High Street (East Side) |
| Status | Locally Listed |
| List Entry Link | N/A |
| Brief History | Late C18th/Early C19th |
| Brief Description | Set of two storey cottages with pantile roof, rendered. Decorative porches to doors. |

| Address / Building Name | The Old Chapel |
|--------------------------------|---|
| Street-by-Street Assessment | High Street (East Side) |
| Status | Locally Listed |
| List Entry Link | N/A |
| Brief History | Early C19th |
| Brief Description | Two storey, gault brick former chapel with gable designed to appear as a pediment supported on brick pilasters. Timber sash windows and decorative doorcase with engaged columns. |



| Address / Building Name | Wrights Yard Cottage |
|--------------------------------|---|
| Street-by-Street Assessment | High Street (East Side) |
| Status | Locally Listed |
| List Entry Link | N/A |
| Brief History | Likely mid-C19th |
| Brief Description | Two storey cottage with attic, built of red brick with gabled front elevation. The cottage is set at the end of Wrights Yard off the High Street. |



| Address / Building Name | Carlton House, The Anchorage |
|--------------------------------|---|
| Street-by-Street Assessment | High Street (East Side) |
| Status | Locally Listed |
| List Entry Link | N/A |
| Brief History | Early C19th |
| Brief Description | Two storey pair of gault brick cottages with early nineteenth century sash windows and black glazed pantile roof. Prominent location at the junction with New Road. Modern additions are well proportioned and contrasting materials but are excluded |

| Street-by-Street AssessmentHigh Street (East Side)StatusLocally ListedList Entry LinkN/ABrief HistoryLate C17th/ C18th with later rangeBrief DescriptionSmall scale, two storey L-shaped cottage with rendered walls, red pantile roof and red brick chimneys. Early nineteenth century sash windows to north range and early nineteenth century doorcase. Late nineteenth or early twentieth century sash windows to west range. | Address / Building Name | Hambleton |
|--|----------------------------|---|
| List Entry LinkN/ABrief HistoryLate C17th/ C18th with later rangeBrief DescriptionSmall scale, two storey L-shaped cottage with rendered walls, red pantile | 2 | High Street (East Side) |
| Brief HistoryLate C17th/ C18th with later rangeBrief DescriptionSmall scale, two storey L-shaped cottage with rendered walls, red pantile roof and red brick chimneys. Early nineteenth century sash windows to north range and early nineteenth century doorcase. Late nineteenth or early twentieth century sash | Status | Locally Listed |
| range Brief Description Small scale, two storey L-shaped cottage with rendered walls, red pantile roof and red brick chimneys. Early nineteenth century sash windows to north range and early nineteenth century doorcase. Late nineteenth or early twentieth century sash | List Entry Link | N/A |
| L-shaped cottage with rendered walls, red pantile roof and red brick chimneys. Early nineteenth century sash windows to north range and early nineteenth century doorcase. Late nineteenth or early twentieth century sash | Brief History | |
| | Brief Description | L-shaped cottage with rendered walls, red pantile roof and red brick chimneys. Early nineteenth century sash windows to north range and early nineteenth century doorcase. Late nineteenth or |



| Address / Building Name | The White House |
|--------------------------------|---|
| Street-by-Street Assessment | High Street (West Side) |
| Status | Listed Building Grade II |
| List Entry Link | <u>https://www.historicengland.</u> org.uk/listing/the-list/list- entry/1373512 |
| Brief History | C18th |
| Brief Description | House, rendered with black glazed pantile roof. Four bays and two storeys. Gabled parapets with pyramidal stone finials at bases. |



from listing. Fine example of nineteenth century ironwork decoration to front garden wall of Carlton House.





HIGH STREET (CONT.)

| Address / Building Name | Gate Railings in front of Customs House |
|--------------------------------|--|
| Street-by-Street Assessment | High Street (West Side) |
| Status | Listed Building Grade II |
| List Entry Link | <u>https://www.historicengland.</u> org.uk/listing/the-list/list- entry/1049820 |
| Brief History | C18th |
| Brief Description | Wrought iron railings and gate to High Street front of Customs House. Square brick biers each surmounted by stone ball. |

| Address / Building Name | The Custom House |
|--------------------------------|---|
| Street-by-Street Assessment | High Street (West Side) |
| Status | Listed Building Grade II |
| List Entry Link | <u>https://www.historicengland.</u> org.uk/listing/the-list/list- entry/1049861 |
| Brief History | c.1700 |
| Brief Description | House set back from street. Pinkish brick with red brick dressings and roof hidden behind parapet. Three bay double depth structure over three storeys plus attic. Asymmetrical façade to street. |





| Address / | The Gables |
|--------------------------------|---|
| Building Name | |
| Street-by-Street Assessment | High Street (West Side) |
| Status | Listed Building Grade II |
| List Entry Link | <u>https://www.historicengland.</u> org.uk/listing/the-list/list- entry/1172622 |
| Brief History | Warehouse C17th adopted as house C18th |
| Brief Description | Brick façade colour-washed pink, with black glazed pantile roof. Seven irregular bays of two storeys and attic, passage and two storied extension to rear. |



| Address / Building Name | Bank Cottages Bank House |
|--------------------------------|--|
| Street-by-Street Assessment | High Street (West Side) |
| Status | Listed Building Grade II |
| List Entry Link | https://www.historicengland. org.uk/listing/the-list/list- entry/1172533 |
| Brief History | Late C18th façade to older core |
| Brief Description | Terrace of three cottages. Formerly rendered and colour- washed, now exposed brick and flint with pantile roof and raised gable parapet. Double range of three bays and two storevs. |



| Address / Building Name | Flanders |
|--------------------------------|---|
| Street-by-Street Assessment | High Street (West Side) |
| Status | Listed Building Grade II |
| List Entry Link | https://www.historicengland. org.uk/listing/the-list/list- entry/1049859 |
| Brief History | c.1780s |
| Brief Description | House, formerly shop. Front façade colour-washed brick with pantile roof, three bays and two storeys. Central door under semi-circular fanlight with glazing bars. |







HIGH STREET (CONT.)

| Address / Building Name | Old Town Hall |
|--------------------------------|---|
| Street-by-Street Assessment | High Street (West Side) |
| Status | Locally Listed |
| List Entry Link | N/A |
| Brief History | 1896 |
| Brief Description | Two storey brick built house with bay windows to ground floor and gabled dormers in roof. Date stone on principal façade. |



THE QUAY

| Address / Building Name | Cley Mill |
|--------------------------------|--|
| Street-by-Street Assessment | The Quay |
| Status | Listed Building Grade II* |
| List Entry Link | <u>https://www.historicengland.</u> org.uk/listing/the-list/list- entry/1049823 |
| Brief History | C18th |
| Brief Description | Windmill used as holiday accommodation. Brick Tower, white painted wooden cap, sails and fantail. Five storeys with part balcony to 2nd floor. |

| Address / Building Name | Zetland House |
|--------------------------------|--|
| Street-by-Street Assessment | High Street (West Side) |
| Status | Locally Listed |
| List Entry Link | N/A |
| Brief History | Mid C19th |
| Brief Description | Two and half storey brick and flint house with classical detailing in gault brick. Pantile roof and gault brick chimneys. Timber sash windows and doorcase. Elaborate gutter. |
| | |

TOWN YARD

| Address / Building Name | The Pyghtle |
|--------------------------------|---|
| Street-by-Street Assessment | Town Yard |
| Status | Listed Building Grade II |
| List Entry Link | https://www.historicengland. org.uk/listing/the-list/list- entry/1049824 |
| Brief History | c.1800 with older core |
| Brief Description | Rendered flint with dentil cornice and pantile roof. Three bays of two storeys with one and half storey extension to right in coursed flint |

| Address / Building Name | Salt Marsh Cottage and outbuilding to rear |
|--------------------------------|---|
| Street-by-Street Assessment | Town Yard |
| Status | Locally Listed |
| List Entry Link | N/A |
| Brief History | C19th |
| Brief Description | One and a half storey red brick cottage with dormers in red pantile roof. |









HOLT ROAD

| Address / Building Name | Barn at Green Farm |
|--------------------------------|---|
| Street-by-Street Assessment | Holt Road (North) |
| Status | Listed Building Grade II |
| List Entry Link | <u>https://www.historicengland.</u> org.uk/listing/the-list/list- entry/1049821 |
| Brief History | 1715 |
| Brief Description | Coursed flint with brick dressings. Extended porch to second bay of west front. |

| Address / Building Name | Green Farm House |
|--------------------------------|---|
| Street-by-Street Assessment | Holt Road (North) |
| Status | Listed Building Grade II |
| List Entry Link | <u>https://www.historicengland.</u> org.uk/listing/the-list/list- entry/1373473 |
| Brief History | C17th |
| Brief Description | Coursed flint with evenly spaced bricks to some cornices. Three bays, two storeys with attached former dairy to left. |

| Address / Building Name | Garden Walls at Green Farm House |
|--------------------------------|--|
| Street-by-Street Assessment | Holt Road (North) |
| Status | Listed Building Grade II |
| List Entry Link | https://www.historicengland. org.uk/listing/the-list/list- entry/1373474 |
| Brief History | 1676 |
| Brief Description | Coursed flint under flint coping with brick ridge and dogs tooth brick cornice |



| Address / Building Name | Lime Kiln Cottage |
|--------------------------------|---|
| Street-by-Street Assessment | Holt Road (North) |
| Status | Locally Listed |
| List Entry Link | N/A |
| Brief History | C17th-C19th |
| Brief Description | Historically part of Green Farm complex. Flint and brick cottage with red clay pantile roof with dormers and red brick chimneys of different designs. Mix of casement and sash windows. |



| Address / Building Name | Lime Kiln Barn |
|--------------------------------|--|
| Street-by-Street Assessment | Holt Road (North) |
| Status | Locally Listed |
| List Entry Link | N/A |
| Brief History | C17th-C19th |
| Brief Description | Historically part of Green Farm complex. Flint and brick converted barn/outbuildings with red pantile roofs. Modern timber casement windows and rooflights. |



| Address / Building Name | Loke Cottage |
|--------------------------------|--|
| Street-by-Street Assessment | Holt Road (North) |
| Status | Locally Listed |
| List Entry Link | N/A |
| Brief History | C18th |
| Brief Description | Red brick cottage with plat band detail set in a defined garden and forming the focal point of Dawes Loke. Red clay pantile roof with red brick chimney. Nineteenth century sash windows. Modern brick and timber weatherboarding extension not included in listing. |







HOLT ROAD (CONT.)

| Address / Building Name | Ingleside |
|--------------------------------|---|
| Street-by-Street Assessment | Holt Road (North) |
| Status | Locally Listed |
| List Entry Link | N/A |
| Brief History | Early C20th |
| Brief Description | A rare local example of an early twentieth century Arts and Crafts house. Red brick with corner pilasters and moulded brick arch to entrance. Two full height canted bays. Timber sash windows. |



| Address / Building Name | Picnic Fayre |
|--------------------------------|--|
| Street-by-Street Assessment | Holt Road (North) |
| Status | Locally Listed |
| List Entry Link | N/A |
| Brief History | Probably Early C19th with mid C19th extension |
| Brief Description | Two (early nineteenth century) and one storey (mid nineteenth century) brick and flint building. Former forge, now shop. Long window with mullions is typical of a forge. |
| | |

| Address / Building Name | Hunters |
|--------------------------------|--|
| Street-by-Street Assessment | Holt Road (North) |
| Status | Locally Listed |
| List Entry Link | N/A |
| Brief History | C18th |
| Brief Description | Detached two storey square brick and flint cottage with dentil cornice. Hipped Dutch pantile roof with central red brick chimney. Sash windows to street façade, casements elsewhere. Originally two cottages. Prominent as the first building on this side of the road. |



| Address / Building Name | Northcote, New Road |
|--------------------------------|--|
| Street-by-Street Assessment | Holt Road (North) |
| Status | Locally Listed |
| List Entry Link | N/A |
| Brief History | Late C18th |
| Brief Description | Painted brick two storey townhouse with dentil cornice, symmetrically arranged sash windows and central doorcase. Dutch pantile roof with pair of red brick chimneys. |
| | |





CHURCH LANE

| The Knoll with attached garden walls |
|--|
| Church Lane |
| Listed Building Grade II |
| <u>https://www.historicengland.</u> org.uk/listing/the-list/list- entry/1049852 |
| c.1800 |
| Pebble flint with gault brick dressings, slate roof, and raised gable parapets. Three bays over two storeys, with rear wing to right. Stone plaque inscribed Randall Buildings. |
| |



| Address / Building Name | Knoll Cottages |
|--------------------------------|---|
| Street-by-Street Assessment | Church Lane |
| Status | Locally Listed |
| List Entry Link | N/A |
| Brief History | Early C19th |
| Brief Description | Two storey brick and flint cottages with buff brick detailing. Forms a group with the Knoll. |

| Address / Building Name | Church of St Margaret |
|--------------------------------|--|
| Street-by-Street Assessment | Church Lane |
| Status | Listed Building Grade I |
| List Entry Link | <u>https://www.historicengland.</u> org.uk/listing/the-list/list- entry/1172407 |
| Brief History | C14th and C15th |
| Brief Description | Parish church, flint with stone dressings and grey tiles. NW tower, nave, north and south aisles, ruined north and south transepts, chancel, and porches to N, W and S. |



| Church Knoll |
|--|
| Church Lane |
| Locally Listed |
| N/A |
| Early C19th |
| Flat roofed two storey structure of gault brick and flint. Forms a group with The Knoll. |
| |

| Address / Building Name | Memorial to James Greeve |
|--------------------------------|---|
| Street-by-Street Assessment | Church Lane |
| Status | Listed Building Grade II |
| List Entry Link | <u>https://www.historicengland.</u> org.uk/listing/the-list/list- entry/1049853 |
| Brief History | 1689, additions 1722, 1728 and 1743 |
| Brief Description | Altar tomb memorial. Brick walls, sandstone slab with inscription to James Greeve and family. Greeve assisted the famous admiral, Sir Cloudsley Shovell. |



| Address / Building Name | The Green |
|--------------------------------|---|
| Street-by-Street Assessment | Church Lane |
| Status | Locally Listed |
| List Entry Link | N/A |
| Brief History | Late C19th |
| Brief Description | Large two storey house with attic lit by dormers. Flint with red brick dressings and prominent central gable to front and rear elevations. Tall red brick chimneys enliven the red pantile roof. Timber, leaded casement windows. Rear extension excluded from listing. |







CLEY GREEN

| Address / Building Name | Well Cottage |
|--------------------------------|---|
| Street-by-Street Assessment | Cley Green |
| Status | Listed Building Grade II |
| List Entry Link | <u>https://www.historicengland.</u> org.uk/listing/the-list/list- entry/1172448 |
| Brief History | Early C18th C20th extension |
| Brief Description | Two bay, two storey façade with attic. Brick with pantiles. C20th single storey forward extension. |

| Address / Building Name | Three Swallows Inn |
|--------------------------------|---|
| Street-by-Street Assessment | Cley Green |
| Status | Locally Listed |
| List Entry Link | N/A |
| Brief History | Late C17th/Early C18th |
| Brief Description | Two storey pub, brick and flint with front façade rendered. |



| Address / Building Name | Glaven House |
|--------------------------------|--|
| Street-by-Street Assessment | Cley Green |
| Status | Locally Listed |
| List Entry Link | N/A |
| Brief History | C18th |
| Brief Description | Flint and red brick cottage with rendered historic extension. Nineteenth century sash windows. Red pantile rood with two red brick chimneys, |



| Address / Building Name | Newgate Cottage |
|--------------------------------|---|
| Street-by-Street Assessment | Cley Green |
| Status | Locally Listed |
| List Entry Link | N/A |
| Brief History | C18th |
| Brief Description | Two storey flint cottage, painted white, perpendicular to road. |





HOLT ROAD

| Address / Building Name | Newgate Farm House |
|--------------------------------|---|
| Street-by-Street Assessment | Holt Road (West) |
| Status | Listed Building Grade II |
| List Entry Link | <u>https://www.historicengland.</u> org.uk/listing/the-list/list- entry/1049822 |
| Brief History | 1685 C19th extension |
| Brief Description | Coursed flint with brick dressings. Front is rendered and colour-washed. Single range of four bays and two storeys. |

| Address / Building Name | Barn at Newgate Farm |
|--------------------------------|--|
| Street-by-Street Assessment | Holt Road (West) |
| Status | Listed Building Grade II |
| List Entry Link | <u>https://www.historicengland.</u> org.uk/listing/the-list/list- entry/1373475 |
| Brief History | C18th |
| Brief Description | Coursed flint with some brick, brick dressings and asbestos roof. Five bays, with roof over end bays to the right rebuilt to a lower height. |

| Address / Building Name | Green Shutters |
|--------------------------------|---|
| Street-by-Street Assessment | Holt Road (West) |
| Status | Locally Listed |
| List Entry Link | N/A |
| Brief History | C18th |
| Brief Description | Cottage of two parts set on the road. East end is two storey; west end is one storey with attic. Flint with red brick dressings and a variety of historic casement windows including one dormer. Prominent green shutters to windows give the cottage its name. |









EDGEFIELD

| Address / Building Name | Lowes Farmhouse | Address / Building Name | Remains of former parish church of St Peter and St Paul | Address / Building Name | The Mount |
|----------------------------|---|----------------------------|--|----------------------------|---|
| Parish | Edgefield | Parish | Edgefield | Parish | Edgefield |
| Status | Grade II | Status | Grade II* | Status | Grade II |
| List Entry Link | https://historicengland. org.uk/listing/the-list/list- entry/1049207 | List Entry Link | https://historicengland. org.uk/listing/the-list/list- entry/1049203 | List Entry Link | <u>https://historicengland.</u> org.uk/listing/the-list/list- entry/1049208 |
| Brief History | 1637 | Brief History | C13 | Brief History | C17 |
| Brief Description | Farmhouse of flint with brick dressings, 4 bays, 2 storeys with attic | Brief Description | Ruins of former medieval parish church in the form of a tower, south porch and connecting west wall only. | Brief Description | Two storey house of flint and brick with pantile roof. Single range of 4 bays, two wings to rear. 2 storeys, attic and cellar. |




| Address / Building Name | Old Parsonage House |
|----------------------------|---|
| Parish | Edgefield |
| Status | Grade II |
| List Entry Link | <u>https://historicengland.</u> org.uk/listing/the-list/list- entry/1373805 |
| Brief History | C17 |
| Brief Description | House, formerly Rectory. C17 with cross wing of c1830. Flint with brick dressings; colour washed to front, pantile roof, hipped to right. Lobby entrance with central axial stack. |



| Address / Building Name | Barn circa 50metres north west of Old Parsonage House |
|----------------------------|--|
| Parish | Edgefield |
| Status | Grade II |
| List Entry Link | <u>https://historicengland.</u> org.uk/listing/the-list/list- entry/1152711 |
| Brief History | C18 |
| Brief Description | Brick barn with pantile roof, gable parapets. Honeycombed airvents in gables. North part used as a school between 1760 and 1825. |



| Address / Building Name | Old Hall Farmhouse |
|----------------------------|--|
| Parish | Edgefield |
| Status | Grade II |
| List Entry Link | https://historicengland. org.uk/listing/the-list/list- entry/1152709 |
| Brief History | C16 |
| Brief Description | Flint with brick dressings and a pantile roof. Single storey outshut to front at right hand side. |





EDGEFIELD (CONT'D)

| Address / Building Name | Langer Farm House | Address / Building Name | Barn at Langer Farm | Address / Building Name | Habitation sites on Edgefield Heath |
|----------------------------|---|----------------------------|---|----------------------------|---|
| Parish | Edgefield | Parish | Edgefield | Parish | Edgefield |
| Status | Grade II | Status | Grade II | Status | Scheduled Monument |
| List Entry Link | https://historicengland. org.uk/listing/the-list/list- entry/1152703 | List Entry Link | https://historicengland. org.uk/listing/the-list/list- entry/1049210 | List Entry Link | <u>https://historicengland.</u> org.uk/listing/the-list/list- entry/1003165 |
| Brief History | C17 | Brief History | C17 | Brief History | Prehistoric |
| Brief Description | Coursed flint with brick dressings, pantile roof. 2 storeys raised from 1 1/2 storeys. | Brief Description | Barn of late C17/early C18. Coursed flint on a flint plinth with chamfered brick cap. Pantile roof. Decorative brick work of hearts, brick dressings. | Brief Description | Group of seven scheduled monument of prehistoric origin. |



| Address / Building Name | The Old White Horse |
|----------------------------|--|
| Street-by-Street Area | Cross Green |
| Status | Proposed local listing |
| List Entry Link | N/A |
| Brief History | Between 1891 and 1906 |
| Brief Description | Former public house on a prominent site. The only example of a pub outside a village centre. Good Neo-Tudor details. |

For image, see List Entry

| Address / Building Name | The Pightles |
|----------------------------|--|
| Street-by-Street Area | Rectory Road |
| Status | Proposed local listing |
| List Entry Link | N/A |
| Brief History | Seventeenth/eighteenth century |
| Brief Description | Large house, much older than other buildings on the same road. Unusual for a building of this age not to be listed. |

| Address / Building Name | Old Hall Cottage |
|----------------------------|---|
| Street-by-Street Area | Junction of Rectory Road and Holt Road |
| Status | Proposed local listing |
| List Entry Link | N/A |
| Brief History | Possibly seventeenth century |
| Brief Description | Large house on a prominent corner site. Unusual for a building of this age not to be listed. |







EDGEFIELD: ALSO INCLUDED IN THE EDGEFIELD CONSERVATION AREA

NORWICH ROAD NORTH OF THE GREEN

| Address / Building Name | 1 and 2 Holt Road |
|----------------------------|---|
| Street-by-Street Area | Norwich Road North of The Green |
| Status | Grade II |
| List Entry Link | https://historicengland. org.uk/listing/the-list/list- entry/1304649 |
| Brief History | 1912, a rare example of Parish Council housing and pre-1914 local authority housing. Built in ½ acre plots for £150. |
| Brief Description | Pair of semi-detached houses. Brick with corrugated tile hipped roof. Two storeys, one bay per house. Timber casement windows. Single- storey divided wash-house to rear, extended. |

| Address / Building Name | 3 and 4 Holt Road |
|----------------------------|---|
| Street-by-Street Area | Norwich Road North of The Green |
| Status | Grade II |
| List Entry Link | <u>https://historicengland.</u> org.uk/listing/the-list/list- entry/1049209 |
| Brief History | 1912, a rare example of Parish Council housing and pre-1914 local authority housing. Built in ½ acre plots for £150. |
| Brief Description | Pair of semi-detached houses. Brick with corrugated tile hipped roof. Two storeys, one bay per house. Timber casement windows. Single- storey divided wash-house to rear, extended. |

| Address / Building Name5 and 6 Holt RoadStreet-by-Street AreaNorwich Road North of The GreenStatusLocally ListedList Entry LinkN/ABrief History1912, a rare example of Parish Council housing and pre-1914 local authority housing. Built in ½ acre plots for £150.Brief DescriptionPair of semi-detached houses. Brick with corrugated tile hipped roof. Two storeys, one bay per- house. Having not benefited from the protection of listing, the windows have been altered to uPVC and doors have been replaced. Single-storey divided wash-house to rear, extended. Included on the local list for group value. |
|---|
| AreaGreenStatusLocally ListedList Entry LinkN/ABrief History1912, a rare example of Parish Council housing and pre-1914 local authority housing. Built in ½ acre plots for £150.Brief DescriptionPair of semi-detached houses. Brick with corrugated tile hipped roof. Two storeys, one bay per- house. Having not benefited from the protection of listing, the windows have been altered to uPVC and doors have been replaced. Single-storey divided wash-house to rear, extended. Included on the local list for |
| List Entry LinkN/ABrief History1912, a rare example of Parish Council housing and pre-1914 local authority housing. Built in ½ acre plots for £150.Brief DescriptionPair of semi-detached houses. Brick with corrugated tile hipped roof. Two storeys, one bay per- house. Having not benefited from the protection of listing, the windows have been altered to uPVC and doors have been replaced. Single-storey divided wash-house to rear, extended. Included on the local list for |
| Brief History1912, a rare example of Parish Council housing and pre-1914 local authority housing. Built in ½ acre plots for £150.Brief DescriptionPair of semi-detached houses. Brick with corrugated tile hipped roof. Two storeys, one bay per- house. Having not benefited from the protection of listing, the windows have been altered to uPVC and doors have been replaced. Single-storey divided wash-house to rear, extended. Included on the local list for |
| Council housing and pre-1914local authority housing. Built ir ½ acre plots for £150.Brief DescriptionPair of semi-detached houses. Brick with corrugated tile hipped roof. Two storeys, one bay per- house. Having not benefited from the protection of listing, the windows have been altered to uPVC and doors have been replaced. Single-storey divided wash-house to rear, extended. Included on the local list for |
| Brick with corrugated tile hipped roof. Two storeys, one bay per- house. Having not benefited from the protection of listing, the windows have been altered to uPVC and doors have been replaced. Single-storey divided wash-house to rear, extended. Included on the local list for |
| |

Contents Appendices Back







| Address / Building Name | 7 and 8 Holt Road |
|----------------------------|---|
| Street-by-Street Area | Norwich Road North of The Green |
| Status | Locally Listed |
| List Entry Link | N/A |
| Brief History | 1912, a rare example of Parish Council housing and pre-1914 local authority housing. Built in ½ acre plots for £150. |
| Brief Description | Pair of semi-detached houses. Brick with corrugated tile hipped roof. Two storeys, one bay per-house. Having not benefited from the |

protection of listing, the windows have been altered to uPVC and doors have been replaced. Single-storey divided wash-house to rear, extended. Included on the local list for group value.



Contents Appendices Back

The Old Smithy

Address /

EDGEFIELD: ALSO INCLUDED IN THE EDGEFIELD CONSERVATION AREA

THE GREEN

| Address / Building Name | Edgefield War Memorial |
|----------------------------|--|
| Street-by-Street Area | The Green |
| Status | Grade II |
| List Entry Link | https://historicengland. org.uk/listing/the-list/list- entry/1455235 |
| Brief History | 1920 as a memorial to five local servicemen who died, seven wounded and a further 28 who served in WWI, plus names of those who died during WWII Polished black plaques added in 2004 to replace inscriptions. |
| Brief Description | Concrete pillar on two- stepped square concrete base, supporting a four-sided head made of stone and bearing polished block inscription panels. Head surmounted by Latin cross on a ball. |

| Address / Building Name | The Lodge |
|----------------------------|---|
| Street-by-Street Area | The Green |
| Status | Locally listed |
| List Entry Link | N/A |
| Brief History | House in the Regency style from the early nineteenth century. |
| Brief Description | Recency style house with recessed brick arches in gaunt brick. North of the Village Green within a walled boundary. |

| Building Name | , |
|--------------------------|---|
| Street-by-Street Area | The Green |
| Status | Locally listed |
| List Entry Link | N/A |
| Brief History | House is first seen on the 1815 Enclosure award but may be earlier. |
| Brief Description | Old smithy building located north of the Village Green. Single storey building with a rectangular plan form and long window on front elevation. Constructed of bricks, cobble flints and red clay pantiles. |
| | |





EDGEFIELD: ALSO INCLUDED IN THE EDGEFIELD CONSERVATION AREA

NORWICH ROAD SOUTH OF THE GREEN PECKS LANE (NORTH-SOUTH)

| Address / Building Name | Former Baptist Chapel |
|----------------------------|--|
| Street-by-Street Area | Pecks Lane (North-South) |
| Status | Locally Listed |
| List Entry Link | N/A |
| Brief History | The Baptist Chapel appears on the first OS Map of Edgefield from 1886 as a General Baptist Chapel. |
| Brief Description | A former Baptist Chapel constructed of corrugated metal sheeting, now a private garage. Structure retains fretted bargeboard and light fixture above doorway. |
| | |

| Address / Building Name | The Old Post Office |
|----------------------------|--|
| Street-by-Street Area | Pecks Lane (North-South) |
| Status | Locally Listed |
| List Entry Link | N/A |
| Brief History | The Old Post Office was formerly a house and was converted into a Post Office in the late nineteenth century. It was converted back into a house during the twentieth century. |
| Brief Description | Detached four bay building of two storeys located south of the Village Green on Pecks Lane. |



Contents Appendices Back

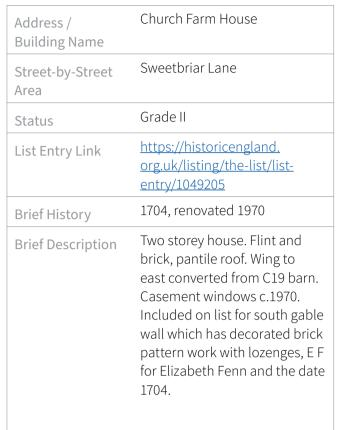
Contents Appendices Back

EDGEFIELD: ALSO INCLUDED IN THE EDGEFIELD CONSERVATION AREA

SWEETBRIAR LANE

| Church of St. Peter and St. Paul |
|--|
| Sweetbriar Lane |
| Grade II* |
| https://historicengland. org.uk/listing/the-list/list- entry/1049204_ |
| 1883-84 by J.D. Sedding, incorporating much fabric and fittings of earlier medieval church dismantled to north- west. |
| Church. Flint with stone dressings, slate and lead roofs. Large nave compared to proportionately small, square tower. Traceried windows. |
| |

| Address / Building Name | Manor Farm |
|----------------------------|--|
| Street-by-Street Area | Sweetbriar Lane |
| Status | Locally listed |
| List Entry Link | N/A |
| Brief History | The farmhouse dates from the eighteenth century date and is set within a complex of farm buildings which built in the eighteenth and nineteenth centuries. |
| Brief Description | Large eighteenth century farmhouse of five bays and two storeys with complete set of sash windows. Rendered exterior painted white. Blue glazed pantile roof. |





| Address / Building Name | Merrisons Farm House 150m north-west of parish church of St. Peter and St. Paul |
|----------------------------|---|
| Street-by-Street Area | Sweetbriar Lane |
| Status | Grade II |
| List Entry Link | https://historicengland. org.uk/listing/the-list/list- entry/1152661 |
| Brief History | C18 |
| Brief Description | Two storey house. Brick with black glazed pantiles. Sash windows. |









HEMPSTEAD

| Address / Building Name | The Red House | Address / Building Name | Watermill and Mill House | Address / Building Name | Beckett's Farmhouse and barns |
|----------------------------|--|----------------------------|--|----------------------------|---|
| Parish | Hempstead | Parish | Hempstead | Parish | Hempstead |
| Status | Grade II | Status | Grade II | Status | Proposed Local Listing |
| List Entry Link | https://historicengland. org.uk/listing/the-list/list- entry/1373806 | List Entry Link | <u>https://historicengland.</u> org.uk/listing/the-list/list- entry/1373734 | List Entry Link | N/A |
| Brief History | C18 | Brief History | C18 | Brief History | Buildings are indicated on |
| Brief Description | Early C18 brick house with patterned headers, plain tiles to front, pantiles to rear. Single range, 3 bays. 2 storeys with attic and cellar. | Brief Description | House and mill in a continuous range of flint and chert with red brick dressings and hipped pantile roof. | | Faden's 1797 map of Norfolk and thebuildings included for local listing appear on the 1882 OS map. |
| | | | | Brief Description | The Farmhouse is a multi- phase flint and brick building with a pantile roof. A front range with a gabled roof has |

range with a gabled roof has three perpendicular ranges under separate hipped roofs to the north. The barns comprise flint and brick barns and cattlesheds with pantile roofs.







171

HEMPSTEAD: ALSO INCLUDED IN THE HEMPSTEAD CONSERVATION AREA

THE STREET (NORTH)

| Address / Building Name | White Horse Cottage |
|----------------------------|--|
| Street-by-Street Area | The Street (North) |
| Status | Proposed Locally Listed |
| List Entry Link | N/A |
| Brief History | 18th/early-19th century |
| Brief Description | Complete row of flint cottages with red brick dressings. They have distinctive stepped gables to dormer windows and end gables. The building is a focal point at the north end of The Street and forms a local landmark in the village. |



THE STREET (SOUTH)

| Address / Building Name | Church of All Saints |
|----------------------------|--|
| Street-by-Street Area | The Street (South) |
| Status | Grade II* |
| List Entry Link | (or N/A for locally listed) https://historicengland.org.uk/listing/the-list/list-entry/1049211 |
| Brief History | Built in the 14th century with later 18th century roof and alterations. The west tower rebuild is dated 1744. |
| Brief Description | Coursed flint and brick with black glazed pantile roof. North-west tower and vestry, nave (formerly south aisle) with apse, and south porch. Medieval east half of tower is of flint, the later rebuilt to the west is red brick. Unusual thatched apse, built 1925 in pebble flint with brick dressings. |



| Address / Building Name | Hempstead Lodge |
|----------------------------|--|
| Street-by-Street Area | The Street (South) |
| Status | Proposed Locally Listed |
| List Entry Link | N/A |
| Brief History | Pre-1841, with 20th century extensions |
| Brief Description | Large red brick country house, in red brick, set in large grounds. One of the grandest buildings in the village with a potentially older core than the external red brick frontage. |

| Address / Building Name | The Old School Room |
|----------------------------|--|
| Street-by-Street Area | The Street (South) |
| Status | Proposed Locally Listed |
| List Entry Link | N/A |
| Brief History | Between 1841 and 1886 |
| Brief Description | Single storey school room of flint with red brick dressing. Formerly the village school converted to dwelling and therefore has a connection to local social history. Has an attractive red brick bell motif built into the north-west facing gable, with the old school bell still intact to the rear. |

Contents Appendices Back







HEMPSTEAD: ALSO INCLUDED IN THE HEMPSTEAD CONSERVATION AREA

POND HILLS ROAD

| Address / Building Name | Brownwood |
|----------------------------|---|
| Street-by-Street Area | Ponds Hills Road |
| Status | Grade II |
| List Entry Link | <u>https://historicengland.</u> org.uk/listing/the-list/list- entry/1049213 |
| Brief History | House dated to 1674, as shown on gable. |
| Brief Description | Flint with brick dressings, pantile roof, gable parapets. Single range with 4 bays. 19th century cross windows and a 20th century rear extension. House is attached to farm buildings that have been converted to dwellings. |

MARLPIT ROAD

| Address / Building Name | 43-44, & 45 & Tinker's Cottage |
|----------------------------|---|
| Street-by-Street Area | Marlpit Road |
| Status | Proposed Locally Listed |
| List Entry Link | N/A |
| Brief History | Between 1841 and 1886 |
| Brief Description | Row of single storey flint cottages with red pantile roof. Small decorative gables to front and red brick dressings. Uniform design indicates these could be estate cottages built for workers. |



Contents Appendices Back



HOLT

| Address / Building Name | Holt Hall | Address / Building Name | Lawn Farm | Address / Building Name | Tithe Barn, Letheringsett Hill |
|----------------------------|--|----------------------------|--|----------------------------|---|
| Parish | Holt | Parish | Holt | Parish | Holt |
| Status | Grade II | Status | Grade II | Status | Grade II |
| List Entry Link | https://historicengland. org.uk/listing/the-list/list- entry/1169415 | List Entry Link | <u>https://historicengland.</u> org.uk/listing/the-list/list- entry/1049343 | List Entry Link | <u>https://historicengland.</u> org.uk/listing/the-list/list- entry/1306496 |
| Brief History | C19 | Brief History | C17 and earlier | Brief History | 1851 |
| Brief Description | Red brick hall of two storeys fenestrated with casements in mullions and transoms. | Brief Description | House of red brick and flint with steep pitched pantile roof. Two storeys and attic. | Brief Description | Barn with pebble flint with red brick quoins and eaves courses. Hipped pantiled roofs. Projecting porch on N. side with segmental-headed door |

| For image, see <u>https://fohhnorfolk.org/</u> | |
|--|--|

| Address / Building Name | The Old Rectory, Letheringsett Hill |
|----------------------------|--|
| Parish | Holt |
| Status | Grade II* |
| List Entry Link | <u>https://historicengland.</u> org.uk/listing/the-list/list- entry/1049316 |
| Brief History | C18 with earlier core |
| Brief Description | House of red brick with stuccoed east facade and roof of black-glazed pantiles. Rear elevations partly rendered flint and brick. |



| Address / Building Name | The Watering, Cley Road, Holt, NR25 7DY |
|----------------------------|--|
| Parish | Holt |
| Status | Proposed Local Listing |
| List Entry Link | N/A |
| Brief History | Pre-1886 |
| Brief Description | House of flint and brick with hipped pantile roof, plaque on front, visible from road. Very Visible |



For image, see List Entry



HIGH STREET

| Address / Building Name | 52 High Street |
|----------------------------|--|
| Status | Grade II |
| List Entry Link | <u>https://historicengland.</u> org.uk/listing/the-list/list- entry/1169461 |
| Brief History | C18 |
| Brief Description | End terrace, two storeys, rendered, timber sash windows and timbre panelled door with toplights. Red clay pantile roof. |

| Address / Building Name | 50 High Street |
|----------------------------|--|
| Status | Grade II |
| List Entry Link | <u>https://historicengland.</u> org.uk/listing/the-list/list- entry/1049311 |
| Brief History | C18 |
| Brief Description | Two terraced houses incorporated in one. Two storey, with step down between the two former houses. Rendered, timber sash windows, timber panelled door with architrave, red clay pantiles. |



| Address / Building Name | 46 High Street |
|----------------------------|---|
| Status | Grade II |
| List Entry Link | https://historicengland. org.uk/listing/the-list/list- entry/1049310 |
| Brief History | 1806 |
| Brief Description | End terrace. Two storeys, red brick, timber sash windows, red clay pantiles. Flint to gable end. Entrance to the side. |



| Address / Building Name | Signpost |
|----------------------------|--|
| Status | Grade II |
| List Entry Link | https://historicengland. org.uk/listing/the-list/list- entry/1169605 |
| Brief History | 1887, previously situated on the Market Place and moved 1920 because for construction of War Memorial. Nicknamed Blind Sam because it originally did not work well. |
| Brief Description | Former fountain/lamppost. Cast iron, black with gold details. Base with inscription plate, fluted column, glazed lamp with decorative metalwork. |

| Address / Building Name | 48 High Street |
|----------------------------|--|
| Status | Grade II |
| List Entry Link | <u>https://historicengland.</u> org.uk/listing/the-list/list- entry/1169460 |
| Brief History | C18 |
| Brief Description | Cottage part of terrace. Two storey, flint to ground floor, red brick above. Timber sash windows and timber panelled door with architrave, red clay pantiles. |



| Address / Building Name | Milestone |
|----------------------------|--|
| Status | Grade II |
| List Entry Link | https://historicengland. org.uk/listing/the-list/list- entry/1049287 |
| Brief History | C18 |
| Brief Description | Obelisk/milestone. Square stone column with inscriptions on each side giving miles to nearby towns. Cornice at to of column and topped with 'pineapple' finial. |







175

HIGH STREET (CONT.)

| Address / Building Name | 38, 40 and 42 High Street |
|----------------------------|---|
| Status | Grade II |
| List Entry Link | <u>https://historicengland.</u> org.uk/listing/the-list/list- entry/1306545 |
| Brief History | C18 |
| Brief Description | Three houses, now all appear in one ownership with Nos. 40 and 42 converted to shop at ground floor. Two storey, rendered, timebr sash windows first floor and three catslide dormers, red clay pantiles. Modern unsympathetic shop front to Nos. 40 and 42. Earlier bay shop front window and timber panelled door with architrave to No. 38. |

| Address / Building Name | 34 and 36 High Street |
|----------------------------|--|
| Status | Grade II |
| List Entry Link | <u>https://historicengland.</u> org.uk/listing/the-list/list- entry/1373737 |
| Brief History | C18 |
| Brief Description | Pair of shops, two storey, hipped red clay pantile roof, rendered walls, timber sash windows to first floor. Shop front to No. 36 central door, flanked by timber windows and pilasters, with fascia above and retractable canvas awning. Shop front to No. 34 has central recessed door, mainly glazed, with flanking oriel shop front windows either side and retractable canvas awning. |

| Address / Building Name | 26 and 28 High Street |
|----------------------------|---|
| Status | Grade II |
| List Entry Link | <u>https://historicengland.</u> org.uk/listing/the-list/list- entry/1049309 |
| Brief History | C19, GF No.26 rebuilt late-C20 |
| Brief Description | Two shops. Two storeys, both rendered with red clay pantiles. Timber sash windows to first floor. Shop front to No.28 is timber with door to side and three windows adjacent, flanked by pilasters and topped by a fascia and retractable canvas awning. Ground floor of No.26 completely rebuilt late-C20 in red brick with dark timber frame to windows. This and the plastic printed fascia sign above are unsympathetic. |
| | |



| Address / Building Name | 24 High Street |
|----------------------------|--|
| Status | Grade II |
| List Entry Link | <u>https://historicengland.</u> org.uk/listing/the-list/list- entry/1373736 |
| Brief History | Late C18 |
| Brief Description | End terrace shop. Two storeys, red clay pantiles with some black glazed. Unsympathetic pebbledash render. Timber sash window to first floor. |





| Address / Building Name | 20 and 22 High Street |
|----------------------------|---|
| Status | Grade II |
| List Entry Link | https://historicengland.org.uk/listing/the-list/list-entry/1049308 |
| Brief History | Late C18 |
| Brief Description | No.22 two storey with catslide dormers indicating attic floor. Unsympathetic pebbledash render. Timber sash windows to first and second floors. Good timber shop front with pilasters, fascia, stall riser and features indicating historic retractable awning. Timber and glazed door to right with semi-circular fanlight. |
| | No.20 is left hand side of a larger building with No. 18. Three storeys, brick painted, with quoins and string courses also in brick. Timber sash windows, timber and glazed recessed |

Timber shop front with simple pilasters and fascia to ground floor.



door in architrave, railings around front area.



176

HIGH STREET (CONT.)

| Address / Building Name | 18 High Street |
|----------------------------|---|
| Status | Grade II |
| List Entry Link | <u>https://historicengland.</u> org.uk/listing/the-list/list- entry/1373735 |
| Brief History | C18 & C19 |
| Brief Description | Right hand side of building with No.20. Three storeys, brick painted, with quoins and string courses also in brick. Timber sash windows, timber and glazed recessed door with arched head. Single glazed pane in arched window to right. |
| | |

| Address / Building Name | Lloyds Bank (No.1) |
|----------------------------|---|
| Status | Grade II |
| List Entry Link | <u>https://historicengland.</u> org.uk/listing/the-list/list- entry/1373738 |
| Brief History | Late C18 |
| Brief Description | Now TSB bank. Two storeys, hipped red clay pantile roof, rendered walls with dentil cornice at first and ground floors. Timber sash windows mainly, though some altered on ground floor to casements with |

| Address / Building Name | 6 and 8 High Street |
|----------------------------|---|
| Status | Grade II |
| List Entry Link | <u>https://historicengland.</u> org.uk/listing/the-list/list- entry/1049307 |
| Brief History | Early C19 |
| Brief Description | Two shops. Three storeys, brick painted, black glazed pantiles, timber sash windows with four blind windows. Shop fronts on ground floor either side of an arched entrance with timber panelled door and fanlight over. Shop front to No. 8 timber framed with pilasters and fascia. To No.6 shop front is more modern in style though not inappropriate, with retractable canvas awning. |



| Address / Building Name | 7, 9 and 11 High Street |
|----------------------------|--|
| Status | Grade II |
| List Entry Link | <u>https://historicengland.</u> org.uk/listing/the-list/list- entry/1049312 |
| Brief History | C18 |
| Brief Description | Two shops. Two storey, gault brick, roof behind parapet. Timber sash windows to first floor. Shop fronts modern, with that to left being not particularly sympathetic in design while to the right slightly more traditional in |

| Address / Building Name | 2 and 4 High Street |
|----------------------------|--|
| Status | Grade II |
| List Entry Link | <u>https://historicengland.</u> org.uk/listing/the-list/list- entry/1049306 |
| Brief History | Early C19 |
| Brief Description | Tow shops. Both two storeys, rendered, red clay pantiles, timber sash windows, two blind windows to No. 2. Central shop door with flanking windows and fascia above to both properties, No.2 with additional timber and glazed door to right. |



| Address / Building Name | 13 and 15 High Street |
|----------------------------|--|
| Status | Grade II |
| List Entry Link | <u>https://historicengland.</u> org.uk/listing/the-list/list- entry/1169480 |
| Brief History | C18 |
| Brief Description | House converted into two shops. Two storeys with attic denoted by dormers. Red brick with quoin and dentil details. Timber sash windows, Classical doorcase with timber panelled door and fanlight over. Matching shop fronts flanking door |

decorative toplights. Classical style doorcases with modern doors.



slightly more traditional in appearance, though both could be improved by better signage. Central timber plank door between shop fronts.



shop fronts flanking door, likely C20 but good quality. Pilasters and fascia, side doors, decorative mullions to sides and tops of shop windows.



HIGH STREET (CONT.)

| Address / Building Name | Kings Head Public House |
|----------------------------|--|
| Status | Grade II |
| List Entry Link | <u>https://historicengland.</u> org.uk/listing/the-list/list- entry/1373739 |
| Brief History | Early C18 |
| Brief Description | Still in use as public house. Two storeys, rendered, black glazed pantile roof, timber sash windows, with curved two storey bay window to right, timber panelled door with architrave. Good painted lettering and projecting hanging sign. |
| | |

| Address / Building Name | 27 and 29 High Street |
|----------------------------|--|
| Status | Grade II |
| List Entry Link | <u>https://historicengland.</u> org.uk/listing/the-list/list- entry/1169491 |
| Brief History | Early C19 |
| Brief Description | Shop (vacant in 2020). Two storey, brick with brick quoin detail, timber sash windows, roof behind parapet. Modern shopfront to ground floor, timber though metal sliding door less appropriate. |
| | |

| Address / Building Name | 21 and 23 High Street |
|----------------------------|---|
| Status | Grade II |
| List Entry Link | https://historicengland.org.uk/listing/the-list/list-entry/1169491 |
| Brief History | C18 |
| Brief Description | House converted to shop, with additional shop added to the side. Main house two storey, grey and red brick, lintels rendered and painted (unsympathetic), red clay pantiles, timber sash windows, central timber and glazed door with architrave. To left is inserted shop front with timber and glazed door and flaking window with fascia above. Single storey shop to side with good historic shop front, flanking pilasters, fascia above, central door, brick parapet above. |





Contents Appendices Back

| Address / Building Name | 33 High Street |
|----------------------------|---|
| Status | Grade II |
| List Entry Link | <u>https://historicengland.</u> org.uk/listing/the-list/list- entry/1169500 |
| Brief History | Mid C19 |
| Brief Description | Shop. Gable end facing street in polychrome brick with Gothic feel. Timber sash windows. Good timber shop front to ground floor with central door and decorative arched timber mullions to the windows. |

| Address / Building Name | High Silver |
|----------------------------|---|
| Status | Grade II |
| List Entry Link | <u>https://historicengland.</u> org.uk/listing/the-list/list- entry/1049314 |
| Brief History | C18/19 |
| Brief Description | House, side on to the street with entrance on west side. Two storey, rendered, timber sash windows, Fluted columns and entablature forming porch to entrance door. Bay windows also added on west side. |
| Sector Astronomy of the | |







HIGH STREET (CONT.)

| Address / Building Name | 39 High Street |
|----------------------------|--|
| Status | Grade II |
| List Entry Link | <u>https://historicengland.</u> org.uk/listing/the-list/list- entry/1169511 |
| Brief History | C18 |
| Brief Description | House. Two storey with attic floor denoted by catslide dormers. Black glazed pantiles, rendered walls, timber sash windows, timber and glazed panelled door with architrave. Single storey extension to right. |
| | 4 |

| | | F |
|--|-----|---|
| | ġ.t | |

MARKET PLACE

| Address / Building Name | 1 Market Place |
|----------------------------|--|
| Status | Grade II |
| List Entry Link | <u>https://historicengland.</u> org.uk/listing/the-list/list- entry/1049320 |
| Brief History | Early C19 with ground floor rebuilt C20 |
| Brief Description | Shop. Two storeys, hipped roof with black glazed pantiles, red brick, timber sash windows. Much of the ground floor rebuilt in late-C20 with red ceramic tiles to corner column and pilasters. |

| Address / Building Name | 30 High Street (Richard Scott Antiques) |
|----------------------------|--|
| Status | Locally Listed Building |
| List Entry Link | N/A |
| Brief History | C18 or early C19 |
| Brief Description | Shop. Single storey with pediment. Timber sash windows, timber and glazed door in architrave. |



| Address / Building Name | 3 and 3A Market Place |
|----------------------------|---|
| Status | Grade II |
| List Entry Link | <u>https://historicengland.</u> org.uk/listing/the-list/list- entry/1373740 |
| Brief History | Early C19 |
| Brief Description | Shop set on corner. Two storeys, black glazed pantiles, painted brick, timber sash windows, timber shop fronts to ground floor. That to No.3 is particularly goo with decorative pilasters, pediment above door set on corner containing barometer, clock face above. |

| 5 Market Place |
|--|
| Grade II |
| N/A |
| C18 |
| Shops. Gault brick building with pantile roof and gault brick chimneys. Two shop fronts to the ground floor. Timber sash windows under flat brick arches to the first floor. Modillion cornice to eaves. |
| |







179

MARKET PLACE (CONT.)

| Address / Building Name | 11 and 13 Market Place |
|----------------------------|---|
| Status | Grade II |
| List Entry Link | <u>https://historicengland.</u> org.uk/listing/the-list/list- entry/1049321 |
| Brief History | C18 |
| Brief Description | Shop (formerly two converted into one). Two storey with attic denoted by dormers, hipped roof with black glazed pantiles, timber sash windows, good shop front on ground floor featuring ionic columns, slender columned mullions and side doors. |

| Address / Building Name | 17, 19 and 21 Market Place |
|----------------------------|---|
| Status | Grade II |
| List Entry Link | <u>https://historicengland.</u> org.uk/listing/the-list/list- entry/1169565 |
| Brief History | Early C19 |
| Brief Description | Two shops and office. Three storeys, black glazed pantiles, gault brick, timber sash windows, timber panelled door with fanlight between shop fronts. Larger shop front to left is late-C20 with chamfered windows to recessed central entrance, flanking pilasters and fascia above. To right is smaller shop front with modern glazed window and Dutch canopy. |

| Address / Building Name | 23 Market Place |
|----------------------------|---|
| Status | Grade II |
| List Entry Link | <u>https://historicengland.</u> org.uk/listing/the-list/list- entry/1049322 |
| Brief History | Early/mid C19, with mid/late C19 shop front |
| Brief Description | Shop. Two storey, black glazed pantiles, painted brick, timber sash windows, central door with flanking shop windows with slender columned mullions and retractable canvas awning. |



| Address / Building Name | 27 Market Place |
|----------------------------|--|
| Status | Grade II |
| List Entry Link | <u>https://historicengland.</u> org.uk/listing/the-list/list- entry/1169572 |
| Brief History | C18 |
| Brief Description | Detached shop. Two storeys with attic denoted by window in gable end. Black glazed pantiles, unsympathetic pebbledash render, timber sash windows, mid-C20 bay window shop fronts. Dutch canopies with bulky timber housings, large |



| Address / Building Name | 31 and 33 Market Place |
|----------------------------|--|
| Status | Grade II |
| List Entry Link | <u>https://historicengland. org.uk/listing/the-list/list- entry/1373741</u> |
| Brief History | C18 |
| Brief Description | Shop (vacant in 2020 but under renovation). Two storeys, red clay pantiles, rendered, timber sash windows, timber shop fronts to south and west sides. |



| Address / Building Name | 35 Market Place |
|----------------------------|---|
| Status | Grade II |
| List Entry Link | <u>https://historicengland.</u> org.uk/listing/the-list/list- entry/1169578 |
| Brief History | C18 and later |
| Brief Description | Shops. Main part two storeys, red pantile roof, painted brick, timber sash windows, modern shop front to ground floor u=with unsympathetic signage. Single storey lean-to shop to right hand side with timber and glazed door and casement |

volume of signage in windows and security grille could all be improved.





window to shop.



MARKET PLACE (CONT.)

| Address / Building Name | Holt War Memorial |
|----------------------------|---|
| Status | Grade II |
| List Entry Link | <u>https://historicengland.</u> org.uk/listing/the-list/list- entry/1407823 |
| Brief History | 1921 – Later Additions. 2010 restoration |
| Brief Description | War Memorial. Stone with wide plinth topped with column and carved cross. Inscriptions around the base with names of fallen soldiers. |

| Address / Building Name | School House |
|----------------------------|--|
| Status | Grade II |
| List Entry Link | <u>https://historicengland.</u> org.uk/listing/the-list/list- entry/1049323 |
| Brief History | 1858 |
| Brief Description | School building, replaced Elizabethan building in a similar style. Two storeys with attics. E-plan with projecting side wigs. Dark red brick with brick mouldings. Red clay tiles. Timber casement windows, including bay window to north projecting wing. Door to south in recessed porch under pointed arch architrave. Further ranges to the rear. |



| Address / Building Name | 14 Market Place |
|----------------------------|---|
| Status | Grade II |
| List Entry Link | https://historicengland. org.uk/listing/the-list/list- entry/1306472 |
| Brief History | C18 |
| Brief Description | Gallery. Two storeys, hipped roof with pantiles, rendered, timber sash windows, timber and glazed door in pedimented architrave, ground floor window is shallow bay with cornice above. |



| Address / Building Name | 12 Market Place |
|----------------------------|--|
| Status | Grade II |
| List Entry Link | <u>https://historicengland.</u> org.uk/listing/the-list/list- entry/1049319 |
| Brief History | C18 with mid-C20 shop front |
| Brief Description | Shop, part of Bakers and Larners to right. Two story with attic, black glazed pantile roof, rendered, timber sash window. Good quality mid-C20 shop front with fascia with glided lettering. |

| Address / Building Name | Fighting Henry Public House (No. 2 Station Road) |
|----------------------------|--|
| Status | Grade II |
| List Entry Link | <u>https://historicengland.</u> org.uk/listing/the-list/list- entry/1169633 |
| Brief History | C18 |
| Brief Description | Now shop. Two storeys with attics denoted by dormers. Red glazed pantiles, rendered, timber casement windows, two timber and glazed doors set in architraves. Single storey extension to the left. |



| Address / Building Name | 10 Market Place |
|----------------------------|--|
| Status | Grade II |
| List Entry Link | <u>https://historicengland.</u> org.uk/listing/the-list/list- entry/1306469 |
| Brief History | C18 |
| Brief Description | Shop, part of Bakers and Larners which connects to No. 8 behind an alley. Part two and part three storeys. Black glazed pantiles, red brick, Ground floor shop front projecting slightly at west end. Features recessed door and timber and brick |







181

MARKET PLACE (CONT.)

| Address / Building Name | 8 Market Place |
|----------------------------|---|
| Status | Grade II |
| List Entry Link | https://historicengland.org.uk/listing/the-list/list-entry/1049318 |
| Brief History | Early C18, restored 1977 |
| Brief Description | Bakers and Lerner shop. Two storey, with left hand side projecting forward. Black glazed pantiles, red brick, timber sash windows, timber shop fronts, that to right projecting forward to line of right hand building. |
| | |



| Address / Building Name | 2 Market Place |
|----------------------------|---|
| Status | Grade II |
| List Entry Link | https://historicengland. org.uk/listing/the-list/list- entry/1049317 |
| Brief History | C18 |
| Brief Description | Shop. Two storey. Mix of red clay and black glazed pantiles. Rendered, timber sash windows. Timber shop front to right hand side of ground floor, timber door to left of this with louver over. |
| | |



| Address / Building Name | 15 Market Place |
|----------------------------|--|
| Status | Locally Listed |
| List Entry Link | N/A |
| Brief History | Late Victorian or Edwardian |
| Brief Description | Office. Narrow two storey building. Stone and red brick to ground floor, mock timber framing to first floor, red clay tile roof. Stone or timber mullioned windows, with leaded toplights. Recessed door with brass name plate of original occupiers to right. |



| Address / Building Name | Feathers Hotel |
|----------------------------|--|
| Status | Grade II |
| List Entry Link | <u>https://historicengland.</u> org.uk/listing/the-list/list- entry/1169534 |
| Brief History | C18 |
| Brief Description | Public house. Two storeys with attics denoted by dormer. Mix of red clay and black glazed pantiles. Rendered, timber sash windows, two timber panelled doors win architraves. |



SHIREHILL PLAIN

| Address / Building Name | 1, 3 and 5 Shirehall Plain | Ac |
|----------------------------|--|----|
| Status | Grade II | St |
| List Entry Link | <u>https://historicengland.</u> org.uk/listing/the-list/list- entry/1049289 | Li |
| Brief History | Late C17 – Possibly earlier core. C20 additions. | Bi |
| Brief Description | Café, deli and hotel. Two storey with attics denoted by dormers. Flint and brick walls with brick around windows. Pantile roof with brick chimneys. Timber casements to dormers timber sash windows to first floor, plus two small brick framed windows which are earlier. Additional brick mullioned window on ground floor. Timber sash bay window and timber framed French window to ground floor. Timber and glazed door with architrave. To left is shop front with central door, sash windows and a fascia board projecting above. Good glided lettering. | D |
| | | |
| A STREET | | |

| Address / | The Shirehall |
|-------------------|--|
| Building Name | |
| Status | Grade II |
| List Entry Link | <u>https://historicengland.</u> org.uk/listing/the-list/list- entry/1169620 |
| Brief History | C18 with later additions |
| Brief Description | Former Shirehall now offices. Two storey, rendered with pantile roof. Quoins to edges. Sash windows to ground and first floor. Timber and glazed shop front to left. Gable end to east has sash windows on ground floor, with a timber and glazed door with arched fanlight above, doorcase with quoins. Arched window surrounded by quoins on second floor. Rear fairly plain, with two sash and two small casement windows. Several added downpipes are unsympathetic. |
| | |





| Address / Building Name | Shire House/Shire Cottage |
|----------------------------|------------------------------|
| Status | Locally Listed |
| List Entry Link | N/A |
| Brief History | C19 |
| Brief Description | Shire House is a shop, Shire |

Cottage is a residence. Semidetached units with brick dentil cornice, modern pantile roof and two red brick chimneys. Red brick principal façade with flint cobble walls with red brick dressings to other elevations. Chamfered corner to the junction with Albert Street. Timber doors and sash and casement windows with bay shop windows to ground floor.



Contents Appendices Back

SHIREHILL PLAIN (CONT.)

| Address / Building Name | 4 Albert Street |
|----------------------------|---|
| Status | Grade II |
| List Entry Link | <u>https://historicengland.</u> org.uk/listing/the-list/list- entry/1049328 |
| Brief History | Early C19 |
| Brief Description | Shop. Two storey. Pebbledash render, black glazed pantile roof with brick chimney. Two timber sash windows to first floor with one blind window. Timber shop front to ground floor with central door. |

| Address / Building Name | Osokozi, 6 Bull Street |
|----------------------------|---|
| Status | Grade II |
| List Entry Link | <u>https://historicengland.</u> org.uk/listing/the-list/list- entry/1049329 |
| Brief History | C18 |
| Brief Description | Shop. Two storey. Rendered, red clay pantile roof with brick chimney. Timber casement and sash windows. Timber and glazed central front door. |

| Address / Building Name | 1 Bull Street |
|----------------------------|---|
| Status | Grade II |
| List Entry Link | <u>https://historicengland.</u> org.uk/listing/the-list/list- entry/1168890 |
| Brief History | Early C19 |
| Brief Description | House, formerly the Old Paul Fry public house. Two storey. Rendered with quoins to edges and around openings. Black glazed pantile roof with brick chimney. Timber sash windows timber and glazed door. Attractive metal sign showing a man and 'The Old Paul Fry' above door. |




| Address / | 3 Bull Street |
|-------------------|--|
| Building Name | |
| Status | Grade II |
| List Entry Link | <u>https://historicengland.</u> org.uk/listing/the-list/list- entry/1049337 |
| Brief History | C18 Later addition to north |
| Brief Description | Shop, formerly two cottages. Two storey. Flint and red brick. Hipped red clay pantile roof. Timber sash windows, with two blind windows to first floor. Two timber and glazed doors. Painted timber fascia above left hand door and window is sympathetic. |



| Address / Building Name | 5-11 Albert Street |
|----------------------------|---|
| Status | Locally Listed |
| List Entry Link | N/A |
| Brief History | Late Victorian or Edwardian |
| Brief Description | Row of four shops. All two storeys. Nos. 5-7 painted brick with hipped red clay pantile roof. Timber sash windows with two blind windows to the first floor. Three timber shop fronts, good quality though modern. No. 11 rendered with side wall flint. Hipped red clay pantile roof with gault brick chimney. Timber shop front |

| 0 | |
|---|--|
| | |

| Address / Building Name | 13 Albert Street |
|----------------------------|--|
| Status | Locally Listed |
| List Entry Link | N/A |
| Brief History | Early C19 |
| Brief Description | Former shop now house. Two storey, red brick, red clay pantile roof, brick chimney. Timber sash windows to first floor with one blind window. Attractive timber shop front to the ground floor with central recessed entrance and timber sash windows either side. |



with chamfered corner where door is located. Top hung uPVC windows are unsympathetic.





BULL STREET

| Address / Building Name | 27 Bull Street |
|----------------------------|---|
| Status | Grade II |
| List Entry Link | <u>https://historicengland.</u> org.uk/listing/the-list/list- entry/1049338 |
| Brief History | C18 |
| Brief Description | Office. Two storey. Rendered, pantiles, brick chimneys. Timber sash windows and timber/ glazed door with architrave. To right is timber shop front. |

| Address / Building Name | 37 Bull Street |
|----------------------------|--|
| Status | Grade II |
| List Entry Link | <u>https://historicengland.</u> org.uk/listing/the-list/list- entry/1168892 |
| Brief History | C19 |
| Brief Description | Two shops (one to the left vacant in 2020). Flint with red brick dressings, red clay pantile roof and brick chimney. Timber sash windows to first floor. Two windows and entrance on ground floor likely modern updates. Windows are wide with shallow arched heads, timber casements. Entrance is recessed with doors opening either side into the two shops. Modern tiled steps. Painted timber signs and fascia boards sympathetic. |

| Address / Building Name | 39 Bull Street |
|----------------------------|---|
| Status | Grade II |
| List Entry Link | <u>https://historicengland.</u> org.uk/listing/the-list/list- entry/1049339 |
| Brief History | C18 |
| Brief Description | Shop with ranges behind probably originally stables, now residence. Two storey. Rendered. Hipped red clay pantile roof. Mixture of window designs, mainly different forms of casement window, all timber. Timber shop fronts to south and east sides. |







| Address / Building Name | Hanworth House |
|----------------------------|--|
| Status | Grade II |
| List Entry Link | <u>https://historicengland.</u> org.uk/listing/the-list/list- entry/1168900 |
| Brief History | Mid C18 - 1744 |
| Brief Description | Office, formerly house. Three storeys. Red brick with brick quoins, lintels and architrave to door. Black glazed pantiles and |

| Address / Building Name | 45 and 47 Bull Street |
|----------------------------|---|
| Status | Grade II |
| List Entry Link | https://historicengland.org.uk/listing/the-list/list-entry/1049340 |
| Brief History | Early C19 |
| Brief Description | Office and shop. Both two storey, red brick, black glazed pantile roof, brick chimneys, timber sash windows. No. 45 has two shops to ground floor with mid-late C20 shop fronts, retractable canvas awnings. Printed fascias above could be improved by being painted timber. No.47 retains windows to ground floor with central timber and glazed door with fanlight under brick arch. |

brick chimneys. Timber sash windows, timber and glazed door.







BULL STREET (CONT.)

| Address / Building Name | 49 and 49A Bull Street |
|----------------------------|--|
| Status | Grade II |
| List Entry Link | <u>https://historicengland.</u> org.uk/listing/the-list/list- entry/1168906 |
| Brief History | C18 |
| Brief Description | Shop. Two storey. Rendered, black glazed pantile roof. Sash windows and one blind window to first floor. Blind window has timber boards across. Timber and glazed door to ground floor with bracketed timber architrave. Timber shop front. |

| Address / Building Name | 8 Bull Street |
|----------------------------|--|
| Status | Grade II |
| List Entry Link | https://historicengland. org.uk/listing/the-list/list- entry/1049341 |
| Brief History | Early C19 |
| Brief Description | Shop. Two storey with attic denoted by dormers. Red brick, pantile roof, bracketed cornice. Timber sash windows with one blind window to first floor. Blocked window on ground floor with wipe-clean sign board (unsympathetic). Mid- late C20 shop front with tiled pilasters. Blank door in recess to the side. Multiple window stickers and printed fascia unsympathetic. |
| | |

| Address / Building Name | Praze Cottage |
|----------------------------|---|
| Status | Grade II |
| List Entry Link | <u>https://historicengland.</u> org.uk/listing/the-list/list- entry/1049342 |
| Brief History | C18 |
| Brief Description | House. Two storeys. Rendered, hipped red clay pantile rood. First floor has Venetian window with timber frame. Ground floor timber and glazed door in recess, with arched fanlight over and flanking timber framed windows. Paint/render in poor condition. |
| - | |







WHITE LION STREET AND FISH HILL

| Address / Building Name | 13 Fish Hill | Ado Bui |
|----------------------------|--|------------|
| Status | Grade II | Sta |
| List Entry Link | <u>https://historicengland.</u> org.uk/listing/the-list/list- entry/1373714 | List |
| Brief History | Early/Mid C19 | Brie |
| Brief Description | Office. Two storey. Red brick, black glazed pantile roof. Timber sash windows with one blind window to first floor which is rendered (render in poor condition). Timber and glazed door. | Brie |
| | | |

| Address / Building Name | 8 Fish Hill |
|----------------------------|--|
| Status | Grade II |
| List Entry Link | <u>https://historicengland.</u> org.uk/listing/the-list/list- entry/1049304 |
| Brief History | C18 with later additions |
| Brief Description | Vacant shop. Two storey. Unusual in being set on an 'island' surrounded by roads. Rendered, with first floor to west side having mock timber framing. Red clay pantiles. Timber sash windows to first floor, north elevation and ground floor south gable. Unsympathetic late C20 projecting windows to west and south sides. Timber panelled doors on south and east sides, with timber architraves. Gabled porch added to west side with mock timber framing and modern timber and glazed door. |
| | |

| Address / Building Name | White Lion Public House |
|----------------------------|---|
| Status | Grade II |
| List Entry Link | <u>https://historicengland.</u> org.uk/listing/the-list/list- entry/1049292 |
| Brief History | C18 and later |
| Brief Description | Former public house, now shop Two storeys. Rendered, black glazed pantile roof with brick chimney. Timber casement windows to first floor and widened timber shop windows on ground floor. Two timber and glazed doors flanked by fluted pilasters. Distinctive hanging pub sign on corner in metal with decorative ironwork. |



| Address / Building Name | Wansbeck House |
|----------------------------|---|
| Status | Grade II |
| List Entry Link | https://historicengland.org.uk/listing/the-list/list-entry/1169660 |
| Brief History | C18 |
| Brief Description | Former house, now three shops. Two storeys. Pebbledash render, brick cornice. Red clay pantile roof. Timber sash windows. Timber shop fronts of various designs. Signage not very sympathetic |

sympathetic.



WHITE LION STREET AND FISH HILL (CONT.)

| Address / Building Name | Nelson House |
|----------------------------|--|
| Status | Grade II |
| List Entry Link | <u>https://historicengland.</u> org.uk/listing/the-list/list- entry/1049291 |
| Brief History | C18 |
| Brief Description | Office. Two storeys with attic denoted by dormer. Rendered, red clay pantile roof with rendered chimney. Timber sash windows, with casements to dormers. Larger timber shop front window to left. Large central porch with timber and glazed door. |
| | |

| 22 | | |
|------|---|--|
| cuts | A | |
| | | |

| Address / Building Name | 3 and 5 Fish Hill |
|----------------------------|--|
| Status | Grade II |
| List Entry Link | https://historicengland. org.uk/listing/the-list/list- entry/1169433 |
| Brief History | C18 |
| Brief Description | Shop. Two storeys. Rendered. Black glazed pantile roofs with attic floors denoted by dormers with timber casements. Central timber and glazed door, with flanking square bay windows with timber sash and casement windows. Timber fascia board above. |

| Address / Building Name | Janaway House |
|----------------------------|---|
| Status | Grade II |
| List Entry Link | <u>https://historicengland.</u> org.uk/listing/the-list/list- entry/1169650 |
| Brief History | C18 |
| Brief Description | Two shops. Two storeys with smaller element projecting out on left hand side containing one of the shops. Rendered, red clay pantile roof, brick chimneys. Timber sash windows timber shop fronts with Dutch canopies. |



| Address / Building Name | 1 Fish Hill |
|----------------------------|--|
| Status | Grade II |
| List Entry Link | <u>https://historicengland.</u> org.uk/listing/the-list/list- entry/1049346 |
| Brief History | C18 and later |
| Brief Description | Shop. Two storey with attic floor denoted by dormers. Rendered with brick cornice. Timber sash windows. Timber shop front with arched detail to mullions and central timber and glazed door. |

| Address / Building Name | Premises occupied by Spar Foodmarket (No. 4 Fish Hill) |
|----------------------------|---|
| Status | Grade II |
| List Entry Link | <u>https://historicengland.</u> org.uk/listing/the-list/list- entry/1049347 |
| Brief History | C18 and later |
| Brief Description | Restaurant. Two storeys. Rendered, red clay pantile roof. Metal casement window to north, timber sash windows to west. Timber shop fronts with timber and glazed door to west. |



| Address / Building Name | Former Post Office |
|----------------------------|--|
| Status | Locally Listed |
| List Entry Link | N/A |
| Brief History | Inter-War |
| Brief Description | Former post office, now shop. Single storey. Red brick, red clay pantile roof. Dutch gables to east and west ends. Central door with stone architrave. Modern timber door. Timber sash windows to left, timber windows with adaptations to right. Stickers/signage in windows is unsympathetic. |







CROMER ROAD

| Address / Building Name | 13 Cromer Road |
|----------------------------|---|
| Status | Grade II |
| List Entry Link | <u>https://historicengland.</u> org.uk/listing/the-list/list- entry/1306563 |
| Brief History | Late C18 |
| Brief Description | Two cottages. Two storeys. Painted flint, red clay pantile roof with brick chimney. No. 13A (left) has uPVC windows and door. No. 13B (right) has timber and glazed door, timber sash window on ground floor, timber casement window first floor. |
| | |

| Address / Building Name | 29 Cromer Road |
|----------------------------|--|
| Status | Grade II |
| List Entry Link | <u>https://historicengland.</u> org.uk/listing/the-list/list- entry/1049344 |
| Brief History | Early C19 |
| Brief Description | House. Two storey. Red brick black glazed pantile roof, brick chimneys, timber sash windows with timber shutters on first floor. Panelled timber door with fanlight and architrave. |



CHURCH STREET

| Address / Building Name | 3 Church Street |
|----------------------------|--|
| Status | Grade II |
| List Entry Link | <u>https://historicengland.</u> org.uk/listing/the-list/list- entry/1373751 |
| Brief History | C18 |
| Brief Description | Shop. Two storeys. Pebbledash render, concrete (?) tile roof. Timber sash windows on first floor, timber framed window on ground floor. Shop front consisting of timber bay window, timber and glazed door flanked by pilasters, both |

| Address / Building Name | Parish Church of St Andrew |
|----------------------------|---|
| Status | Grade II* |
| List Entry Link | <u>https://historicengland.</u> org.uk/listing/the-list/list- entry/1306557 |
| Brief History | C14 and much later. Restored 1864 |
| Brief Description | Church. Typical layout with tower at west end. Flint with stone dressings. Gothic style including pointed arches to doors and windows. Tracery to windows. Panelled timber |

| Address / Building Name | Holt Library |
|----------------------------|---|
| Status | Locally Listed |
| List Entry Link | N/A |
| Brief History | c.1800 |
| Brief Description | Library, former stables. One and a half storeys. Flint with gault brick dressings, slate roof, timber sash windows to ground door, timber framed semi-circular windows on first floor. Modern timber and glazed doors, plus modern single storey extension unsympathetic. |

topped with cornice and timber fascia board.



doors. Clock on west end. To south is C21 church hall with curved roof. Uses flint and stone in a modern design.





189

STATION ROAD

| Address / Building Name | 4 and 6 Station Road |
|----------------------------|---|
| Status | Grade II |
| List Entry Link | <u>https://historicengland.</u> org.uk/listing/the-list/list- entry/1373767 |
| Brief History | Late C18 |
| Brief Description | Cottage. Two storey. Painted bruck, hipped black glazed pantile roof with brick chimney. Timber sash windows and timber door. |
| | |

| Address / Building Name | 8 Station Road |
|----------------------------|---|
| Status | Grade II |
| List Entry Link | <u>https://historicengland.</u> org.uk/listing/the-list/list- entry/1169644 |
| Brief History | C18 |
| Brief Description | Shops. Two storey. Rendered with brick cornice. Hipped black glazed pantile roof. Timber sash windows to first floor and wider timber framed shop windows on ground floor. Timber and glazed door with architrave. Printed fascia boards unsympathetic. |

| Address / Building Name | Shrublands |
|----------------------------|---|
| Status | Grade II |
| List Entry Link | <u>https://historicengland.</u> org.uk/listing/the-list/list- entry/1373768 |
| Brief History | Early C19 |
| Brief Description | House. Two storey. Gault brick, pantile roof, brick chimneys. Timber sash windows, timber panelled door with fanlight. |







| Address / Building Name | Former Police Station (No. 32a Station Road) |
|----------------------------|--|
| Status | Adopted Locally Listed |
| List Entry Link | N/A |
| Brief History | 1855 |
| Brief Description | House, former police station. Two storeys. Brick part rendered on north elevation, slate roof, brick chimney, timber sash windows. Doors not seen. |



| Address / Building Name | 12 – 18 Station Road |
|----------------------------|--|
| Status | Grade II |
| List Entry Link | https://historicengland.org.uk/listing/the-list/list-entry/1049290 |
| Brief History | C18 |
| Brief Description | Row of four cottages. Two storeys. Nos. 12, 14, and 18: flint with brick dressings, timber panelled doors, interesting metal framed casement windows with pointed arch details, except ground floor No. 12 which is timber framed with pointed arch. No. 16 rendered, timber and glazed door, timber casement windows. All red clay pantiles and brick chimneys. |
| 1 | |



NORWICH ROAD

| Address / Building Name | Barn Cottage |
|----------------------------|---|
| Status | Grade II |
| List Entry Link | <u>https://historicengland.</u> org.uk/listing/the-list/list- entry/1049283 |
| Brief History | C18/ early C19 |
| Brief Description | House. One storey with attics denoted by dormers. Painted flint and brick, red clay pantile roofs brick chimney. Timber casement windows timber door. |



| Address / Building Name | 27 and 29 Norwich Road |
|----------------------------|---|
| Status | Grade II |
| List Entry Link | https://historicengland. org.uk/listing/the-list/list- entry/1373764 |
| Brief History | C18/ early C19 |
| Brief Description | Houses. Both two storey, hipped red clay pantile roof. No.27 flint and red brick dressings timber sash windows. No.29 refaced with brick (painted), timber sash windows. |

| Address / Building Name | 3 Norwich Road |
|----------------------------|---|
| Status | Grade II |
| List Entry Link | <u>https://historicengland.</u> org.uk/listing/the-list/list- entry/1373763 |
| Brief History | C18/ early C19 |
| Brief Description | House. Two storey. Flint and brick red clay pantile roof, rendered chimney, timber casement window, timber door. |



| Address / Building Name | 37 and 39 Norwich Road |
|----------------------------|---|
| Status | Grade II |
| List Entry Link | https://historicengland. org.uk/listing/the-list/list- entry/1049285 |
| Brief History | Probably C18 – C18/19 additions to rear |
| Brief Description | Two houses. Two storeys. Rendered, red clay pantile roof, brick chimneys, timber sash windows, timber panelled doors in simple architraves. |

| Address / Building Name | 5 Norwich Road |
|----------------------------|---|
| Status | Grade II |
| List Entry Link | <u>https://historicengland.</u> org.uk/listing/the-list/list- entry/1049284 |
| Brief History | C18 or early C19 |
| Brief Description | House. Two storey. Rendered, with flint south wall. Red clay pantile roof with brick chimneys. Timber sash windows, timber panelled door with timber doorcase. |



| Address / Building Name | Bacon's House |
|----------------------------|---|
| Status | Grade II |
| List Entry Link | https://historicengland. org.uk/listing/the-list/list- entry/1049286 |
| Brief History | Early C18, owned in 1703. C19 additions |
| Brief Description | Two houses. Two storeys with attic floor denoted by dormers. Rendered, slate roof, brick chimneys, timber sash windows, timber panelled door with fanlight and pedimented architrave to left, timber and glazed door with pedimented architrave to right. |







191

NORWICH ROAD (CONT.)

| Address / Building Name | Garden Wall Fronting No. 41 Norwich Road |
|----------------------------|---|
| Status | Grade II |
| List Entry Link | <u>https://historicengland.</u> org.uk/listing/the-list/list- entry/1373765 |
| Brief History | Probably C19 |
| Brief Description | Red brick and flint wall, with iron railings to west, with wrought iron piers. Wall continues south to roundabout. |

| Address / Building Name | Old Stables at No. 41-43 Norwich Road |
|----------------------------|---|
| Status | Locally Listed |
| List Entry Link | N/A |
| Brief History | C18 |
| Brief Description | Stables, now houses. Mix of one and two storeys. Red brick and flint walls, red clay pantile roofs. South elevation not visible. Small timber casement windows to north and west. Timber garage door to west end. |

| Address / Building Name | Holt Community Primary School |
|----------------------------|--|
| Status | Locally Listed |
| List Entry Link | N/A |
| Brief History | 1928 |
| Brief Description | School. Single storey. Red brick with buff terracotta dressings. Four gables to south end with tall windows, probably uPVC frames (unsympathetic). Porch with timber panelled double door on east side with buff terracotta doorcase. Timber casement windows on east side. Tile roof. Red and black brick piers, with low wall topped by railings to boundary. |



LETHERINGSETT HILL

| Address / Building Name | Hill House |
|----------------------------|--|
| Status | Grade II |
| List Entry Link | <u>https://historicengland.</u> org.uk/listing/the-list/list- entry/1049315 |
| Brief History | C18 |
| Brief Description | House. Two storeys. Red brick with brick quoins and strong courses. Black glazed pantile roof, brick chimneys. Timber sash windows. Timber panelled door with fanlight in architrave. |

No photo available

| Address / Building Name | Methodist Church |
|----------------------------|---|
| Status | Grade II |
| List Entry Link | https://historicengland. org.uk/listing/the-list/list- entry/1373766 |
| Brief History | 1862 |
| Brief Description | Church. Two storey with turret to north-east corner. Polychrome brickwork, slate roof to nave, fishscale tiles to turret. Gothic windows with stone mullions and leaded glass. Polychrome brick boundary wall. |







NEW STREET

| Address / Building Name | 11 New Street |
|----------------------------|---|
| Status | Grade II |
| List Entry Link | <u>https://historicengland.</u> org.uk/listing/the-list/list- entry/1169595 |
| Brief History | Early C19 with later additions |
| Brief Description | House. Two storey. Flint with red brick dressings, pantile roof, brick chimney, timber sash windows, timber panelled door with timber framed side and fanlights. |
| | |

| Address / Building Name | 33 New Street |
|----------------------------|--|
| Status | Grade II |
| List Entry Link | https://historicengland. org.uk/listing/the-list/list- entry/1049282 |
| Brief History | Early C19 |
| Brief Description | House. Three storeys. Gault brick with ground floor painted. Black glazed pantile roof. Timber sash windows, except for two blind windows on second floor, timber panelled door with fanlight. |



| Address / Building Name | 17-27 New Street |
|----------------------------|---|
| Status | Grade II |
| List Entry Link | https://historicengland.org.uk/listing/the-list/list-entry/1373743 |
| Brief History | Early C19 |
| Brief Description | Row of cottages. No.17 facing on to New Street, the rest facing north onto a yard. Two storey. Red brick and flint with pantile roof and brick chimneys. Timber sash windows and timber panelled door to No.17. Timber casement windows and timber and glazed doors to the rest. All doors have ogee shaped doorcase. |



| Address / Building Name | 35 New Street |
|----------------------------|--|
| Status | Grade II |
| List Entry Link | https://historicengland. org.uk/listing/the-list/list- entry/1373762 |
| Brief History | Early C19 |
| Brief Description | House. Two storeys. Flint with red brick dressings, black glazed pantile roof, brick chimneys, bracketed cornice, timber sash windows, timber and glazed panelled door with architrave. |





| Address / Building Name | 28 New Street |
|----------------------------|--|
| Status | Grade II |
| List Entry Link | https://historicengland. org.uk/listing/the-list/list- entry/1049325 |
| Brief History | Early C19 |
| Brief Description | House. Two storeys. Red brick, black glazed pantile roof, brick chimney, bracketed cornice, timber sash windows, timber panelled door with architrave. |



NEW STREET (CONT.)

| Address / Building Name | Pear Tree Cottage |
|----------------------------|---|
| Status | Grade II |
| List Entry Link | <u>https://historicengland.</u> org.uk/listing/the-list/list- entry/1169593 |
| Brief History | Early C19 |
| Brief Description | House. Two storeys. Red brick, black glazed pantile roof, brick chimneys, bracketed cornice, timber sash windows, timber and glazed panelled door with architrave. |



| Address / Building Name | St John Hall |
|----------------------------|--|
| Status | Grade II |
| List Entry Link | https://historicengland. org.uk/listing/the-list/list- entry/1373742 |
| Brief History | 1838. 1893 Restoration |
| Brief Description | Church, then Masonic hall, now house. Two storey. Gault brick with pilasters and string courses in brick. Flint to side walls. Roof not visible. Arched timber framed windows with leaded stained glass to west, timber sash windows to sides. Timber and glazed double door in recessed with cornice above and flanking columns. Two plaques: 'Weslevan Chapel 1838' and |

| Address / Building Name | Cranmer House |
|----------------------------|---|
| Status | Grade II |
| List Entry Link | <u>https://historicengland.</u> org.uk/listing/the-list/list- entry/1049324 |
| Brief History | Early C19 |
| Brief Description | House. Two storeys. Painted brick, black glazed pantile roof, brick chimneys, bracketed cornice, timber sash windows, one blind window on first floor, timber and glazed panelled door with architrave. |



| Address / Building Name | 16 New Street |
|----------------------------|--|
| Status | Grade II |
| List Entry Link | https://historicengland. org.uk/listing/the-list/list- entry/1169585 |
| Brief History | Mid C19 |
| Brief Description | House. Two storey. Red brick, red clay pantile roof, brick chimney. Timber sash window, one blind window on first floor, timber panelled door with arched fanlight. One bay extension in brick to south, with timber sash window on first floor and garage door (unsympathetic) on ground floor. |

| Address / Building Name | 4 Cross Street |
|----------------------------|--|
| Status | Grade II |
| List Entry Link | <u>https://historicengland.</u> org.uk/listing/the-list/list- entry/1373713 |
| Brief History | Early C19 |
| Brief Description | House. Two storeys. Red brick to west and rendered south end, black glazed pantile roof, brick chimneys, bracketed eaves, timber sash windows, one blind window on first floor, timber panelled door on south end. |



| Gallery House, Nos. 13-15 New Street |
|---|
| Locally Listed |
| N/A |
| Early C19 |
| Two houses. Three storey. Red brick with ground floor rendered. Some flint to side walls. Four brick pilasters. Timber sash windows, three in centre bay on first floor arched, pair of sash windows in centre bay on second floor. Two timber panelled doors in architraves, that to centre has fanlight. Pantile roof, brick chimneys. |
| |

'Built 1838 Restored 1893'.







194

THE FAIRSTEAD

| Address / Building Name | The Fairstead: Nos. 1-12 The Fairstead and Nos 1-7 (odd) Cley Road |
|----------------------------|--|
| Status | Locally Listed |
| List Entry Link | N/A |
| Brief History | Inter-War |
| Brief Description | Twelve houses. Semi-detached arrangement around a cul-de- sac. Two storeys, with upper floor in roof level. Flint with red brick dressings, including diamond patterns. Brick chimneys, red clay pantile roofs. Mix of windows, some timber casements some uPVC. Mix of doors, some timber and glazed, some uPVC. Each set in garden to front, side and rear. |
| | |



ALBERT STREET

| Address / Building Name | 14 Albert Street |
|----------------------------|--|
| Status | Grade II |
| List Entry Link | <u>https://historicengland.</u> org.uk/listing/the-list/list- entry/1373747 |
| Brief History | Mid C19 |
| Brief Description | House, formerly two houses. Two storey. Brick, red clay pantile roof, brick chimneys. Timber sash windows, timber and glazed door. Central window on first floor is blind with diamond pattern detail. To the left of the door is a scar in |

| Address / Building Name | 16 Albert Street |
|----------------------------|---|
| Status | Grade II |
| List Entry Link | https://historicengland. org.uk/listing/the-list/list- entry/1049331 |
| Brief History | Early C19 |
| Brief Description | Small cottage. Two storeys but on a very small scale. Painted flint and brick dressings, red clay pantile roof. Timber sash windows, timber and glazed door. |

| Address / Building Name | 18 and 20 Albert Street |
|----------------------------|--|
| Status | Grade II |
| List Entry Link | <u>https://historicengland.</u> org.uk/listing/the-list/list- entry/1049332 |
| Brief History | Early C19 |
| Brief Description | Two houses. Two storey. Rendered, hipped red clay pantile roof, brick chimneys. Timber sash windows, timber panelled doors with fanlights. |

Contents Appendices Back

the left of the door is a scar in brickwork showing where there was formerly a door to the second cottage which has since been bricked in.







ALBERT STREET (CONT.)

| Address / Building Name | The Nook |
|----------------------------|---|
| Status | Grade II |
| List Entry Link | <u>https://historicengland.</u> org.uk/listing/the-list/list- entry/1373748 |
| Brief History | Mid C19 |
| Brief Description | House. Two storeys. Flint with brick dressings, red clay pantile roof, timber casement windows, timber and glazed front door. |

| Å | 1 |
|-------|---|
| A. 1 | |
| | |
| | |
| Ser - | |

| Address / Building Name | Oddfellows Hall |
|----------------------------|--|
| Status | Grade II |
| List Entry Link | https://historicengland. org.uk/listing/the-list/list- entry/1049336 |
| Brief History | Mid C19 |
| Brief Description | Former chapel, now house. Tall single storey, though now divided internally with a floor level. Flint with gault brick dressings, black glazed pantile roof, modern timber sash windows, modern timber and glazed door with porch over. |

| Address / Building Name | 26 Albert Street, 1 Mill Street |
|----------------------------|--|
| Status | Grade II |
| List Entry Link | <u>https://historicengland.</u> org.uk/listing/the-list/list- entry/1049333 |
| Brief History | Early C19 |
| Brief Description | Two houses. Semi detached pair. Two storeys. Flint with brick dressings, hipped black glazed pantile roof, brick chimney, timber sash windows with one blind window(painted) on first floor, timber and glazed doors. |



| Address / Building Name | 33 Albert Street |
|----------------------------|---|
| Status | Grade II |
| List Entry Link | <u>https://historicengland.</u> org.uk/listing/the-list/list- entry/1306786 |
| Brief History | Mid C19 |
| Brief Description | Former chapel, now house. Two storeys. Red with gault brick patterns to main façade, flint with brick dressings to sides. Pantile(?) roof, brick chimney, timber sash windows set in slightly recessed arches, timber and glazed door. |

| Address / Building Name | 28 and 30 Albert Street |
|----------------------------|--|
| Status | Grade II |
| List Entry Link | <u>https://historicengland.</u> org.uk/listing/the-list/list- entry/1373749 |
| Brief History | Mid C19 |
| Brief Description | Two houses. Two storey. Flint with red brick dressings, red clay pantile roof, brick chimneys, timber sash windows, timber and glazed doors. No. 30 has flint and brick boundary wall. No. 28's front garden has been replaced with parking bay. |



| Address / Building Name | 29 Albert Street |
|----------------------------|--|
| Status | Grade II |
| List Entry Link | https://historicengland. org.uk/listing/the-list/list- entry/1049335 |
| Brief History | Early C19 |
| Brief Description | House, part of a terrace of four. Two storey. Flint with gault brick dressings, black glazed pantile roof, gault brick chimney, timber sash windows, timber and glazed door, flint and brick boundary wall to front garden. |











ALBERT STREET (CONT.)

| 2 Study | Allesa | |
|---------|--------|-----|
| R.W. | | 0.1 |
| | Jac. | |
| | | |



| Address / Building Name | 23 Albert Street | |
|----------------------------|---|--|
| Status | Grade II | |
| List Entry Link | <u>https://historicengland.</u> org.uk/listing/the-list/list- entry/1373750 | |
| Brief History | Early C19 | |
| Brief Description | House, part of a terrace of four Two storey. Flint with red brick dressings, black glazed pantile roof, gault brick chimney, timber sash windows, timber and glazed door, flint and brick boundary wall to front garden | |
| | | |



| Address / Building Name | 5-19 Albert Street |
|----------------------------|--|
| Status | Grade II |
| List Entry Link | https://historicengland. org.uk/listing/the-list/list- entry/1168881 |
| Brief History | Early to mid C19 |
| Brief Description | Terrace of eight houses. Two storey. Flint with white painted brick dressings, hipped black glazed pantile roof and gault brick chimneys. Timber sash windows with blind windows above front doors on first floor. Most front doors are timber with glazed upper section, though the southernmost door is mainly glazed. |

| Address / Building Name | 1 and 3 Cross Street | |
|----------------------------|---|--|
| Status | Grade II | |
| List Entry Link | https://historicengland. org.uk/listing/the-list/list- entry/1169430 | |
| Brief History | Early to mid C19 | |
| Brief Description | Two houses, originally four. Two storeys. Flint with red brick dressings, red clay pantile roof, brick chimneys, timber casement windows, timber and glazed doors, with tow central doors blocking in with flint walls. East gable is rendered and is the entrance for an office, with timber casement window and timber and glazed door. Ceramic plaque made by local | |



school children on this wall.



197

CHAPEL YARD

| Address / Building Name | 12 Albert Street |
|----------------------------|--|
| Status | Grade II |
| List Entry Link | <u>https://historicengland.</u> org.uk/listing/the-list/list- entry/1049330 |
| Brief History | C18 |
| Brief Description | Former barn, now shop. Single storey. Brick but much of the main (south) façade has had large moder glazing added for shop fronts. Timber posts added to the main facade are probably modern and large printed facia is not in-keeping. Red clay pantile roof. |

| Address / Building Name | 8 Albert Street |
|----------------------------|--|
| Status | Grade II |
| List Entry Link | <u>https://historicengland.</u> org.uk/listing/the-list/list- entry/1373746 |
| Brief History | Mid C19 |
| Brief Description | Former barn, now shop. Single storey. Brick but much of the main (south) façade has had large moder glazing added for shop fronts. Timber posts added to the main facade are probably modern. Red clay pantile roof with a modern rooflight. |

| Address / Building Name | 3,4, 5 and 6 Chapel Yard |
|----------------------------|--|
| Status | Grade II |
| List Entry Link | <u>https://historicengland.</u> org.uk/listing/the-list/list- entry/1168908 |
| Brief History | C16 and later |
| Brief Description | Four shops, formerly houses. C16 structural timberwork inside, exterior is likely C19. Two storey, flint with red brick dressings, red clay pantile roofs, timber casement windows, timber and glazed doors. Printed signage boards are of reasonable quality. Ventilation pipes on roof are unsympathetic. Rear elevation to car park has less features, only a few small casement windows and some sign boards. |
| | |







HUNWORTH

| Address / Building Name | Beck Farm, Hunworth | Address / Building Name | Beck Farm Cottage and barn |
|----------------------------|--|----------------------------|--|
| Parish | Hunworth | Parish | Hunworth |
| Status | Proposed Local Listing | Status | Proposed Local Listing |
| List Entry Link | N/A | List Entry Link | N/A |
| Brief History | Pre-1886 | Brief History | Pre-1886 |
| Brief Description | Large Farmhouse of flint with red brick dressings, gabled roof of red clay pantiles. Very prominent | Brief Description | Two storey flint and red brick house with steeply pitched red clay pantile roof. Large barn to the west of red brick with red clay pantile roof. c17/c18. Visible |







Contents Appendices Back

HUNWORTH: ALSO INCLUDED IN THE HUNWORTH CONSERVATION AREA

STODY ROAD/KING STREET JUNCTION

| Address / Building Name | Church of St. Lawrence |
|----------------------------|--|
| Street-by-Street Area | Stody Road/King Street Junction |
| Status | Grade II* |
| List Entry Link | <u>https://historicengland.</u> org.uk/listing/the-list/list- entry/1049189 |
| Brief History | C11-C15 |
| Brief Description | Parish church. Flint with stone dressings. Lead roof. Square tower with crenellations. Traceried windows. |

| Address / Building Name | Hunworth Hall |
|----------------------------|---|
| Street-by-Street Area | Stody Road/King Street Junction |
| Status | Grade II |
| List Entry Link | https://historicengland. org.uk/listing/the-list/list- entry/1152900 |
| Brief History | c.1700. Centre and left to rear infilled c1930. |
| Brief Description | House. Two storeys with attic and cellar. Brick, front rendered, black unglazed pantiles. Dutch gables to ends of main range. Timber sash windows and casements. |
| 1.34 | |

| Address / Building Name | Pig Sties c50m north of Hunworth Hall |
|----------------------------|---|
| Street-by-Street Area | Stody Road/King Street Junction |
| Status | Grade II |
| List Entry Link | <u>https://historicengland.</u> org.uk/listing/the-list/list- entry/1152911 |
| Brief History | Early C19. |
| Brief Description | Pair of pigsties. Flint with brick dressings. Hipped pantile roof. Enclosed yards to front. |







| Stock shed c70m north of Hunworth Hall | Address / Building Name | Barn c70 north of Hunworth Hall |
|--|----------------------------|---|
| Stody Road/King Street Junction | Street-by-Street Area | Stody Road/King Street Junction |
| Grade II | Status | Grade II |
| <u>https://historicengland.</u> org.uk/listing/the-list/list- entry/1373795 | List Entry Link | <u>https://historicengland.</u> org.uk/listing/the-list/list- entry/1049190 |
| Late C19. | Brief History | C1700. |
| Stock shed. Flint and brick mosaic walls, pantile roof. Open sided to south, supported on wooden posts. Two enclosed yards to front. | Brief Description | Barn. Flint with brick dressings, pantile roof. Ventilation slits. North-eat gable with initials EB for Edmund Britiffe. |
| image | | |

Address / cow shed c20m north of Building Name Hunworth Hall Stody Road/King Street Street-by-Street Junction Area Grade II Status https://historicengland. List Entry Link org.uk/listing/the-list/list-<u>entry/1304541</u> Dated 1700. **Brief History** Agricultural building converted **Brief Description** to house. Two storeys. Flint and brick with pantile roof. South-east gable of flint with decorative brickwork of hearts and lozenges. Date 1700 and

| Building Name | Hunworth Hall |
|--------------------------|--|
| Street-by-Street Area | Stody Road/King Street Junction |
| Status | Grade II |
| List Entry Link | <u>https://historicengland.</u> org.uk/listing/the-list/list- entry/1373795 |
| Brief History | Late C19. |
| Brief Description | Stock shed. Flint and brick mosaic walls, pantile roof. Open sided to south, supported on wooden posts. Two enclosed yards to front. |

See list entry for an image.

Address /

initials BER for Edmund and Rebecca Britiffe.

The Plant House and attached









HUNWORTH: ALSO INCLUDED IN THE HUNWORTH CONSERVATION AREA

STODY ROAD/KING STREET JUNCTION (CONT.) NORTH END OF THE GREEN

| Address / Building Name | Hunworth Mill |
|----------------------------|--|
| Street-by-Street Area | Stody Road/King Street Junction |
| Status | Grade II* |
| List Entry Link | <u>https://historicengland.</u> org.uk/listing/the-list/list- entry/1049191 |
| Brief History | Watermill, mid C18. Millhouse, late C18/early C19. |
| Brief Description | Two storey mill to the north- east, set over River Glaven, with two sluice arches and a large weatherboarded gabled loft projecting forward to north. A rare type of installation for the mill equipment which has the drive to the stones from above. The mill house is five bays and two storeys with attic. Brick with pantiles. All windows renewed late-C20. |



KING STREET

| Address / Building Name | The Firs |
|----------------------------|--|
| Street-by-Street Area | North end of the Green |
| Status | Grade II |
| List Entry Link | https://historicengland. org.uk/listing/the-list/list- entry/1049192 |
| Brief History | C17/C18. C19 porch. |
| Priof Description | House Two storous Flipt with |

| Address / Building Name | Green House Farm |
|----------------------------|--|
| Street-by-Street Area | North end of the Green |
| Status | Grade II |
| List Entry Link | <u>https://historicengland.</u> org.uk/listing/the-list/list- entry/1152936 |
| Brief History | Early C17 with later additions and alterations. Late C18 rear wing. C19 and C20 additions to the rear. |
| Brief Description | House. Two storeys. Flint with brick dressings. Pantile roof. L-plan. Timber sash and casement windows. |
| | |
| | |

| Address / Building Name | Dickers |
|----------------------------|---|
| Street-by-Street Area | North end of the Green |
| Status | Grade II |
| List Entry Link | <u>https://historicengland.</u> org.uk/listing/the-list/list- entry/1373796 |
| Brief History | Date 1682. C19 and C20 additions. |
| Brief Description | House. Two storeys. Flint and red brick with pantile roof. |
| | |

SOUTH END OF THE GREEN

| Address / Building Name | Castle Hill medieval ringwork, Hunworth |
|----------------------------|--|
| Street-by-Street Area | South end of the Green |
| Status | Scheduled Monument |
| List Entry Link | <u>https://historicengland.</u> org.uk/listing/the-list/list- entry/1017672 |
| Brief History | Late-Anglo-Saxon to later twelfth century. One of only five recognised examples in Norfolk. |
| Brief Description | Site commands village and two crossings of the River Glaven. Defended area surrounded by a ditch and bank, previously surmounted by a timber palisade. Ringwork is 95m in diameter. Earthworks survive with possible remains of features such as buildings preserved below ground in the interior of the enclosure. |
| | and the second s |



Brief Description

House. Two storeys. Flint with brick dressings and pantile roof. C19 gabled porch to north elevation.







HUNWORTH: ALSO INCLUDED IN THE HUNWORTH CONSERVATION AREA

HUNWORTH COMMON

| Address / Building Name | The Old Rectory and attached walls and stable block |
|----------------------------|--|
| Street-by-Street Area | Hunworth Common |
| Status | Grade II |
| List Entry Link | <u>https://historicengland.</u> org.uk/listing/the-list/list- entry/1253197 |
| Brief History | Dated 1849 on the entrance porch. |
| Brief Description | Two and three storeys. Brick in Flemish bond with tile roofs. Leaded casements. Tudor Revival Style. Adjacent service wing in more modest style to the north. Stable block to north. |



| Walled gardens and attached structures north of Old Rectory |
|---|
| Hunworth Common |
| Grade II |
| <u>https://historicengland.</u> org.uk/listing/the-list/list- entry/1153086 |
| 1850 |
| Walled garden with Tudor- arched gateway dated 1850. Two storey structure in a style to match the Old Rectory to the south. |
| |



Contents Appendices Back

LETHERINGSETT WITH GLANDFORD

| Address / Building Name | Bayfield Hall |
|----------------------------|--|
| Parish | Letheringsett with Glandford |
| Status | Grade II |
| List Entry Link | https://historicengland. org.uk/listing/the-list/ listentry/1152147 |
| Brief History | Mid-c18 enlargement of sixteenth century house. |
| Brief Description | Brick with stone rusticated quoins and stone architraves surrounding windows. 3 storeys with 5 wide symmetrical bays. |

| Address / Building Name | Ruins of St Margaret's |
|----------------------------|---|
| Parish | Letheringsett with Glandford |
| Status | Grade II |
| List Entry Link | https://historicengland. org.uk/listing/the-list/ listentry/1049829 |
| Brief History | Medieval |
| Brief Description | Ruined medieval parish church. Flint with stone dressings with some glacial erratic stones. Double bell cote with two stone dressed openings. |

| Address / Building Name | Dovecot AT TG 0570 3967 |
|----------------------------|---|
| Parish | Letheringsett with Glandford |
| Status | Grade II |
| List Entry Link | <u>https://historicengland.</u> org.uk/listing/the-list/ listentry/1373480 |
| Brief History | Late c18 |
| Brief Description | Ruinous dovecote, uncoursed flints with brick dressings, hipped roof of black glazed pantiles. |







| Address / Building Name | Bayfield Brecks |
|----------------------------|--|
| Parish | Letheringsett with Glandford |
| Status | Grade II |
| List Entry Link | <u>https://historicengland.</u> org.uk/listing/the-list/list- entry/1152157 |
| Brief History | 1799 |
| Brief Description | Two storey red brick house with shaped gables Central 4 panelled door with semi- circular fanlight. |

| Address / Building Name | Barns and attached stables and stocksheds at Bayfield Brecks |
|----------------------------|---|
| Parish | Letheringsett with Glandford |
| Status | Grade II |
| List Entry Link | <u>https://historicengland.</u> org.uk/listing/the-list/list- entry/1049830 |
| Brief History | 1799 and c19 |
| Brief Description | Two attached barns, 3 attached ranges of stables and stock sheds, 1799 and laid C19 |





CHURCH LANE

| Address / Building Name | Church of St. Andrew |
|----------------------------|---|
| Street-by-Street Area | Church Lane |
| Status | Grade II* |
| List Entry Link | <u>https://historicengland.</u> org.uk/listing/the-list/list- entry/1047927 |
| Brief History | Church with 12th century nave and 13th century chancel. North aisle and chapel built 14th century, with 15th century tower. Knapped and cobble flint with stone dressings, lead sheet roof. |
| Brief Description | Flint church with round tower, dating to the 12th century with later additions. The round tower is Romanesque and features remains of the original double bell openings. |
| AND PARA | / |



| Address / Building Name | Stables at Letheringsett Hall to North of House |
|----------------------------|--|
| Street-by-Street Area | Church Lane |
| Status | Grade II |
| List Entry Link | <u>https://historicengland.</u> org.uk/listing/the-list/list- entry/1152235 |
| Brief History | Stables and Coach House built 1843 for William Cozens-Hardy. |
| Brief Description | Gault brick and dark knapped flint, slate roof to front, pantiles to rear. Two single storeyed 5 bay ranges to west and north forming an L, attached at south to Hall. Central brick arch to stables doors, with Cozens-Hardy arms above, central wooden lantern with doveholes. Stables with original fittings. |

| Address / Building Name | The Old Rectory |
|----------------------------|--|
| Street-by-Street Area | Church Lane |
| Status | Proposed Locally Listed |
| List Entry Link | N/A |
| Brief History | c1835 |
| Brief Description | Impressive grey flint house with ashlar dressings and central porch. South elevation features double height canted bay window. Surrounded by high fence and mature gardens Proposed for the Local List for its early 19h century date, impressive Georgian design, historic relationship with the church and prominence of position in the streetscape. |
| | |

BLAKENEY ROAD

THORNAGE ROAD

Address /

| Address / Building Name | Meadow Farmhouse |
|----------------------------|---|
| Street-by-Street Area | Blakeney Road |
| Status | Grade II |
| List Entry Link | <u>https://historicengland.</u> org.uk/listing/the-list/list- entry/1304844 |
| Brief History | Farmhouse dating to the 17th and 18th centuries, formerly dated 1664 on gables with initials W/EM for Edward Worsley, Rector. |
| Brief Description | Flint and brick, black glazed pantiles gable parapets. Irregular plan. Main range of 6 bays plus chimney bays to left and right. Two storeys and attic, forward wing to front (south) bays 4 and 5, 19th century wing to rear. |





| Building Name | |
|--------------------------|--|
| Street-by-Street Area | Thornage Road |
| Status | Grade II |
| List Entry Link | <u>https://historicengland.</u> org.uk/listing/the-list/list- entry/1049835 |
| Brief History | House dating to 16th and 18th centuries. Iron letters JB on each gable for John Burrell (1734 – 86). |
| Brief Description | Flint with brick dressings, black glazed pantiles, T-plan. Front range facing north of 7 irregular bays, 2 storeys and attic having 2 ridgelines, bays mainly 3 – 5 mainly in brick forming a polygonal projection with polygonal roof. |

Letheringsett Lodge



HOLT ROAD

| Address / Building Name | Letheringsett Hall |
|----------------------------|--|
| Street-by-Street Area | Holt Road |
| Status | Grade II* |
| List Entry Link | <u>https://historicengland.</u> org.uk/listing/the-list/list- entry/1049832 |
| Brief History | Country house built 1809 (south front) and 1832 (north range). |
| Brief Description | Gault brick with green slate roof, wide eaves and irregular plan. South range of 4 bays and 2 storeys with additions to either side and rear. Principal façade to south: full height colonnade of 5 fluted and rendered Greek Doric columns, supporting wide Doric entablature with part returns to left and right. |
| | |

| 1 and 1 a |
|---|
| |
| |
| |
| |

| Address / Building Name | Tunnel at Letheringsett Hall (under A148 Road c50m s/s/w of Church of St Andrew) |
|----------------------------|---|
| Street-by-Street Area | Holt Road |
| Status | Grade II |
| List Entry Link | <u>https://historicengland.</u> org.uk/listing/the-list/list- entry/1373482 |
| Brief History | Tunnel under road linking Letheringsett Hall with water supply at reservoir to south of road. Built 1805. |
| Brief Description | Tunnel giving direct access to south reservoir for water supply to Letheringsett Hall. North entrance of dark broken flints with embattled brick parapet; rendered arch with wave moulded jambs and round shafts, moulded arch with outer order of brick, stone hood mould. Keystone of both orders of classical bearded mask, triangular niche above. |
| | |
| | |
| | |
| | |

| Address / Building Name | The Tun House c. 25m west of the Malt Kilns and Brewery |
|----------------------------|---|
| Street-by-Street Area | Holt Road |
| Status | Grade II |
| List Entry Link | <u>https://historicengland. org.uk/listing/the-list/list- entry/1152290</u> |
| Brief History | Dated 1814. Converted to residential use in recent years. |
| Brief Description | Storage building of former brewery. Brick and flint, hipped pantile roof with central lantern. Square, gault brick to west and south, rusticated bands to base, battered walls oversailing cornice. West façade with two semi-circular headed panels of pebble flint, string course at impost level to brick central and clasping pilasters. Cast iron plaque in central spandrel inscribed WH/1814 (William Hardy 1770 – 1842). |



HOLT ROAD (CONT.)

| Address / Building Name | Malt Kilns attached Brewery and Glaven Cottage |
|----------------------------|---|
| Street-by-Street Area | Holt Road |
| Status | Grade II |
| List Entry Link | <u>https://historicengland.</u> org.uk/listing/the-list/list- entry/1049837 |
| Brief History | Malt Kilns c. 1800 for William Hardy, brewery c. 1783 for William Hardy. Glaven Cottage originally 1792 for brewery clerk, renewed 1870 as brewer's cottage. Now converted for residential use. |
| Brief Description | Malt Kilns to north adjacent to road; gault brick with corrugated tiles, hipped roof with wide eaves; battered walls with clasping pilasters of gault brick, 2 panels of knapped flint to each of west and east facades. Clock of 1937 with a face on both east and west returns, chiming bells to centre north. |
| | |



| Address / Building Name | Bridge across River Glaven on A148 Road |
|----------------------------|--|
| Street-by-Street Area | Holt Road |
| Status | Grade II |
| List Entry Link | <u>https://historicengland.</u> org.uk/listing/the-list/list- entry/1049836 |
| Brief History | Bridge dated 1818. |
| Brief Description | Bridge designed by William Hardy of Letheringsett Hall. Cast iron and gault brick. Upstream and downstream facades: segmental brick arch of gault brick with stepped string above of dark glazed chamfered brick, parapet of fat cast iron balusters with cast iron coping between 2 oblong brick piers with double iron caps. |

| | oblong brick piers with double iron caps. |
|----------------------------|---|
| | |
| Address / Building Name | The King's Head public house |
| Street-by-Street Area | Holt Road |
| Status | Proposed Locally Listed |
| List Entry Link | N/A |
| Brief History | 1805, rebuilt by William Hardy Junior when he diverted the Holt Road around new pleasure grounds for Letheringsett Hall |
| Brief Description | Two storeys, three bays wide. Georgian style. Stock brick with slate roof. Timber sash windows and timber door with glazed upper panels. Recessed central bay. Proposed for inclusion on the Local List as a key social building within the village, for its elegant Georgian style and its link with William Hardy Junior. |
| | |

| Address / Building Name | Glavenside |
|----------------------------|--|
| Street-by-Street Area | Holt Road |
| Status | Grade II |
| List Entry Link | <u>https://historicengland.</u> org.uk/listing/the-list/list- entry/1304859 |
| Brief History | Built c. 1800 with 1902 additions by E. Boardman. |
| Brief Description | House, former miller's house rendered and colourwashed, low pitched hipped slate roof with wide eaves. Principle façade to south: 3 wide bays with additions and wings to rear. 2 storeys. Sashes with glazing bars, wide canted bay window with flat lead roof of 1902 to ground floor left. |

| | | | 0 | |
|--|--|--|---|--|
| | | | | |
| | | | | |
| | | | | |
| | | | | |
| | | | | |
| | | | | |
| | | | | |
| | | | | |
| | | | | |
| | | | | |
| | | | | |
| | | | | |
| | | | | |
| | | | | |
| | | | | |
| | | | | |
| | | | | |



207

RIVERSIDE ROAD

| Address / Building Name | 1, 2 and 3 Riverside Road |
|----------------------------|--|
| Street-by-Street Area | Riverside Road |
| Status | Grade II |
| List Entry Link | <u>https://historicengland.</u> org.uk/listing/the-list/list- entry/1304825 |
| Brief History | Estate cottages dated 1870. |
| Brief Description | Flint with brick dressings, black glazed pantiles. Four bays plus set back bay either end with door. Gable parapets, axial stacks between bays 2 and 3, 3 and 4 in brick with oversailing cap and a think cross in flint flushwork to each face. Casement windows with cast iron glazing bars having gothic heads. |

| Address / Building Name | 4, 5 and 6 Riverside Road |
|----------------------------|--|
| Street-by-Street Area | Riverside Road |
| Status | Grade II |
| List Entry Link | <u>https://historicengland.</u> org.uk/listing/the-list/list- entry/1049839 |
| Brief History | Estate cottages dated 1870. |
| Brief Description | Flint with brick dressings, black glazed pantiles. Four bays plus set back bay either end with door. Gable parapets, axial stacks between bays 2 and 3, 3 and 4 in brick with oversailing cap and a think cross in flint flushwork to each face. Casement windows with cast iron glazing bars having gothic heads. |



| Address / Building Name | Hobbs Cottage, Middle Cottage and Honeysuckle Cottage |
|----------------------------|---|
| Street-by-Street Area | Riverside Road |
| Status | Grade II |
| List Entry Link | <u>https://historicengland.</u> org.uk/listing/the-list/list- entry/1068824 |
| Brief History | Terraced estate houses c. 1870 – 75. |
| Brief Description | Knapped flint with red brick dressings. Pantile roof with |



| Address / Building Name | Letheringsett Mill |
|----------------------------|--|
| Street-by-Street Area | Riverside Road |
| Status | Grade II* |
| List Entry Link | <u>https://historicengland.</u> org.uk/listing/the-list/list- entry/1049838 |
| Brief History | Built 1802. |
| Brief Description | Working watermill. Four storeys in brick with black glazed pantile roof. Metal framed windows. |

dressings. Pantile roof with tiled coping to gable ends. Two symmetrical red brick axial stacks to right and left of centre.



Water wheel and driving mechanism survives internally.



LITTLE THORNAGE

| Address / Building Name | Glaven Farmhouse |
|----------------------------|--|
| Street-by-Street Area | Little Thornage |
| Status | Grade II |
| List Entry Link | <u>https://historicengland.</u> org.uk/listing/the-list/list- entry/1152266 |
| Brief History | Farmhouse built late 17th century. |
| Brief Description | Flint with brick dressings, pantiles, 2 cell plan with end internal stacks, 2 storeys and attic plus one bay to right of rear wing. Rendered plinth. Central porch rebuilt c. 20th century, rendered, pantiles, boarded gable with bargeboards, small 20th century light with glazing bars to right return. |



| Address / Building Name | Honeysuckle Cottage |
|----------------------------|--|
| Street-by-Street Area | Little Thornage |
| Status | Proposed Locally Listed |
| List Entry Link | N/A |
| Brief History | Early 19th century |
| Brief Description | Small cottage, formed from two cottages, built on a former green so the layout has an unusual wedge shape to fit the triangular plot. Red brick with a small amount of flint cobbles. Red pantile roof. Timber casement windows and plank doors. Proposed for inclusion on the Local List for its unusual plan form and prominent position at the centre of Little Thornage. |



Contents Appendices Back

GARDEN LANE AND HALL FARM

| Address / Building Name | Summerhouse in grounds of Letheringsett Hall |
|----------------------------|--|
| Street-by-Street Area | Garden Lane and Hall Farm |
| Status | Grade II |
| List Entry Link | <u>https://historicengland.</u> org.uk/listing/the-list/list- entry/1152241 |
| Brief History | Mid 19th century |
| Brief Description | Rustic summerhouse in oak with a reed thatched roof. Y-tracery window of curved oak branches, 15th-century glass removed c1958 to Church of St. Andrew. |

| Address / Building Name | Fountain in the grounds of Letheringsett Hall |
|----------------------------|---|
| Street-by-Street Area | Garden Lane and Hall Farm |
| Status | Grade II |
| List Entry Link | https://historicengland. org.uk/listing/the-list/list- entry/1049833 |
| Brief History | c1790 |
| Brief Description | Stone, three dolphins supporting large fluted shell in circular pond. |

| Address / Building Name | Hall Farmhouse |
|----------------------------|---|
| Street-by-Street Area | Garden Lane and Hall Farm |
| Status | Grade II |
| List Entry Link | <u>https://historicengland.</u> org.uk/listing/the-list/list- entry/1049831 |
| Brief History | Early 17th century with additional range of 1874 |
| Brief Description | Two storey with attic, flint rendered with pebbledash, red pantile roof. |

| Address / Building Name | Stables at Hall Farm c10 m south-east of Hall Farmhouse |
|----------------------------|--|
| Street-by-Street Area | Garden Lane and Hall Farm |
| Status | Grade II |
| List Entry Link | <u>https://historicengland.</u> org.uk/listing/the-list/list- entry/1152233 |
| Brief History | Mid 19th century |
| Brief Description | Stables, single storey, 4 bays, uncoursed flint with brick cornice and dentil dressings, tarred slate roof, 4 windows |
| | with semi-circular heads and cast iron glazing bars. |



| Address / Building Name | Range of farm buildings east of Hall Farmhouse comprising barn, machinery shed with turbine house, goathouse with granary |
|----------------------------|--|
| Street-by-Street Area | Garden Lane and Hall Farm |
| Status | Grade II |
| List Entry Link | <u>https://historicengland.</u> org.uk/listing/the-list/list- entry/1373481 |
| Brief History | c1842 – c1852 |
| Brief Description | Uncoursed flint with brick dressings, tarred slate roofs or animal sheds with pantiles. Windows of cast iron glazing bars and ventilation slits. |



| Address / Building Name | Stables at Hall Farm c60m north of Hall Farmhouse |
|----------------------------|---|
| Street-by-Street Area | Garden Lane and Hall Farm |
| Status | Grade II |
| List Entry Link | https://historicengland. org.uk/listing/the-list/list- entry/1304889 |
| Brief History | Early 19th century |
| Brief Description | Stables. Gault brick with corrugated tiles. Single storey with loft. 8 bays with two bays either end projecting forward. |

210

Contents Appendices Back

SHARRINGTON

| Address / Building Name | Valley Farmhouse | Address / Building Name | Barn to South-west of Valley Farmhouse |
|------------------------------------|---|----------------------------|---|
| Parish | Sharrington | Parish | Sharrington |
| Status | Grade II | Status | Grade II |
| List Entry Link | https://historicengland. org.uk/listing/the-list/list- entry/1049432?section=official- | List Entry Link | <u>https://historicengland.</u> org.uk/listing/the-list/list- entry/1170728 |
| | <u>list-entry</u> | Brief History | Late C18 or C19 |
| Brief History Brief Description | C17 with later alterations Flint with brick dressings and a plastered garden front, the high pitched roof has black glazed pantiles to the front and red pantiles to the rear. Clustered four chimney stack | Brief Description | Red brick barn with red pantile roof and off centre cart entrance. |
| | to the east gable. The north wing is gabled and also C17. | | |





211

Contents Appendices Back

SHARRINGTON: ALSO INCLUDED IN THE SHARRINGTON CONSERVATION AREA

BALE ROAD

| Address / Building Name | Church of All Saints |
|----------------------------|---|
| Street-by-Street Area | Bale Road |
| Status | Grade I |
| List Entry Link | <u>https://historicengland. org.uk/listing/the-list/list- entry/1305969</u> |
| Brief History | Nave and chancel of c1300 with later details, C14 Decorated west tower |
| Brief Description | Church. Flint with stone dressings, lead roof. Four stage tower. |

| Address / Building Name | Village Cross |
|----------------------------|---|
| Street-by-Street Area | Bale Road |
| Status | Grade II, Scheduled Monument |
| List Entry Link | https://historicengland. org.uk/listing/the-list/list- entry/1373675_and https://historicengland. org.uk/listing/the-list/list- entry/1015253 |
| Brief History | Probably C15. Crosses of this sort were used as a place of preaching, public proclamation and penance, as well as defining rights of sanctuary or parish/ settlement boundaries. |
| Brief Description | Base and shaft only remaining of Village Cross. Rectangular base with octagonal shaft cut off above moulded capital. Part of the shaft and the capital and modern. |
| | |





| Address / Building Name | The Chequers |
|----------------------------|--|
| Street-by-Street Area | Bale Road |
| Status | Locally Listed |
| List Entry Link | N/A |
| Brief History | C18 with C20 conversion to domestic use |
| Brief Description | Former public house from the eighteenth century. Four bays and two storeys of red brick with a dentilled cornice. 16-pane sash windows. Classically styled porch with Doric columns, fan light above the door. |



SHARRINGTON: ALSO INCLUDED IN THE SHARRINGTON CONSERVATION AREA

LOWER HALL LANE

| Address / Building Name | Daubeney Hall Farmhouse and attached stable to south |
|----------------------------|---|
| Street-by-Street Area | Lower Hall Lane |
| Status | Grade II |
| List Entry Link | <u>https://historicengland.</u> org.uk/listing/the-list/list- entry/1305934 |
| Brief History | C17 core with C19 details. |
| Brief Description | House. Two storey. Whitewashed walls with pantile roof. C19 estate plaque over north door. |

| Address / Building Name | Sharrington Hall |
|----------------------------|--|
| Street-by-Street Area | Lower Hall Lane |
| Status | Grade II* |
| List Entry Link | <u>https://historicengland.</u> org.uk/listing/the-list/list- entry/1049430 |
| Brief History | C16 or C17 but evidence of earlier house at west. |
| Brief Description | House. Two storey. Flint and brick, red pantile roof. North façade with central porch and two stair turrets. Mullioned and transomed window with leaded lights. |





| Address / Building Name | Barn, stable and single storey flint addition at west, to north- east of Sharrington Hall |
|----------------------------|---|
| Street-by-Street Area | Lower Hall Lane |
| Status | Grade II |
| List Entry Link | <u>https://historicengland.</u> org.uk/listing/the-list/list- entry/1305932 |
| Brief History | ТВС |
| Brief Description | Barn. Flint with brick dressings, pantile roof. Earlier domestic use suggested by now blocked or partly open windows with chamfered brick dressings. Four C19 cart arches inserted on past side |

| Address / Building Name | Barn to north-west of Sharrington Hall |
|----------------------------|---|
| Street-by-Street Area | Lower Hall Lane |
| Status | Grade II |
| List Entry Link | https://historicengland. org.uk/listing/the-list/list- entry/1049431 |
| Brief History | C17, C20 conversion to domestic use. |
| Brief Description | Barn, now house. Flint with brick dressings and red pantile roof. Some earlier brick dressed blocked openings suggest earlier domestic use. |

Contents Appendices Back

on east side.







SHARRINGTON: ALSO INCLUDED IN THE SHARRINGTON CONSERVATION AREA

ASH YARD

| Address / Building Name | Hunt Hall Farmhouse |
|----------------------------|--|
| Street-by-Street Area | Ash Yard |
| Status | Grade II |
| List Entry Link | https://historicengland. org.uk/listing/the-list/list- entry/1305937 |
| Brief History | C17 with C20 external details. |
| Brief Description | House. Flint with brick dressings and red pantile roof. Brick patterns including lozenges and hearts. Two storey. C20 porch, windows and doors. Earlier brick window frames. |
| | |

THE STREET (EAST-WEST)

| Address / Building Name | 16 and 17, The Street |
|----------------------------|---|
| Street-by-Street Area | The Street (east-west) |
| Status | Locally Listed |
| List Entry Link | N/A |
| Brief History | 1871 |
| Brief Description | Pair of semi-detached estate cottage of red brick and cobble flint. Two storeys. Attractive date stones in ceramic quatrefoils above the doorways. Original cobble flint and red brick wall to the front. |

| Address / Building Name | 18-19, The Street |
|----------------------------|--|
| Street-by-Street Area | The Street (east-west) |
| Status | Locally Listed |
| List Entry Link | N/A |
| Brief History | 1871 |
| Brief Description | Pair of semi-detached estate cottage of red brick and cobble flint. Two storeys. Attractive date stones in ceramic quatrefoils above the doorways. Original cobble flint and red brick wall to the front. Included at the request of the Parish Council. |

THE STREET (NORTH-SOUTH)

| Street-by-Street AreaThe Street (north-south) AreaStatusLocally ListedList Entry LinkN/ABrief History1876 and C21 conversion to domestic useBrief DescriptionResidential conversion of former Weslyan Chapel. Two storeys. Red brick with polychrome strapwork and cobble flint. Tripartite blind lancet window arches and date stone above doorway. Stone plaque inlaid on central arch. | Address / Building Name | Chapel House |
|---|----------------------------|--|
| List Entry LinkN/ABrief History1876 and C21 conversion to domestic useBrief DescriptionResidential conversion of former Weslyan Chapel. Two storeys. Red brick with | - | The Street (north-south) |
| Brief History1876 and C21 conversion to domestic useBrief DescriptionResidential conversion of former Weslyan Chapel. Two storeys. Red brick with polychrome strapwork and cobble flint. Tripartite blind lancet window arches and date stone above doorway. Stone | Status | Locally Listed |
| Brief DescriptionResidential conversion of former Weslyan Chapel. Two storeys. Red brick with polychrome strapwork and cobble flint. Tripartite blind lancet window arches and date stone above doorway. Stone | List Entry Link | N/A |
| former Weslyan Chapel. Two storeys. Red brick with polychrome strapwork and cobble flint. Tripartite blind lancet window arches and date stone above doorway. Stone | Brief History | |
| | Brief Description | former Weslyan Chapel. Two storeys. Red brick with polychrome strapwork and cobble flint. Tripartite blind lancet window arches and date stone above doorway. Stone |









STODY

| Address / Building Name | Stody Lodge |
|----------------------------|---|
| Parish | Stody |
| Status | Proposed Local Listing |
| List Entry Link | N/A |
| Brief History | Early 20th Century |
| Brief Description | Neo-Georgian house dating from 1933 designed by Walter Sarel. Brick built and rendered with projecting porch and red clay pantile roof. View down drive to house |

| Address / Building Name | South Lodges |
|----------------------------|---|
| Parish | Stody |
| Status | Proposed Local Listing |
| List Entry Link | N/A |
| Brief History | Early 20th Century |
| Brief Description | Pair of thatched cottages. Prominent |

| Address / Building Name | Thatched Cottages |
|----------------------------|--|
| Parish | Stody |
| Status | Proposed Local Listing |
| List Entry Link | N/A |
| Brief History | Early 20th Century |
| Brief Description | Set of five detached cottages with hipped thatched roofs and dormer windows. Very prominent |







STODY: ALSO INCLUDED IN THE STODY CONSERVATION AREA

BRINTON ROAD (EAST-WEST)

| Address / Building Name | Lofted farmyard range at Kendles Farm |
|----------------------------|---|
| Street-by-Street Area | Brinton Road (East-West) |
| Status | Grade II |
| List Entry Link | https://historicengland. org.uk/listing/the-list/list- entry/1373797 |
| Brief History | Late C18. |
| Brief Description | Two storey, long range, one bay outshut to west. Various timber doors on ground floor and timber casements to the loft on the floor above. Flint with brick dressings, pantile roof. |
| Ŷ | |

| States and a second |
|---------------------|
| |
| |
| |
| |
| |
| |

BRINTON ROAD (NORTH-SOUTH)

| Address / Building Name | Church of St. Mary |
|----------------------------|---|
| Street-by-Street Area | Brinton Road (North-South) |
| Status | Grade I |
| List Entry Link | https://historicengland. org.uk/listing/the-list/list- entry/1304544 |
| Brief History | Mainly C15 though round west tower C11. |
| Brief Description | Coursed flint with flushwork to parapet. Stone dressings. Lead roof. Round tower to west. Traceried windows. |

| Address / Building Name | Barn at Kendles Farm |
|----------------------------|---|
| Street-by-Street Area | Brinton Road (East-West) |
| Status | Grade II |
| List Entry Link | <u>https://historicengland.</u> org.uk/listing/the-list/list- entry/1304510 |
| Brief History | C18 |
| Brief Description | Eight bay barn. Blocked ventilation slits. Large double doors to north side. Flint with brick dressings, pantile roof. |

Photo taken 2018



| Address / Building Name | Stody Hall |
|----------------------------|---|
| Street-by-Street Area | Brinton Road (North-South) |
| Status | Locally Listed |
| List Entry Link | N/A |
| Brief History | C16 |
| Brief Description | Two storey brick and flint house. South elevation has three central bays flanked by gabled bays either end. Sash windows and glazed double door with Classical porch (possible modern). North elevation has gabled cross ranges but a less regular arrangement of fenestration |

Photo taken 2018



arrangement of fenestration between. Proposed for local listing because of its considerable age and its history as one of the key houses in the village.





STODY: ALSO INCLUDED IN THE STODY CONSERVATION AREA

HUNWORTH ROAD

| Address / Building Name | Vale House |
|----------------------------|---|
| Street-by-Street Area | Hunworth Road |
| Status | Grade II |
| List Entry Link | <u>https://historicengland.</u> org.uk/listing/the-list/list- entry/1152958 |
| Brief History | c.1600 |
| Brief Description | Two storey flint building with red brick dressings and pantile roof. Two storey porch with rubbed brick segmental arch. The two chimneys were added in 2006, replacing a single previous chimney, and uPVC windows replaced with timber. |

| Address / Building Name | 5 and 6 Hunworth Road |
|----------------------------|---|
| Street-by-Street Area | Hunworth Road |
| Status | Grade II |
| List Entry Link | <u>https://historicengland.</u> org.uk/listing/the-list/list- entry/1049193 |
| Brief History | Mid-C19 |
| Brief Description | Flint and brick cottages with brick dressings, dentil cornice and pantile roof. |





217



THORNAGE

| Address / Building Name | Breck Farm House | Addr Build |
|----------------------------|--|---------------|
| Parish | Thornage | Paris |
| Status | Grade II | Statu |
| List Entry Link | <u>https://historicengland. org.uk/listing/the-list/list- entry/1049194</u> | List E |
| Brief History | c.1800 | Brief |
| Brief Description | Two storey gault brick house with a roof of black glazed pantiles. Forms a group with barn and cart shed. | Brief |

| Address / Building Name | Barn At Breck Farm 20m north- east of Breck Farm House |
|----------------------------|---|
| Parish | Thornage |
| Status | Grade II |
| ist Entry Link | https://historicengland. org.uk/listing/the-list/list- entry/1304514 |
| Brief History | Second half of c18 |
| Brief Description | Red brick barn of Flemish bond with flint plinth to the right. |
| | Gables of tumbled brick with letters E A (Edward Astley, s.1760, d.1802) in iron. Forms a |

group with Breck Farm House

| Address / Building Name | Lofted Cartshed at Breck Farm, c.80 metres north-west of Farmhouse |
|----------------------------|---|
| Parish | Thornage |
| Status | Grade II |
| List Entry Link | <u>https://historicengland.</u> org.uk/listing/the-list/list- entry/1373798 |
| Brief History | C18 |
| Brief Description | Flint with brick dressings brick nogged timber framing to first floor front. Forms a group with Breck Farm House and Barn. |





and Barn.



| Address / Building Name | Thornage Water Mill |
|----------------------------|--|
| Parish | Thornage |
| Status | Grade II* |
| List Entry Link | https://historicengland. org.uk/listing/the-list/list- entry/1153034 |
| Brief History | Late C18/early C19 |
| Brief Description | Three-storey red brick building with red clay pantile roof. Intact machinery at the east end includes: an undershot wheel complete with paddles; a pit wheel driving a wallower and spur wheel connected to three sets of stones; a crown wheel driving a lay shaft via a pinion |

wheel; a screening machine on the first floor




THE STREET

| Address / Building Name | The White House |
|----------------------------|---|
| Street-by-Street Area | The Street |
| Status | Grade II |
| List Entry Link | <u>https://historicengland.</u> org.uk/listing/the-list/list- entry/1304483 |
| Brief History | c.1635, of two builds. |
| Brief Description | House. Red brick and flint, though once colourwaashed. Black glazed pantiles. Two storeys and attic. Main south front has sash windows. Asymmetric arrangement of windows to north. |

| Address / Building Name | Barn with Dovecot attached to west side of White House |
|----------------------------|--|
| Street-by-Street Area | The Street |
| Status | Grade II |
| List Entry Link | <u>https://historicengland.</u> org.uk/listing/the-list/list- entry/1049156 |
| Brief History | Seventeenth century, converted to house twentieth century. |
| Brief Description | Barn, now house. Coursed flint with brick dressings, pantile roof. Central large opening on east side, now with modern doors/window. Dove holes under eaves (some now blocked) on west side. |

| Address / Building Name | Brook House |
|----------------------------|--|
| Street-by-Street Area | The Street |
| Status | Grade II |
| List Entry Link | https://historicengland. org.uk/listing/the-list/list- entry/1373821 |
| Brief History | Late eighteenth century |
| Brief Description | House. Red brick with black glazed pantiles. Timber sash windows, timber panelled door window Classical doorcase. One and a half height extension to south in flint brick and red tile; a converted outbuilding. |



| Address / Building Name | House 50m east of Old Rectory |
|----------------------------|--|
| Street-by-Street Area | The Street |
| Status | Grade II |
| List Entry Link | <u>https://historicengland.</u> org.uk/listing/the-list/list- entry/1153061 |
| Brief History | Seventeenth century with nineteenth century additions to right. |
| Brief Description | House. Two storeys. Brick and flint with red pantile roof. Zig-zag pattern in brick to |



| Address / Building Name | The Old Rectory |
|----------------------------|---|
| Street-by-Street Area | The Street |
| Status | Grade II |
| List Entry Link | <u>https://historicengland.</u> org.uk/listing/the-list/list- entry/1153037 |
| Brief History | c.1800. |
| Brief Description | House, former Rectory. Three storeys. Red brick under slate roof. Sash windows. Off-centre doorway enclosed by late- |



| Address / Building Name | Chapel Cottage 50m east of Church House |
|----------------------------|--|
| Street-by-Street Area | The Street |
| Status | Grade II |
| List Entry Link | <u>https://historicengland.</u> org.uk/listing/the-list/list- entry/1049155 |
| Brief History | Seventeenth century |
| Brief Description | House. Two storeys with attic. Flint with red brick dressings, pantiles. Late-nineteenth casements. Late-twentieth century porch |

Zig-zag pattern in brick to west gable. Timber and iron casement windows. One on rear with Gothic head.



twentieth century semi-glazed porch of no architectural significance.



century porch.



THE STREET (CONT'D)

| Address / Building Name | Church of All Saints | Address / Building Na |
|----------------------------|---|--------------------------|
| Street-by-Street Area | The Street | Street-by-S Area |
| Status | Grade II* | Status |
| List Entry Link | https://historicengland. | List Entry L |
| | org.uk/listing/the-list/list- entry/1373820 | Brief Histor |
| Brief History | Eleventh century and later. Restored 1898. | Brief Descr |
| Brief Description | Church. Flint with brick dressings and slate or red tile roofs. Square tower with corner pinnacles. North porch. | |
| | | |

| Address / Building Name | Outbuilding west of The Old Rectory |
|----------------------------|---|
| Street-by-Street Area | The Street |
| Status | Local listing |
| List Entry Link | <u>N/A</u> |
| Brief History | Seventeeth to eighteenth century |
| Brief Description | Long range outbuilding west of the Old Rectory. Red brick with brick dentil cornice, steep red clay pantile roof with dormer window, timber lintels and varied openings including two sets of double timber board doors. Small window under a brick arch. |



| Address / Building Name | Church House |
|----------------------------|--|
| Street-by-Street Area | The Street |
| Status | Grade II |
| List Entry Link | https://historicengland.org.uk/listing/the-list/list- entry/1153048 |
| Brief History | House and former shop. seventeeth century range to west, re-fronted late-eighteenth century. Early nineteenth century wings to east. |
| Brief Description | House to west, with shop front on east gable. West range, two storeys, red brick, pantile roof, sash windows, Classical doorcase. East wall and ranges flint with brick dressings. Shop front with central timber and glazed door and 3x4 |

timber framed windows either side, timber fascia above.





Contents Appendices Back

THORNAGE: ALSO INCLUDED IN THE THORNAGE CONSERVATION AREA

THORNAGE HALL

| Address / Building Name | Thornage Hall |
|----------------------------|--|
| Street-by-Street Area | Thornage Hall |
| Status | Grade II* |
| List Entry Link | https://historicengland. org.uk/listing/the-list/list- entry/1304519 |
| Brief History | c.1482, altered seventeenth and nineteenth centuries. Former grange of the Bishops of Norwich. Built for Bishop Goldwell (1472- 99). |
| Brief Description | Flint with stone dressings, black glazed pantile roof. Stepped buttresses. Two storeys. Large stone traceried windows and pointed arch stone doorway on south front. |



| Address / Building Name | Lofted cartshed at Thornage Hall Farm c20m west of Thornage Hall |
|----------------------------|--|
| Street-by-Street Area | Thornage Hall |
| Status | Grade II |
| List Entry Link | <u>https://historicengland.</u> org.uk/listing/the-list/list- entry/1304503 |
| Brief History | Early eighteenth century. |
| Brief Description | Flint and brick, pantiles. Open front to south with 5 posts. Vertical weatherboarding to loft above. |
| | |

| | Address / Building Name | North Gate to the Churchyard |
|---|----------------------------|---|
| | Street-by-Street Area | Thornage Hall |
| - | Status | Local listing |
| - | List Entry Link | <u>N/A</u> |
| | Brief History | August 1902 |
| | Brief Description | Gate comprising two brick gate piers, decorative iron gates and overthrow. Inscribed stone on north gate pier reads: 'Erected by the Thornage parishioners in honour of the coronation of King Edward VII and Queen Alexandra 9th August 1902. |
| | | |

For image, see List Entry

221

THORNAGE HALL (CONT'D)

| Address / Building Name | Barn at Thornage Hall Farm c60m south-west of Thornage Hall |
|----------------------------|--|
| Street-by-Street Area | Thornage Hall |
| Status | Grade II |
| List Entry Link | https://historicengland.org.uk/listing/the-list/list- entry/1373819 |
| Brief History | Seventeenth century with eighteenth century additions dates 1718 and 1727. |
| Brief Description | Long barn range, c80m. Brick and flint under continuous pantile roof. North gable has stone plaque inscribed JA/1715 for Jacob Astley. Several internal spaces, including cow shed with flint pebble floor, storage, modern grain silos, barns, one with part loose boxes with wooden troughs. Southern barn with stone plaque inscribed JA 1727. |
| | |

| Address / Building Name | Dovecote, c30m south-east of Thornage Hall |
|----------------------------|---|
| Street-by-Street Area | Thornage Hall |
| Status | Grade II |
| List Entry Link | https://historicengland.org.uk/listing/the-list/list- entry/1049195 |
| Brief History | 1728 |
| Brief Description | Dovecote. Red brick. Square hipped roof in red and black glazed pantiles terminating in square wooden glover. Moulded brick platbands and square wooden shuttered openings on each side. Stone plaque south side inscribed TA/1728. Small stone arched door to west. Internally 20 tiers of holes on all four sides. |



222

Gatepier, c5m to right of Old

https://historicengland.

org.uk/listing/the-list/list-

Nineteenth century gatepier.

Foundry House

<u>entry/1049154</u>

Holt Road

Grade II

Address /

Area

Status

Building Name

Street-by-Street

List Entry Link

Brief History

THORNAGE: ALSO INCLUDED IN THE THORNAGE CONSERVATION AREA

HOLT ROAD

| Address / Building Name | Town Farm House |
|----------------------------|--|
| Street-by-Street Area | Holt Road |
| Status | Grade II |
| List Entry Link | <u>https://historicengland.</u> org.uk/listing/the-list/list- entry/1153065 |
| Brief History | Seventeeth century with nineteenth century additions. |
| Brief Description | House. Two storeys with attic. Rendered walls, pantile roof. Sash windows to ground floor and varied windows to first floor. Single storey nineteenth century extensions, including dairy to north-west. |

| Address / Building Name | Flintwall Cottage |
|----------------------------|---|
| Street-by-Street Area | Holt Road |
| Status | Grade II |
| List Entry Link | https://historicengland. org.uk/listing/the-list/list- entry/1049153 |
| Brief History | Seventeeth century, with eighteenth century and twentiet century alterations. Formerly two cottages, converted into one house. |
| Brief Description | House. Two storeys. Flint and red brick, pantile roof. Casement windows, some timber some iron. Roundel window to south elevation to street. |





| bhei history | There was an iron and brass foundry on the site in the nineteenth century, which would explain the unusual gatepiers. |
|-------------------|--|
| Brief Description | Gatepier in rusticated gault brick, cast iron double cap, 3 front panels with cast iron plaques showing decorative figurework and Latin inscriptions, cast iron cap to plinth. |
| | |

| Address / Building Name | Old Foundry House and attached gate pier |
|----------------------------|--|
| Street-by-Street Area | Holt Road |
| Status | Grade II |
| List Entry Link | <u>https://historicengland.org.uk/listing/the-list/list-</u> entry/1153054 |
| Brief History | Eighteenth century, with nineteenth century gatepier. There was an iron and brass foundry on the site in the nineteenth century, which would explain the unusual gatepiers. |
| Brief Description | House. Two storeys. Rendered and colourwashed. Red pantile roof. Sash windows, central panelled door. Gatepier in rusticated gault brick, cast iron double cap, 3 front panels |

with cast iron plaques showing decorative figurework, cast iron cap to plinth.



HOLT ROAD (CONT'D)

| Address / Building Name | Barns at Town Farm with attached stable range |
|----------------------------|--|
| Street-by-Street Area | Holt Road |
| Status | Grade II |
| List Entry Link | <u>https://historicengland.</u> org.uk/listing/the-list/list- entry/1373822 |
| Brief History | Eighteenth century |
| Brief Description | Range of two barns and stables along roadside. Flint and red brick with red pantile roof. North-east gable of diamond and heart patterns in brick. |

| Address / Building Name | Former public house |
|----------------------------|--|
| Street-by-Street Area | Holt Road |
| Status | Local listing |
| List Entry Link | <u>N/A</u> |
| Brief History | Late eighteenth century |
| Brief Description | Former public house facing sideways to the road. Red brick front elevation with cobble flint gables. Casement windows set in cast iron frames serving as a reminder to the iron and brass foundry. |





224

Contents Appendices Back

THORNAGE: ALSO INCLUDED IN THE THORNAGE CONSERVATION AREA

LETHERINGSETT ROAD

| Address / Building Name | Thornage Grange |
|----------------------------|---|
| Street-by-Street Area | Letheringsett Road |
| Status | Grade II |
| List Entry Link | https://historicengland. org.uk/listing/the-list/list- entry/1049152 |
| Brief History | Late seventeenth century. |
| Brief Description | House. Two storeys. Red brick, red pantiles. 6 bays. Shaped gables. Timber sash windows. Off-centre timber panelled door. |
| | |

Series.

225



WIVETON

| Address / Building Name | Wiveton Hall |
|----------------------------|--|
| Parish | Wiveton |
| Status | Grade II* |
| List Entry Link | <u>https://historicengland.</u> org.uk/listing/the-list/list- entry/1373519 |
| Brief History | 1653 date in hall and 1908 extension by Sir Guy Dawber. |
| Brief Description | H-shaped c17 plan, 7 bays and 2 storeys with attic. Knapped flints with red brick dressing and shaped gables. |



WIVETON: ALSO INCLUDED IN THE WIVETON CONSERVATION AREA

LEATHERPOOL LANE

| Address / Building Name | Wiveton Barn |
|--------------------------------|---|
| Street-by-Street Assessment | Leatherpool Lane |
| Status | Locally Listed |
| List Entry Link | N/A |
| Brief History | House: Probably C17th with C19th frontage Barns: Pre-C19th |
| Brief Description | House: Flint with brick building of two storeys with attic under gambrel, pantile roof with dormers. Some of the casement windows have been replaced with uPVC windows. Beyond is a range with lower eaves height. It has a roughcast render exterior with a rendered brick dentil cornice and red brick chimney. Barns: Massive triple height barn of coursed flint with red brick dressings and clay pantile roof. |



THE STREET

| Address / Building Name | Glaven Cottage, The Street |
|--------------------------------|---|
| Street-by-Street Assessment | The Street |
| Status | Locally Listed |
| List Entry Link | N/A |
| Brief History | Mid C19th |
| Brief Description | Two storey cottage of flint with red brick dressings. The windows are leaded casements under brick arches. The clay pantile roof has a central red brick chimney with dentil ornamentation. A predominantly brick single storey extension to the north has a timber weatherboarded gable. |

|--|

| Address / Building Name | Welcome Cottage |
|--------------------------------|--|
| Street-by-Street Assessment | The Street |
| Status | Locally Listed |
| List Entry Link | N/A |
| Brief History | Probably C18 |
| Brief Description | Large cottage of coursed flint with brick dressings and leaded casement windows. Dormers in the pantile roof and two red brick chimneys. It occupies a commanding position on a rise at the point where the road |

| Address / Building Name | The Parish Room |
|--------------------------------|---|
| Street-by-Street Assessment | The Street |
| Status | Locally Listed |
| List Entry Link | N/A |
| Brief History | 1910 |
| Brief Description | Single storey flint building with red brick dressings, including dentil cornice. Pantile roof with a red brick chimney with a very tall chimney pot. The Room was built in 1910 for the coronation of King George V, which is commemorated with an inscribed stone. The building has been extended at the rear with a flat roofed, brick addition, probably second half of the twentieth century. |
| 5 | |



| Address / Building Name | Sycamore Cottage, The Street |
|--------------------------------|---|
| Street-by-Street Assessment | The Street |
| Status | Locally Listed |
| List Entry Link | N/A |
| Brief History | Late C18/Early C19 |
| Brief Description | Two storey house to simple classical design. Flint with brick dressings, Dutch pantile roof and two red brick chimneys. Blakeney Housing Association plaque over the door. |

| Address / Building Name | Glaven Lodge, The Street |
|--------------------------------|---|
| Street-by-Street Assessment | The Street |
| Status | Locally Listed |
| List Entry Link | N/A |
| Brief History | Late C19th |
| Brief Description | Detached, three bay, two storey house with attic. White painted brick with dentil cornice and classical portico with octagonal columns. Windows are sashes, except the dormers, which are casement and the window in the modern side extension. Modern pantile roof with clay ridge and two original red brick chimneys with dentil ornamentation. Flint outbuilding to the rear. |
| | |



| Address / Building Name | Church Cottage |
|--------------------------------|--|
| Street-by-Street Assessment | The Street |
| Status | Locally Listed |
| List Entry Link | N/A |
| Brief History | Pre-C19th |
| Brief Description | Two storey cottage with modern addition. The flint walls, which have brick dressings. appear to be coursed at the upper level only and are punctuated by iron ties. The clay pantile roof has two red brick chimneys and a |

at the point where the road forks. The flint wall defining the boundary of the property is also important to the cottage's setting and the streetscape.





two red brick chimneys and a modern metal flue. The modern red brick porch has a utilitarian mid-twentieth century light fitting.



WIVETON: ALSO INCLUDED IN THE WIVETON CONSERVATION AREA

THE STREET (CONT.)

| Address / Building Name | Church Farm House |
|--------------------------------|---|
| Street-by-Street Assessment | The Street |
| Status | Locally Listed |
| List Entry Link | N/A |
| Brief History | Pre-C19th |
| Brief Description | Two storey farmhouse of flint with red brick dressings and casement windows. The clay pantile roof has a large red brick chimney. |

| Address / Building Name | Church Farm Barn |
|---|---|
| Street-by-Street Assessment | The Street |
| Status | Locally Listed |
| List Entry Link | N/A |
| Brief History | Pre-C19th |
| Brief Description | Double height barn arranged perpendicular to road. The walls are flint with red brick apart from a corrugated, coated sheet metal extension. The clay pantile roof takes tha form of a catslide roof over the red brick lean-to part of the barn. The roof over the left hand outbuilding is sheet metal also. There is a timber cartshed at the rear which forms part of the group. A simple but very historic lean-to sits along the road. |
| A CONTRACT OF | |

| Address / Building Name | K6 Telephone box |
|--------------------------------|---|
| Street-by-Street Assessment | The Street |
| Status | Locally Listed |
| List Entry Link | N/A |
| Brief History | Early C20th |
| Brief Description | Red painted telephone box of K6 designed by George Gilbert Scott. |







HALL LANE

| Address / Building Name | Hall Lane House |
|--------------------------------|--|
| Street-by-Street Assessment | Hall Lane |
| Status | Locally Listed |
| List Entry Link | N/A |
| Brief History | Probably C18 with C20 alterations |
| Brief Description | L-shaped flint and brick house with brick dentil cornice. There is a great variety of patterns and materials used in the walls, suggesting considerably redevelopment over time. The north range is a later addition. The porch and possibly the dormer look to have been built in the early twentieth century. There is also considerable variety to the windows, which are general casement. The north extension has timber windows with plain glass whereas those in the historic range are leaded. |
| | 6 |
| | |

| Address / Building Name | 8 and 9 Hall Lane |
|--------------------------------|---|
| Street-by-Street Assessment | Hall Lane |
| Status | Locally Listed |
| List Entry Link | N/A |
| Brief History | 1914 |
| Brief Description | Pair of single storey cottages with attics under steeply pitched roof surmounted by three red brick chimneys. The Walls are predominantly flint with red brick dressings except for the gabled ends, which are rendered. Front windows under semi-circular arches infilled with render. Steeply pitched roofs to porches with semi- circular arched front doors. Date stone 1914. Designed by Norwich based architect Stanley J. Wearing. |





229

Contents Appendices Back

CHAPEL LANE

| Address / Building Name | Church Barn, Chapel Lane |
|--------------------------------|---|
| Street-by-Street Assessment | Chapel Lane |
| Status | Locally Listed |
| List Entry Link | N/A |
| Brief History | Pre-C19th |
| Brief Description | Large historic threshing barn converted to domestic dwelling. Not included as listed: attached twentieth century outbuilding range converted to a separate dwelling: The Boatshare. |
| | |
| | |

| Address / Building Name | Primrose Farm, Chapel Lane |
|--------------------------------|---|
| Street-by-Street Assessment | Chapel Lane |
| Status | Locally Listed |
| List Entry Link | N/A |
| Brief History | C18 with mid C19 addition |
| Brief Description | Four bay range with fifth bay added, probably in the early nineteenth century. It has higher eaves. The large red brick chimney stack is in the centre of the four bay range. The walls are of flint with red brick dressings, including a cornice, flat brick arches at first floor level and segmental arches at first floor level. The painted timber windows appear to be modern replacements. The roof is clay pantiles. Associated with the farmhouse is a one and a half storey barn that runs parallel to the road, now converted. It Is flint and brick with brick cornice. The street elevation has eight pattresses. The pantile roof incorporates roof lights. A later extension is also of red brick and flint. |
| | |
| 1 1 | 10 1000 |



| Address / Building Name | Double House |
|--------------------------------|--|
| Street-by-Street Assessment | Chapel Lane |
| Status | Locally Listed |
| List Entry Link | N/A |
| Brief History | C18th and early C19th, incorporating earlier fabric |
| Brief Description | Triple range perpendicular to the road: two ranges of two storeys under roofs of different heights and one single storey range. Three red brick chimneys at each end of the two main ranges and between them; a fourth chimney adorns the single storey range. Clay pantile roofs with solar panels on the single storey range. The south elevation is mostly red brick with some brown brick to the lower storey of the west range. Flat brick arches except one round arch above front elevation windows. Sash windows in the front elevation and east rear range, mostly eight over eight but in different styles West rear range has casement windows. Rear wall predominantly flint and rebuilt in brick. Iron pattresses. |
| | |



WIVETON: ALSO INCLUDED IN THE WIVETON CONSERVATION AREA

CHAPEL LANE (CONT.)

| Address / Building Name | White House |
|--------------------------------|---|
| Street-by-Street Assessment | Chapel Lane |
| Status | Locally Listed |
| List Entry Link | N/A |
| Brief History | Probably C18th |
| Brief Description | Two bay, two storey flint and brick house with rear extension. Four historic sash windows (wo over two) to front, casement windows to rear. Three iron wall pattresses. The pantile roof has one pink brick central chimney stack. |

| Address / Building Name | Myrtle Cottage |
|--------------------------------|--|
| Street-by-Street Assessment | Chapel Lane |
| Status | Locally Listed |
| List Entry Link | N/A |
| Brief History | Late C19 |
| Brief Description | Two storey flint and brick cottage with different flints at first floor level suggesting a vertical extension. bay window The large bay shop window looks to be a replacement. There is one fixed historic window at the front of the house Single storey white rendered addition to north. The cottage has a brick dentil |

| Rose Cottage |
|--|
| Chapel Lane |
| Locally Listed |
| N/A |
| Early C19th |
| Two storey cottage of flint with red brick dressings and a clay pantile roof with a red brick chimney. Some of the casement windows may be early nineteenth century. The walls are supported with two iron pattresses. The cottage is enclosed by a historic garden wall. |
| |





BLAKENEY ROAD

| Address / Building Name | Wiveton Bell |
|--------------------------------|--|
| Street-by-Street Assessment | Blakeney Road |
| Status | Locally Listed |
| List Entry Link | N/A |
| Brief History | C17th/18th |
| Brief Description | Village pub. Two storey, three bay building with defined quoins despite its rendering. The painted timber windows and timber porch are modern. To the west is a one and a half storey range with attic dormers. To the east is single storey flint and brick range that has been connected to the main building via a sympathetic new rendered infill structure. All the roofs are clay pantile and there is one chimney to the main building. |

| Address / Building Name | Green Farm |
|--------------------------------|---|
| Street-by-Street Assessment | Blakeney Road |
| Status | Locally Listed |
| List Entry Link | N/A |
| Brief History | C17th/Early C18th |
| Brief Description | Eighteenth century farmhouse in poor condition, though seemingly containing original fabric. Two storey house with steeply pitched roof covered with Dutch pantiles and two small chimneys. Attached is a one and a half storey range with attic dormers, a red clay pantile roof and one chimney. Also a mid twentieth century flat roofed extension. Windows are casements. There are no windows in the street gable elevation, which is marked by a later red brick chimney stack insertion as well as other red brick detailing evidencing change. The farmhouse forms the east side of a yard around which are arranged a barn and other outbuildings (see below) |





| Address / Building Name | Green Farm outbuildings |
|--------------------------------|---|
| Street-by-Street Assessment | Blakeney Road |
| Status | Locally Listed |
| List Entry Link | N/A |
| Brief History | Mid C19th |
| Brief Description | Series of outbuildings attached to Green Farm. To the south- east is a red brick outbuilding with flint gable wall, dentil cornice and half moon windows. Separated by an access track is a red brick double height barn with red clay pantile roof and metal sheeting covering the opening. Parallel to the road are two roofless flint and brick outbuildings. |
| | |
| | |
| | |
| | |

MO

VILLAGE GREEN AND BRIDGEFOOT LANE

| Address / Building Name | Church of St Mary |
|--------------------------------|--|
| Street-by-Street Assessment | Village Green and Bridgefoot Lane |
| Status | Listed Building Grade I |
| List Entry Link | https://www.historicengland. org.uk/listing/the-list/list- entry/1373501 |
| Brief History | C14th west tower 1437 nave, north, south aisles C15th north and south porches |
| Brief Description | Medieval parish church with later alterations. Flint with stone dressings. Tower, nave, two aisles, chancel, and both north and south porches. |



| Address / Building Name | Stonebridge House |
|--------------------------------|---|
| Street-by-Street Assessment | Village Green and Bridgefoot Lane |
| Status | Locally Listed |
| List Entry Link | N/A |
| Brief History | 1930 |
| Brief Description | Substantial Elizabethan revival style house of flint with brick dressings including 'HS 1930' in brick in the gable. Two projecting bays to main façade. Clay pantile roof with one red brick chimney. West roof is hipped. The house has a two storey extension to the |

| Address / Building Name | Row of Memorial Stones N of Church Tower |
|--------------------------------|---|
| Street-by-Street Assessment | Village Green and Bridgefoot Lane |
| Status | Listed Building Grade II |
| List Entry Link | <u>https://www.historicengland.</u> org.uk/listing/the-list/list- entry/1170670 |
| Brief History | 1725 1736 1724 1731 |
| Brief Description | Row of four carved, eighteenth century headstones in limestone. |



| Address / Building Name | Old Rectory |
|--------------------------------|---|
| Street-by-Street Assessment | Village Green and Bridgefoot Lane |
| Status | Locally Listed |
| List Entry Link | N/A |
| Brief History | Late C19th/early C20th |
| Brief Description | Two storey, neo-classical, red brick house with symmetrical elevations and a hipped slate roof. Two red brick chimneys. Set in substantial landscaped grounds. |

| Address / Building Name | Wiveton Bridge |
|--------------------------------|---|
| Street-by-Street Assessment | Village Green and Bridgefoot Lane |
| Status | Scheduled Ancient Monument |
| List Entry Link | <u>https://www.historicengland.</u> org.uk/listing/the-list/list- entry/1003157 |
| Brief History | c.1500 |
| Brief Description | Single span, pointed arch stone bridge with (possibly eighteenth century) red brick flanking walls and piers with stone capping. Area of SW corner may be side of C15th Chapel. |
| | |



east. Two storey cross wing with single storey lean-to extension to the rear. Modern conservatory to the west.





Appendix D

Historic Buildings that are not Prominent from Public Roads and Footpaths



2 Summary

3 Histo

4 Charac Assess 5 Herit

6 Vulnerabilities Opportunities 7 Management Plan



Appendices

Contents

1 п)

234

D Historic Buildings that are not Prominent from Public Roads and Paths

NOTE: THESE ARE ALL SHOWN ON 1886 OS MAP

| ADDRESS/ BUILDING NAME | PARISH | BRIEF DESCRIPTION | VISIBILITY FROM ROAD | ONLINE IMAGE |
|--|-------------------|--|--|--------------|
| Barns/outbuildings north of Wiveton Hall | Wiveton | Series of long-range farm building of flint with red brick dressings and red clay pantile gabled roofs. Decorative details and tall cobble flint walls enclosing adjacent garden. | Not visible – but possibly visible from footpath | |
| Old Rectory Farm, Holt Road, Cley NR25 7BA | Cley-next-the-Sea | Large house and converted barns set back from the road along a drive. Large barn is of red brick laid in Flemish bond with red clay pantile roof. | Not visible | |
| Hawksmere (near Hempstead Mill) | Hempstead | Originally a pair of cottages that overlooked the mill pool at Hempstead Mill, now one dwelling. Cobble flint with red clay pantile hipped roof. | Not visible | |



2 Summary Special Int



4 Character Assessment 5 Heritage Assets 6 Vulnerabilitie Opportunitie

7 Managemer Plan



235



| ADDRESS/ BUILDING NAME | PARISH | BRIEF DESCRIPTION | VISIBILITY FROM ROAD | ONLINE IMAGE |
|--|----------|--|-------------------------|--------------|
| Holt Lodge | Holt | Lodge and outbuildings belonging to Red House Farm, a 17th century farm. Constructed c.1810, three bay house with single storey wings. House of three storeys with in Gothik style with crenelated parapet roof. | Glimpsed view | |
| Heath House, Hunworth Road, Holt, NR25 6SR | Holt | Rendered two storey house with red clay pantile roof. | Glimpsed view | |
| Hill House, Holt Road, Thornage, NR25 7QA | Thornage | House constructed of flint with red brick dressings. | Glimpsed views | |
| Thornage Mill Farmhouse | Thornage | Red brick large house with red brick outbuildings associated with the Grade II* listed Thornage Watermill. | Glimpsed views | |



| ADDRESS/ BUILDING NAME | PARISH | BRIEF DESCRIPTION | VISIBILITY FROM ROAD | ONLINE IMAGE |
|----------------------------------|-----------|-------------------------|-------------------------|--------------|
| Potter's Farmhouse, Edgefield | Edgefield | Farmhouse of red brick. | Glimpsed | |



Appendix E

Contents Appendices Back

Full Size Plans

Introduction

2 Summary of Special Interest

: 3 Historic Development 4 Char Asse

5 Herit Asse

tilly 44

6 Vuli

and 7

anagement lan



at internet and

238

1040